


Las Vegas Field Office - Recreation & Public Purposes (R&PP) Reservations





Key Facts

Disclaimer: This document is provided for general informational purposes only. While every effort has been made to ensure the information is accurate and up-to-date, we cannot guarantee its completeness or precision. Use of this information is at your own discretion, and we accept no liability for any errors or consequences that may result. For specific inquiries or professional advice, please consult a qualified expert.

Important Note: The Bureau of Land Management (BLM) conveys land using **Legal Land Descriptions** from the Public Land Survey System (PLSS), not the Assessor's Parcel Number (APN). The APN serves only as a reference tool. Once the land is conveyed, all parcels are subject to valid existing rights.

To search for an APN, visit Clark County's Geographic Information System Management Office (GISMO) website: GIS Management Office (GISMO).

Glossary: For definitions and abbreviations used in this document, please refer to the <u>Glossary</u> section.

Thank you for reviewing this information—we hope you find it helpful!



R&PP Reservation Summary

City of Henderson

Reservations: 8

Total Acreage: 111.25 acres

City of North Las Vegas

Reservations: 1

Total Acreage: 596.87 acres

City of Las Vegas

Reservations: 4

Total Acreage: 84.43 acres

Clark County

Reservations: 41

Total Acreage: 797.77 acres

State of Nevada

Reservations: 2

Total Acreage: 342.35 acres

Total Reservations: 56

Total Acreage: 1,932.67 acres

R&PP Reservation (Shown in Yellow)

City of Henderson

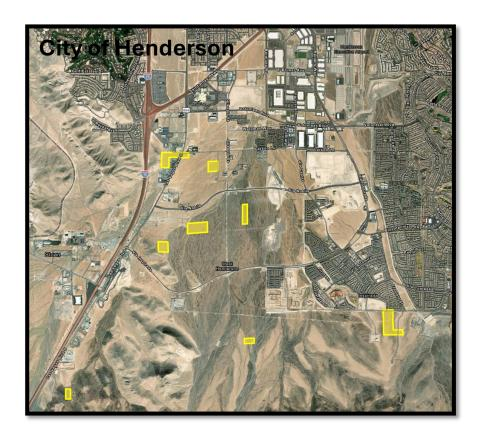
Reservations: 8

Total Acreage: 111.25 acres

City of Las Vegas

Reservations: 4

Total Acreage: 84.43 acres





R&PP Reservation (Shown in Yellow)

City of North Las Vegas

Reservations: 1

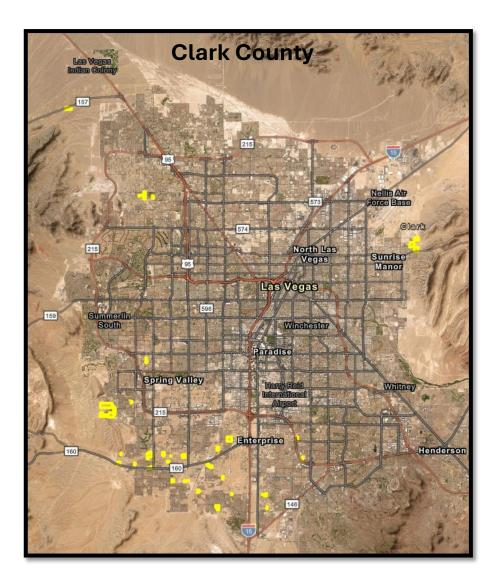
Total Acreage: 596.87 acres

Clark County

Reservations: 41

Total Acreage: 797.77 acres





R&PP Reservation (Shown in Yellow)

State of Nevada

Reservations: 2

Total Acreage: 342.35 acres



Land set aside for the purpose of: Parks & Recreation

Acreage Reserved: 10 acres

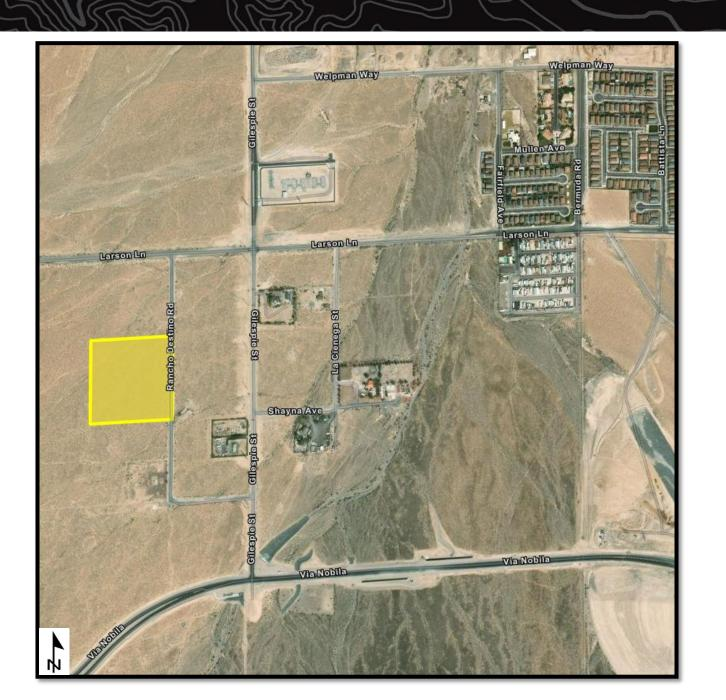
Date Reserved: 9/01/2021

Legal Land Description:

Mount Diablo Meridian, Nevada T. 23 S., R. 61 E., sec. 16, SW1/4NE1/4NW1/4.

(Reference Only)

Portion of APN: 191-16-101-005



Land set aside for the purpose of: Parks & Recreation

Acreage Reserved: 10 acres

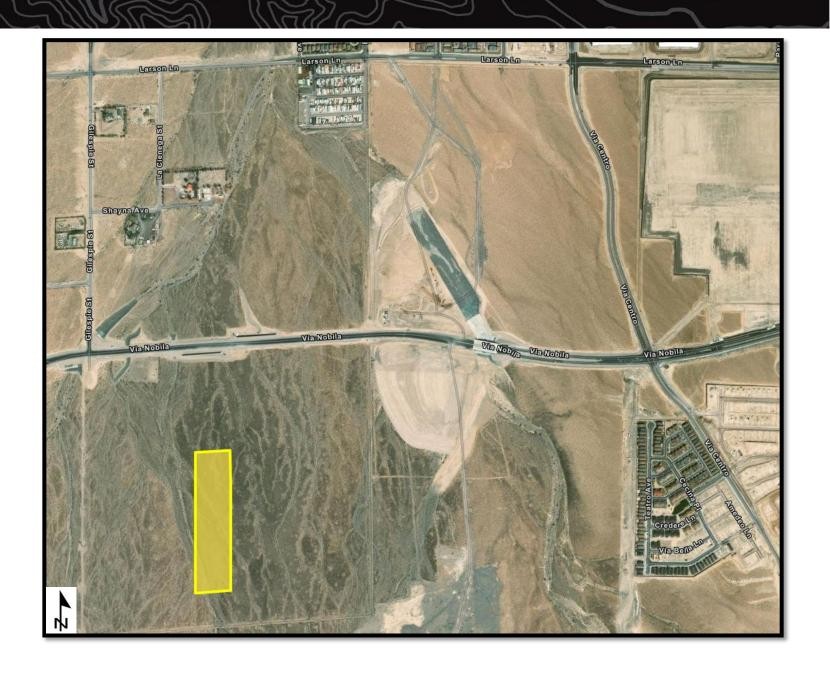
Date Reserved: 9/01/2021

Legal Land Description:

Mount Diablo Meridian, Nevada
T. 23 S., R. 61 E.,
sec. 16, E1/2NE1/4SW1/4SE1/4,
NE1/4SE1/4NW1/4SE1/4, and
SE1/4SE1/4NW1/4SE1/4.

(Reference Only)

Portion of APN: 191-16-401-001



Land set aside for the purpose of: Parks & Recreation

Acreage Reserved: 20 acres

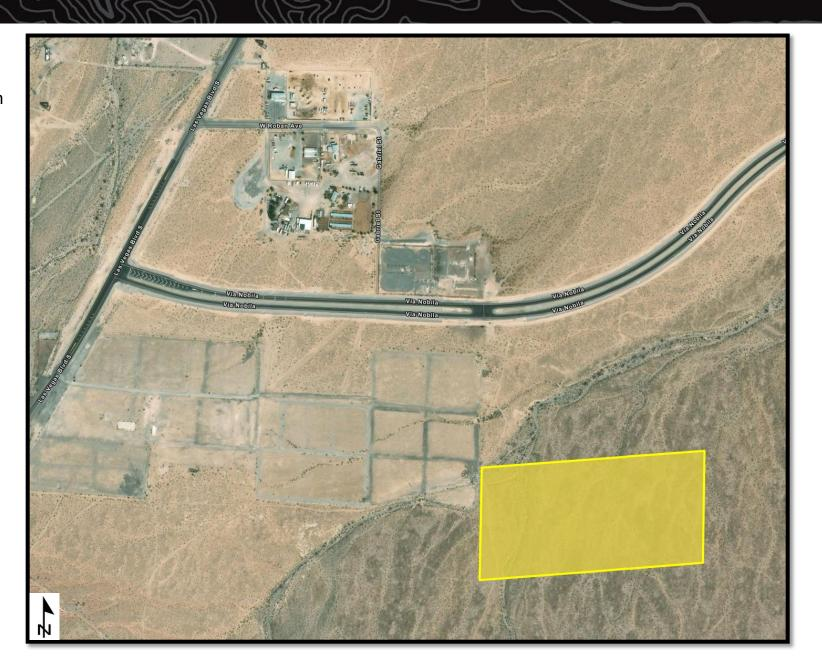
Date Reserved: 9/01/2021

Legal Land Description:

Mount Diablo Meridian, Nevada T. 23 S., R. 61 E., sec. 16, S1/2SW1/4SW1/4.

(Reference Only)

Portion of APN: 191-16-401-001



Land set aside for the purpose of: Parks & Recreation

Acreage Reserved: 21.25 acres

Date Reserved: 9/01/2021

Legal Land Description:

Mount Diablo Meridian, Nevada

T. 23 S., R. 61 E.,

sec. 17, N1/2NE1/4NE1/4NE1/4,

N1/2NW1/4NE1/4NE1/4, E1/2NE1/4NW1/4NE1/4,

E1/2NW1/4NE1/4NW1/4NE1/4,

E1/2SW1/4NE1/4NW1/4NE1/4,

NE1/4SE1/4NW1/4NE1/4, and

E1/2NW1/4SE1/4NW1/4NE1/4.

(Reference Only)

APN: 191-17-501-009

Portion of APN: 191-17-501-011

Portion of APN: 191-17-599-003



Land set aside for the purpose of: Parks & Recreation

Acreage Reserved: 10 acres

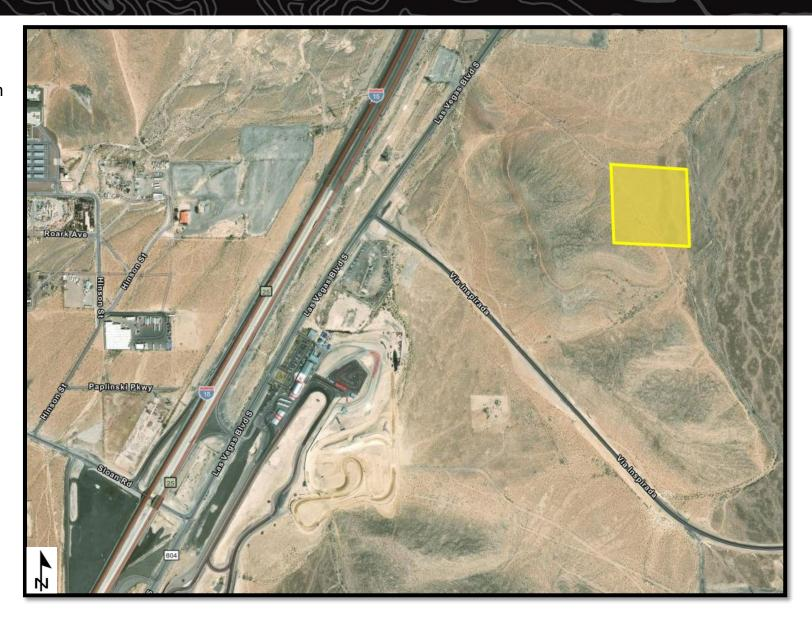
Date Reserved: 9/01/2021

Legal Land Description:

Mount Diablo Meridian, Nevada T. 23 S., R. 61 E., sec. 20, SE1/4NW1/4NE1/4.

(Reference Only)

Portion of APN: 191-20-501-009



Land set aside for the purpose of: Parks & Recreation

Acreage Reserved: 30 acres

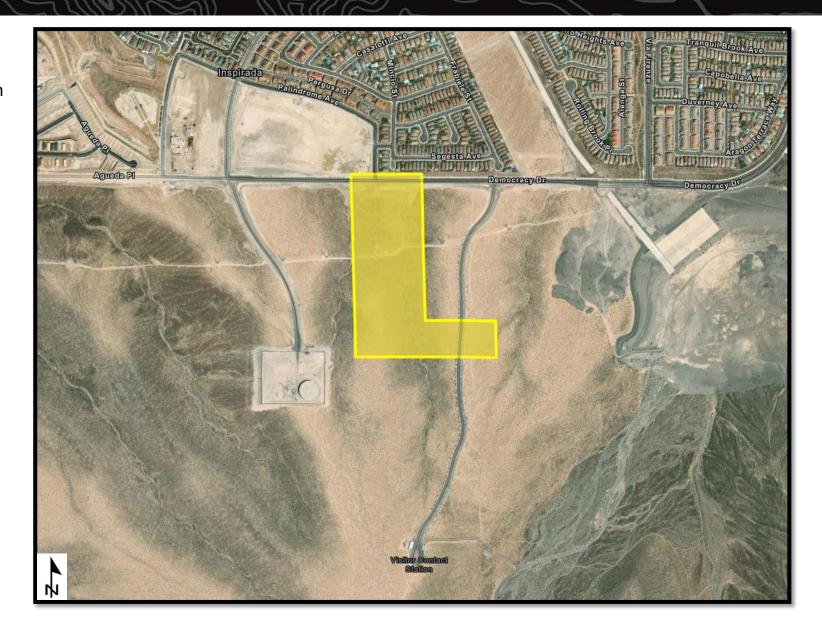
Date Reserved: 9/01/2021

Legal Land Description:

Mount Diablo Meridian, Nevada
T. 23 S., R. 61 E.,
sec. 26, N1/2NW1/4SW1/4NE1/4,
SW1/4NW1/4NE1/4, NW1/4NW1/4NE1/4, and
N1/2NE1/4SW1/4NE1/4.

(Reference Only)

Portion of APN: 191-26-000-003



Land set aside for the purpose of: Parks & Recreation

Acreage Reserved: 5 acres

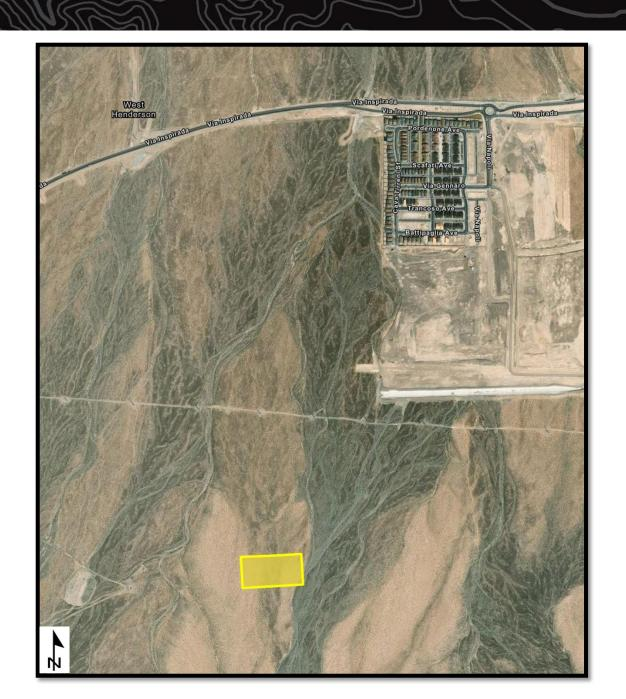
Date Reserved: 9/01/2021

Legal Land Description:

Mount Diablo Meridian, Nevada
T. 23 S., R. 61 E.,
sec. 28, NE1/4SE1/4SW1/4NE1/4, and
NW1/4SW1/4SE1/4NE1/4.

(Reference Only)

Portion of APN: 191-28-000-003



Land set aside for the purpose of: Parks & Recreation

Acreage Reserved: 5 acres

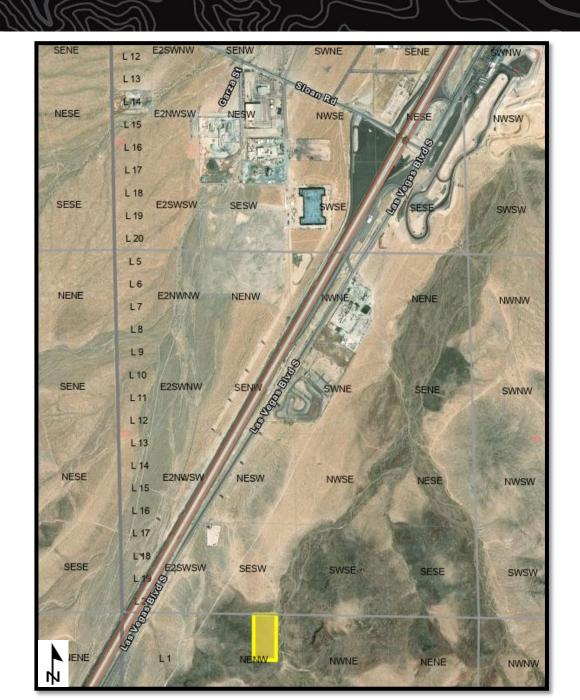
Date Reserved: 9/01/2021

Legal Land Description:

Mount Diablo Meridian, Nevada
T. 23 S., R. 61 E.,
sec. 28, NE1/4SE1/4SW1/4NE1/4, and
NW1/4SW1/4SE1/4NE1/4.

(Reference Only)

Portion of APN: 191-31-000-003



Land set aside for the purpose of: Detention Basin

Acreage Reserved: 14.43 acres

Date Reserved: 08/17/2021

Legal Land Description:

Mount Diablo Meridian, Nevada

T. 19 S., R. 59 E.,

sec. 2, E1/2SW1/4SW1/4SW1/4, SE1/4SW1/4SW1/4,

and E1/2NW1/4SW1/4SW1/4.

(Reference Only)

APN: 126-02-402-002

Portion of APN: 126-02-499-008



Land set aside for the purpose of: Roadway

Acreage Reserved: 10 acres

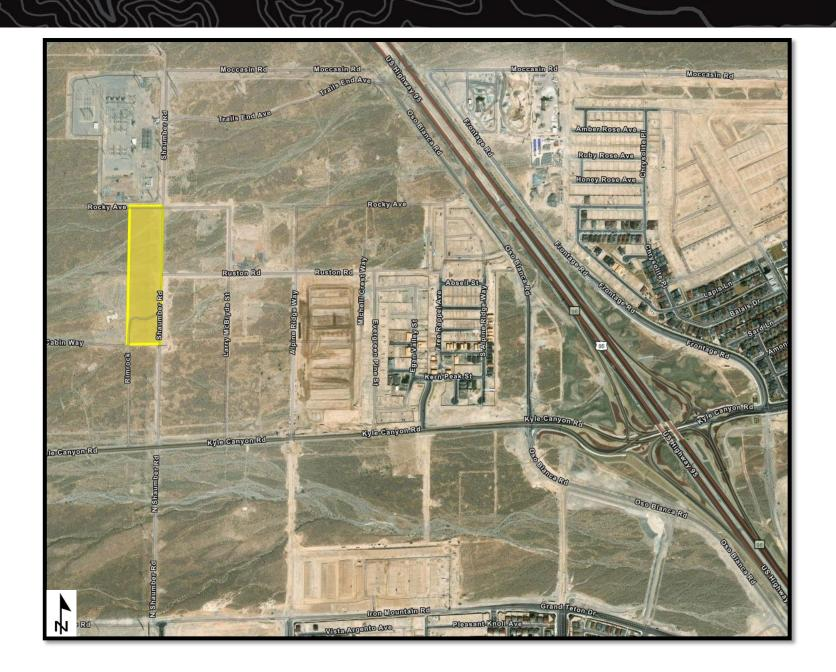
Date Reserved: 08/17/2021

Legal Land Description:

Mount Diablo Meridian, Nevada
T. 19 S., R. 59 E.,
sec. 1, E1/2NE1/4SW1/4NW1/4, and
E1/2SE1/4SW1/4NW1/4.

(Reference Only)

Portion of APN: 126-01-201-018



Land set aside for the purpose of: Nevada Dept. of

Transportation (NDOT)

Acreage Reserved: 40 acres

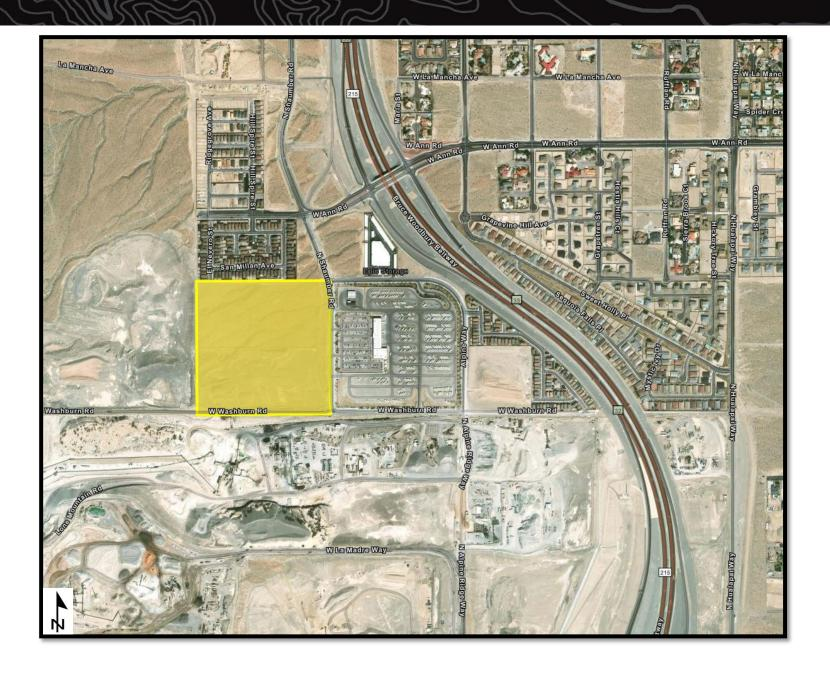
Date Reserved: 03/20/2024

Legal Land Description:

Mount Diablo Meridian, Nevada T. 19 S., R. 59 E., sec. 36, SW1/4NW1/4.

(Reference Only)

APN: 126-36-201-007



Land set aside for the purpose of: Parks &

Recreation

Acreage Reserved: 20 acres

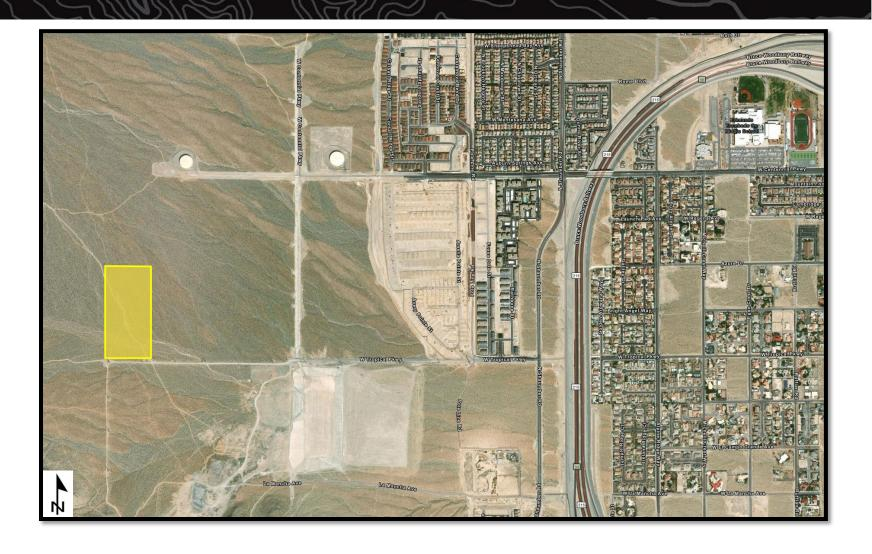
Date Reserved: 12/02/2021

Legal Land Description:

Mount Diablo Meridian, Nevada T. 19 S., R. 59 E., sec. 26, W1/2SW1/4NW1/4.

(Reference Only)

Portion of APN: 126-26-301-001



Land set aside for the purpose of: Recreation and

Public Purpose

Acreage Reserved: 596.87 acres

Date Reserved: 01/10/2025

Legal Land Description:

Mount Diablo Meridian, Nevada

T. 19 S., R. 61 E.,

sec. 13, lots 1-8 and 10-15;

sec. 24, lots 18 and 20.

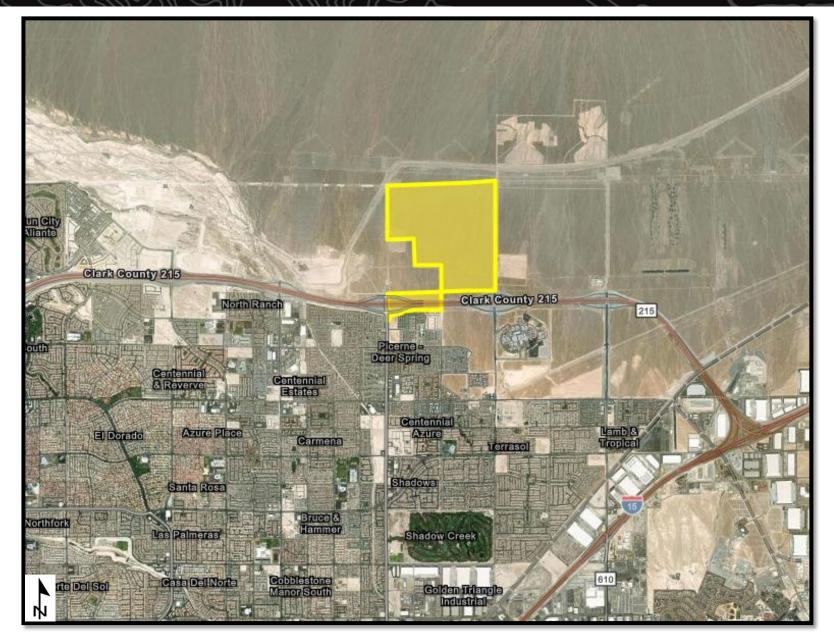
(Reference Only)

APN: 124-13-701-001

APN: 124-13-101-001

APN: 124-24-101-004

APN: 124-24-101-006



Land set aside for the purpose of: Clark County

Fire Department (CCFD)

Acreage Reserved: 16.25 acres

Date Reserved: 03/04/2024

Legal Land Description:

Mount Diablo Meridian, Nevada

T. 19 S., R. 59 E.,

sec. 2, SE1/4SW1/4SW1/4,

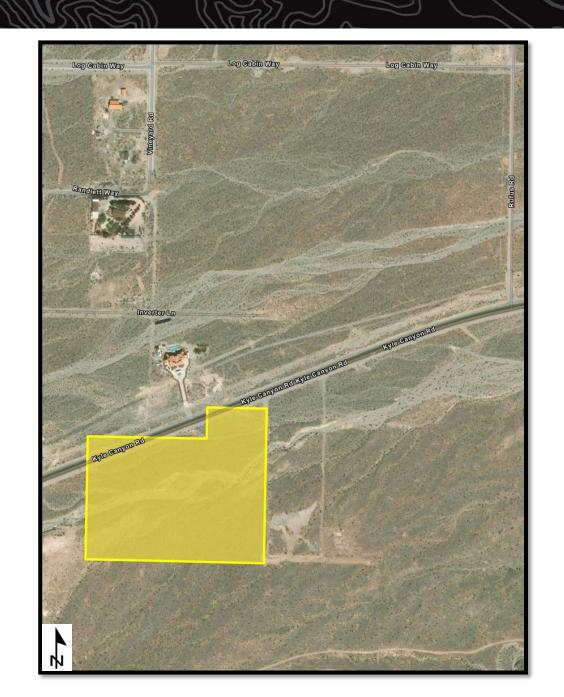
E1/2SW1/4SW1/4SW1/4, and

S1/2SE1/4NE1/4SW1/4SW1/4.

(Reference Only)

APN: 126-02-402-002

Portion of APN: 126-02-499-008



Land set aside for the purpose of: Clark County

School District (CCSD)

Acreage Reserved: 15 acres

Date Reserved: 03/04/2024

Legal Land Description:

Mount Diablo Meridian, Nevada


T. 19 S., R. 59 E.,

sec. 3, NE1/4SE1/4SE1/4, and

E1/2NW1/4SE1/4SE1/4.

(Reference Only)

APN: 126-03-801-012



Land set aside for the purpose of: Las Vegas Metropolitan Police Department (LVMPD)

Acreage Reserved: 23.125 acres

Date Reserved: 03/04/2024

Legal Land Description:

Mount Diablo Meridian, Nevada
T. 19 S., R. 59 E.,
sec. 10,E1/2NE1/4SW1/4NW1/4,
NE1/4NW1/4NE1/4SW1/4NW1/4,
S1/2NW1/4NE1/4SW1/4NW1/4,
SW1/4NE1/4SW1/4NW1/4,
S1/2NE1/4NW1/4SW1/4NW1/4,
SE1/4NW1/4SW1/4NW1/4, and NW1/4SE1/4NW1/4.

(Reference Only)

Portion of APN: 126-10-201-003 Portion of APN: 126-10-299-001 Portion of APN: 126-10-199-003



Land set aside for the purpose of: Clark County

School District (CCSD)

Acreage Reserved: 15 acres

Date Reserved: 03/04/2024

Legal Land Description:

Mount Diablo Meridian, Nevada T. 20 S., R. 60 E.,

sec. 5, SE1/4NE1/4NW1/4, and

E1/2SW1/4NE1/4NW1/4

(Reference Only)

Portion of APN: 138-05-101-006



Land set aside for the purpose of: Clark County

Acreage Reserved: 40 acres

Date Reserved: 03/04/2024

Legal Land Description:

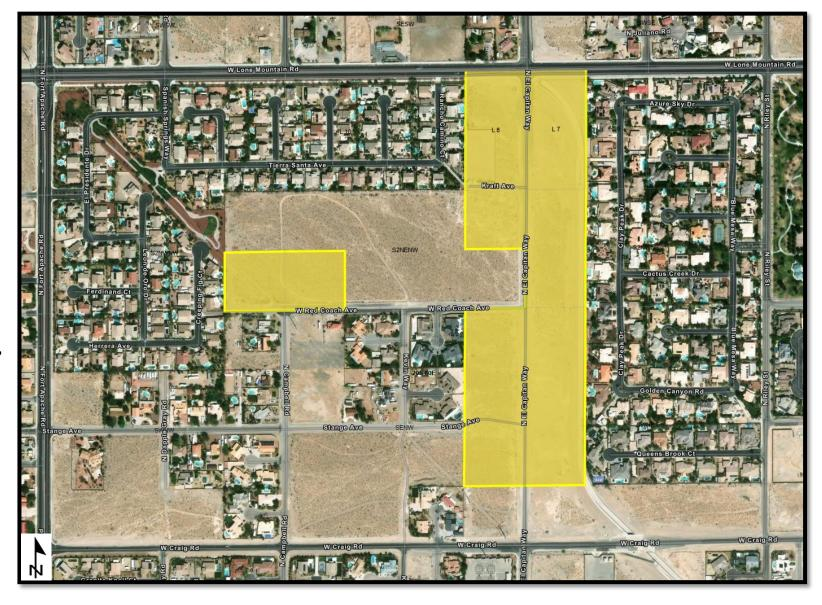
Mount Diablo Meridian, Nevada

T. 20 S., R. 60 E.,

sec. 5, lots 7, 8, E1/2SE1/4NW1/4NW1/4, W1/2 SW1/4NE1/4NW1/4, E1/2NE1/4NE1/4NW1/4, W1/2NW1/4NW1/4NE1/4, W1/2SW1/4NW1/4NE1/4, E1/2NE1/4SE1/4NW1/4, W1/2NW1/4SW1/4NE1/4, NE1/4SE1/4SE1/4NW1/4, and NW1/4SW1/4SW1/4NE1/4

(Reference Only)

Portion of APN: 138-05-101-006



Land set aside for the purpose of: Parks & Recreation

Acreage Reserved: 5 acres

Date Reserved: 03/04/2024

Legal Land Description:

Mount Diablo Meridian, Nevada T. 20 S., R. 60 E., sec. 5, E1/2NE1/4SE1/4NE1/4.

(Reference Only)

APN: 138-05-601-045



Land set aside for the purpose of: Las Vegas Metropolitan Police Department (LVMPD)

Acreage Reserved: 21.90 acres

Date Reserved: 03/04/2024

Legal Land Description:

Mount Diablo Meridian, Nevada T. 20 S., R. 62 E., sec. 14, N1/2NE1/4SE1/4.

(Reference Only)

APN: 140-14-701-004



Land set aside for the purpose of: Las Vegas

Metropolitan Police Department (LVMPD)

Acreage Reserved: 43.80 acres

Date Reserved: 03/04/2024

Legal Land Description:

Mount Diablo Meridian, Nevada T. 20 S., R. 62 E., sec. 14, lot 7.

(Reference Only)

APN: 140-14-801-002



Land set aside for the purpose of: Las Vegas Metropolitan Police Department (LVMPD)

Acreage Reserved: 40 acres

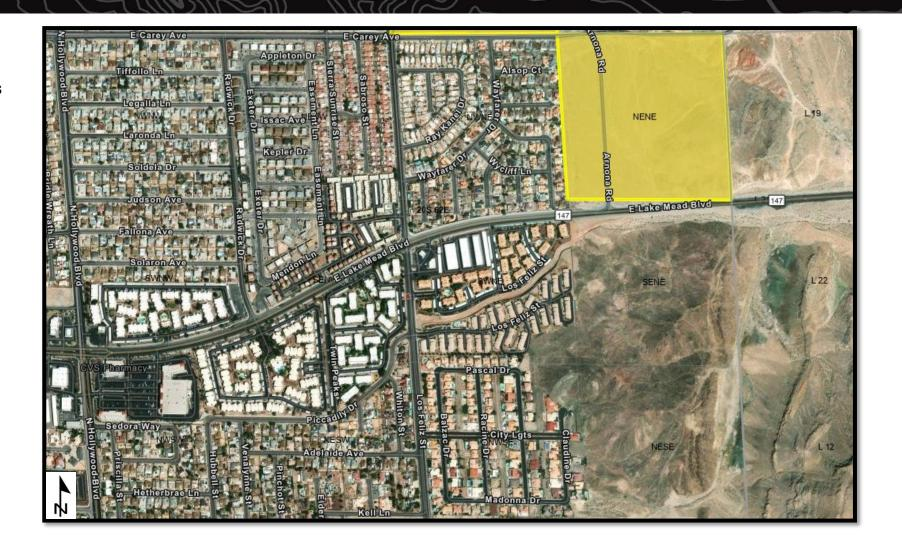
Date Reserved: 03/04/2024

Legal Land Description:

Mount Diablo Meridian, Nevada T. 20 S., R. 62 E., sec. 23, NE1/4NE1/4.

(Reference Only)

APN: 140-23-501-001



Land set aside for the purpose of: Parks &

Recreation

Acreage Reserved: 5 acres

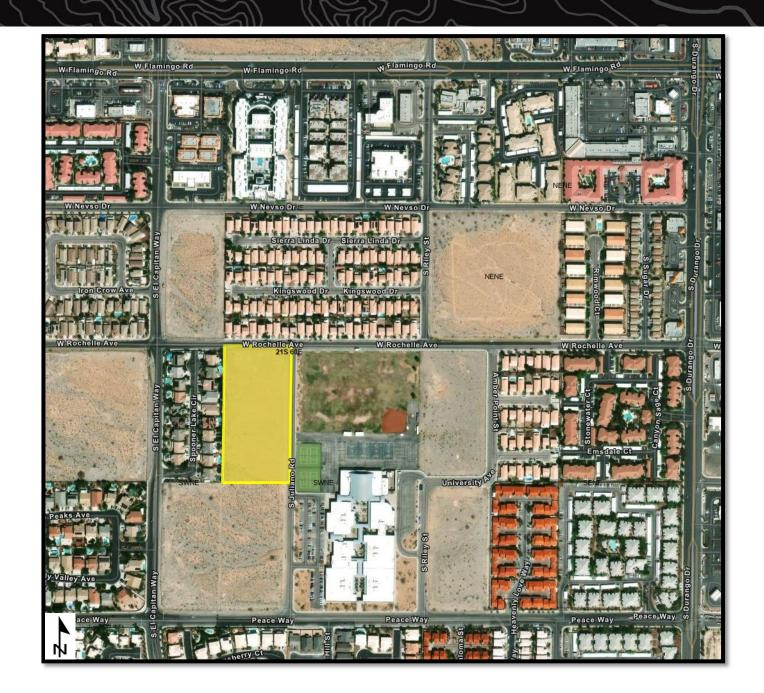
Date Reserved: 03/04/2024

Legal Land Description:

Mount Diablo Meridian, Nevada
T. 21 S., R. 60 E.,
sec. 20, E1/2NW1/4SW1/4NE1/4.

(Reference Only)

APN: 163-20-601-002



Land set aside for the purpose of: Parks &

Recreation

Acreage Reserved: 5 acres

Date Reserved: 03/04/2024

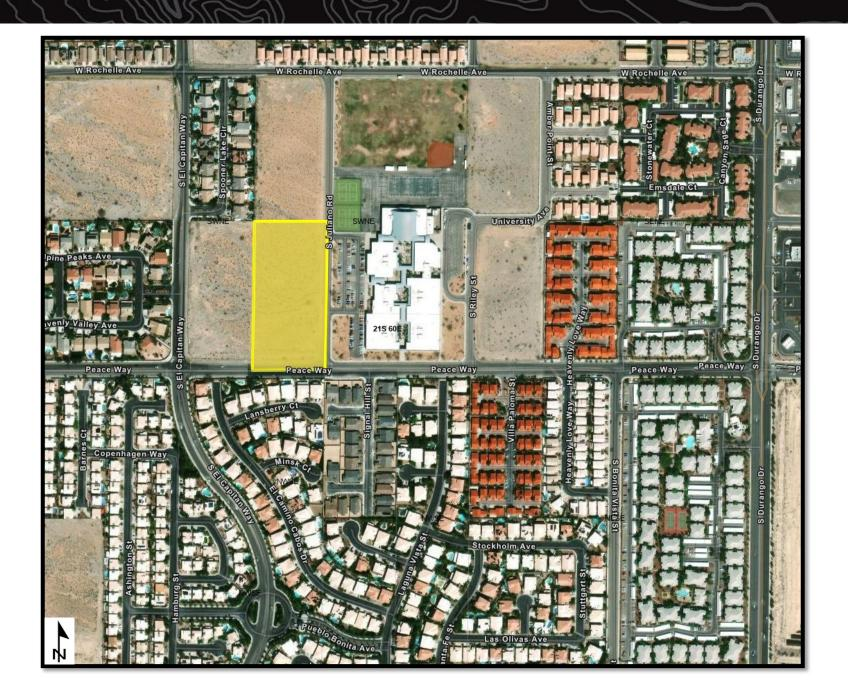
Legal Land Description:

Mount Diablo Meridian, Nevada T. 21 S., R. 60 E.,

sec. 20, E1/2SW1/4SW1/4NE1/4.

(Reference Only)

APN: 163-20-604-003



Land set aside for the purpose of: Las Vegas Metropolitan Police Department (LVMPD)

Acreage Reserved: 5 acres

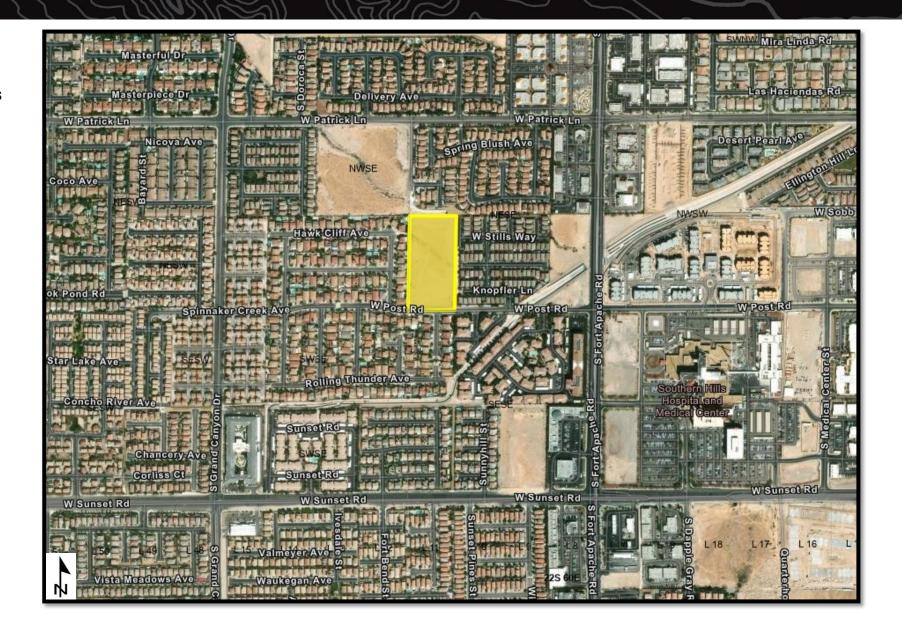
Date Reserved: 03/04/2024

Legal Land Description:

Mount Diablo Meridian, Nevada
T. 21 S., R. 60 E.,
sec. 31, W1/2SW1/4NE1/4SE1/4.

(Reference Only)

APN: 163-31-702-011



Land set aside for the purpose of: Parks &

Recreation

Acreage Reserved: 119.57 acres

Date Reserved: 03/04/2024

Legal Land Description:

Mount Diablo Meridian, Nevada
T. 21 S., R. 59 E.,
sec. 36, lots 14, 15, 34-36, 38, and 40.

(Reference Only)

APN: 164-36-401-001



Land set aside for the purpose of: Parks &

Recreation

Acreage Reserved: 123.37 acres

Date Reserved: 03/04/2024

Legal Land Description:

Mount Diablo Meridian, Nevada T. 22 S., R. 59 E., sec. 1, lot 6-11, 22, 23, and 25.

(Reference Only)

Portion of APN: 175-01-301-001



Land set aside for the purpose of: Parks &

Recreation

Acreage Reserved: 15 acres

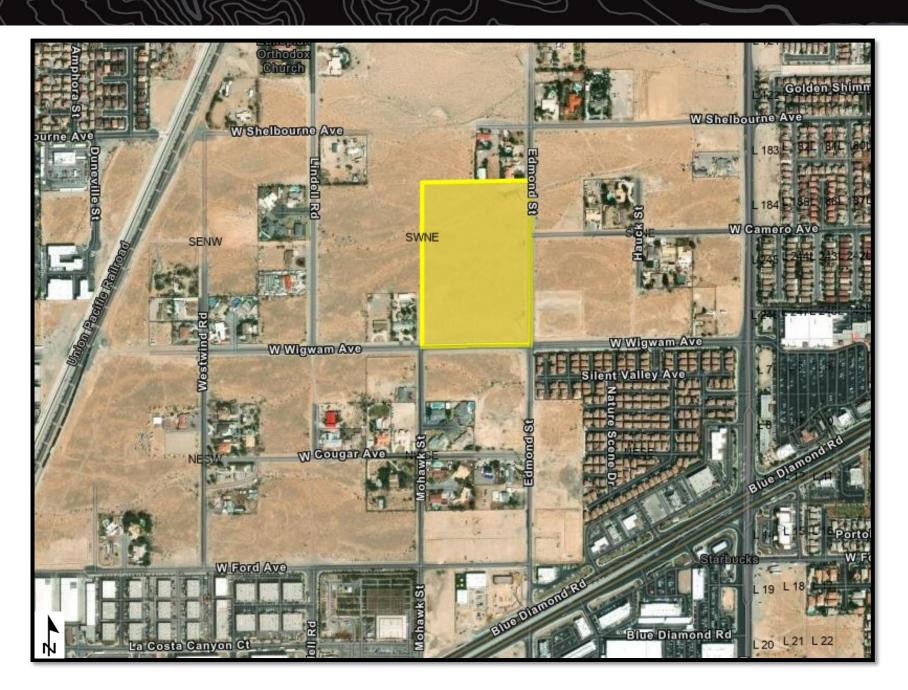
Date Reserved: 03/04/2024

Legal Land Description:

Mount Diablo Meridian, Nevada
T. 22 S., R. 60 E.,
sec. 13, S1/2NE1/4SW1/4NE1/4, and
SE1/4SW1/4NE1/4

(Reference Only)

Portion of APN: 176-13-601-032



Land set aside for the purpose of: Parks &

Recreation

Acreage Reserved: 20 acres

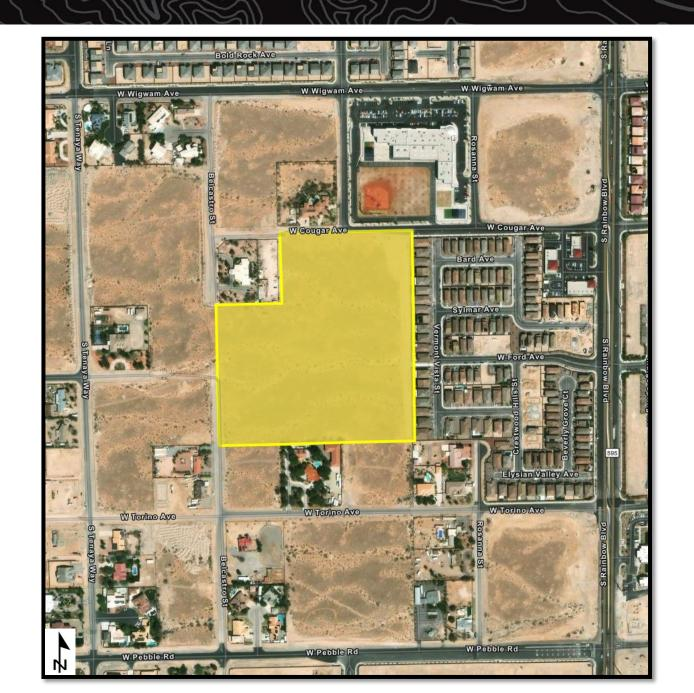
Date Reserved: 03/04/2024

Legal Land Description:

Mount Diablo Meridian, Nevada
T. 22 S., R. 60 E.,
sec. 15, W1/2SW1/4NE1/4SE1/4,
NE1/4SE1/4NW1/4SE1/4,
S1/2SE1/4NW1/4SE1/4, NWNWSESE, and
N1/2NE1/4SW1/4NE1/4

(Reference Only)

APN: 176-15-701-035



Land set aside for the purpose of: Parks &

Recreation

Acreage Reserved: 15 acres

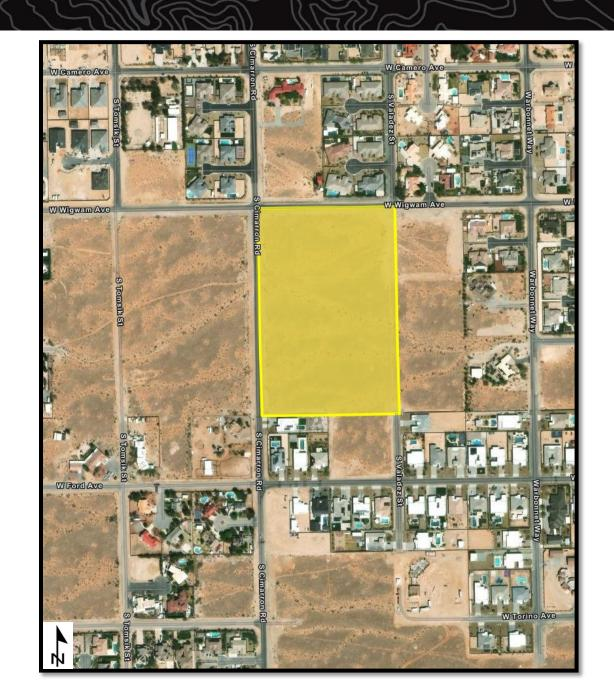
Date Reserved: 03/04/2024

Legal Land Description:

Mount Diablo Meridian, Nevada
T. 22 S., R. 60 E.,
sec. 16, NW1/4NW1/4SE1/4, and
N1/2SW1/4NW1/4SE1/4.

(Reference Only)

Portion of APN: 176-16-701-015



Land set aside for the purpose of: Clark County

Water Reclamation District (CCWRD)

Acreage Reserved: 1.25 acres

Date Reserved: 03/04/2024

Legal Land Description:

Mount Diablo Meridian, Nevada T. 22 S., R. 60 E., sec. 16, S1/2SE1/4SE1/4NE1/4SE1/4.

(Reference Only)

Portion of APN: 176-16-701-024



Land set aside for the purpose of: Parks &

Recreation

Acreage Reserved: 25 acres

Date Reserved: 03/04/2024

Legal Land Description:

Mount Diablo Meridian, Nevada

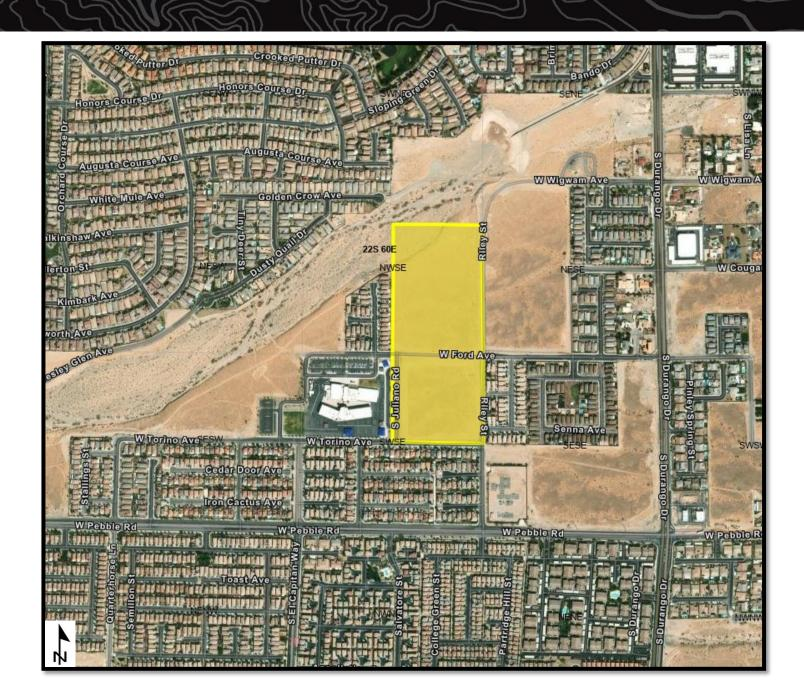
T. 22 S., R. 60 E.,

sec. 17, NE1/4SW1/4SE1/4,

SE1/4NW1/4SE1/4, and S1/2NE1/4NW1/4SE1/4.

(Reference Only)

Portion of APN: 176-17-801-024



Land set aside for the purpose of: Clark County

School District (CCSD)

Acreage Reserved: 20 acres

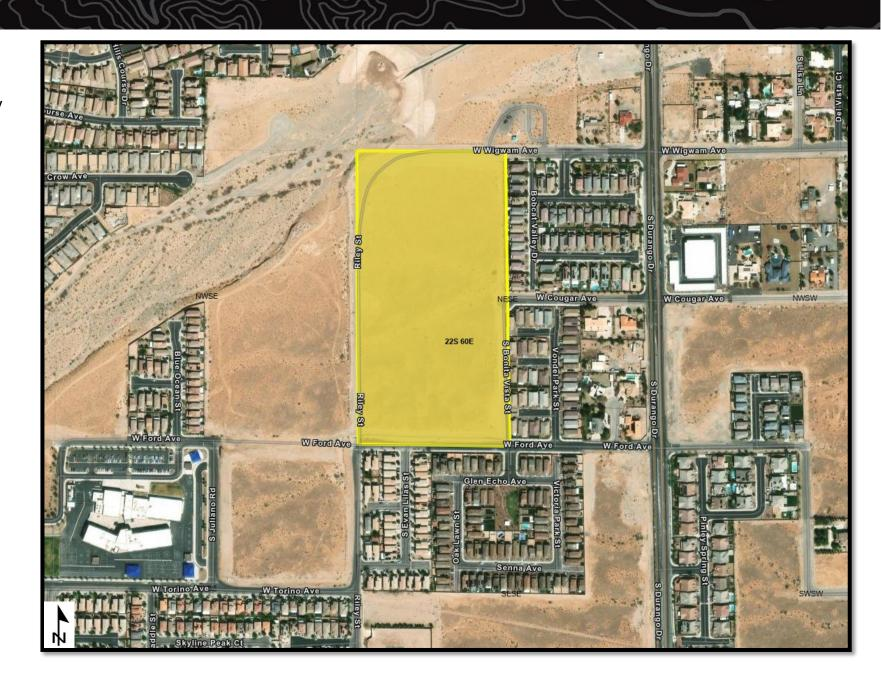
Date Reserved: 03/04/2024

Legal Land Description:

Mount Diablo Meridian, Nevada T. 22 S., R. 60 E., sec. 17, W1/2NE1/4SE1/4.

(Reference Only)

Portion of APN: 176-17-801-024



Land set aside for the purpose of: Clark County

Fire Department (CCFD)

Acreage Reserved: 5 acres

Date Reserved: 03/04/2024

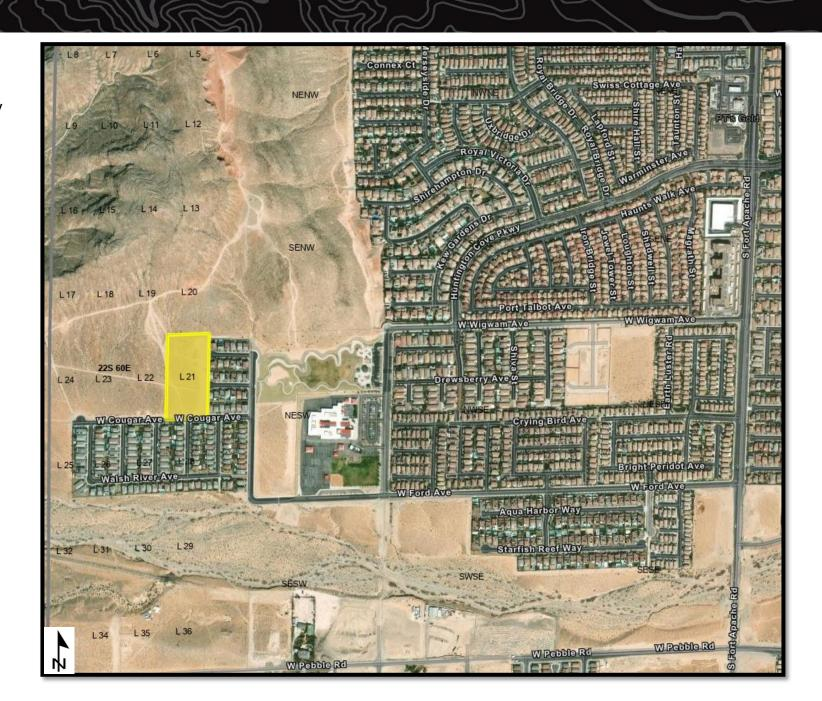
Legal Land Description:

Mount Diablo Meridian, Nevada T. 22 S., R. 60 E.,

sec. 18, lot 21.

(Reference Only)

Portion of APN: 176-18-301-011



Land set aside for the purpose of: Parks &

Recreation

Acreage Reserved: 12.25 acres

Date Reserved: 03/04/2024

Legal Land Description:

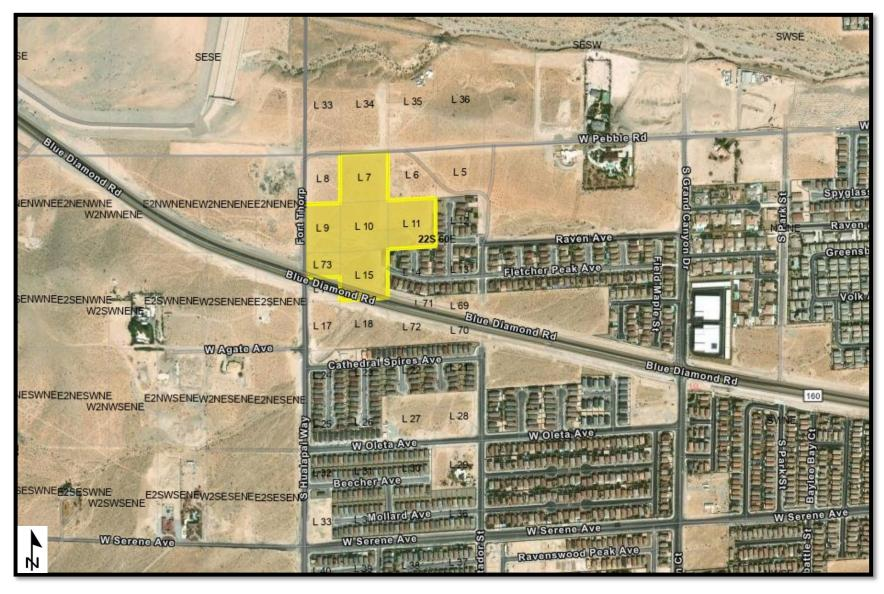
Mount Diablo Meridian, Nevada T. 22 S., R. 60 E.,

sec. 19, lots 7, 9-11, 15, and 73.

(Reference Only)

APN: 176-19-101-002

Portion of APN: 176-19-199-004



Land set aside for the purpose of: Las Vegas Metropolitan Police Department (LVMPD)

Acreage Reserved: 5 acres

Date Reserved: 03/04/2024

Legal Land Description:

Mount Diablo Meridian, Nevada T. 22 S., R. 60 E., sec. 19, E1/2SE1/4NE1/4NE1/4.

(Reference Only)
APN: 176-19-501-031



Land set aside for the purpose of: Las Vegas Metropolitan Police Department (LVMPD)

Acreage Reserved: 5 acres

Date Reserved: 03/04/2024

Legal Land Description:

Mount Diablo Meridian, Nevada
T. 22 S., R. 60 E.,
sec. 21, N1/2NW1/4NE1/4NE1/4.

(Reference Only)

APN: 176-21-501-032



Land set aside for the purpose of: Las Vegas

Metropolitan Police Department (LVMPD)

Acreage Reserved: 7.50 acres

Date Reserved: 03/04/2024

Legal Land Description:

Mount Diablo Meridian, Nevada

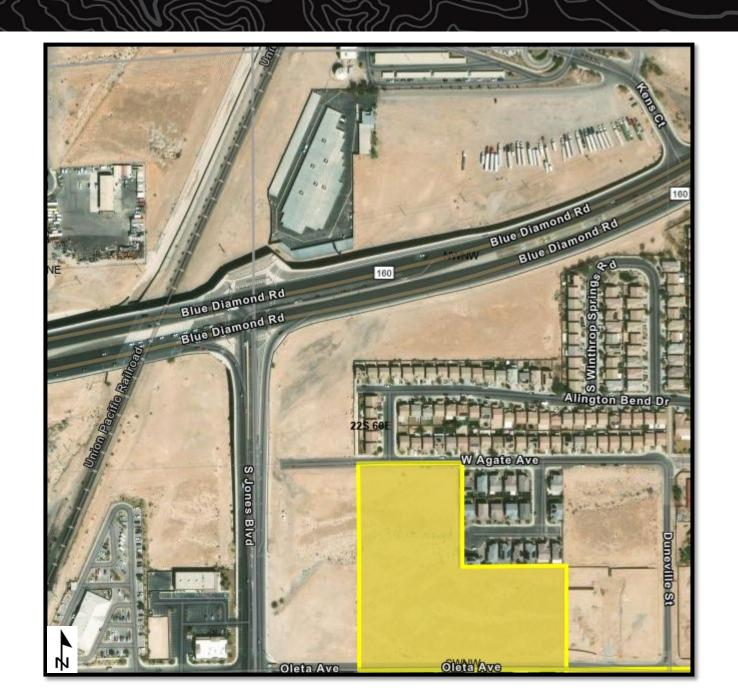
T. 22 S., R. 60 E.,

sec. 24, E1/2NW1/4SW1/4NW1/4, and

SW1/4NE1/4SW1/4NW1/4.

(Reference Only)

Portion of APN: 176-24-201-045



Land set aside for the purpose of: Parks &

Recreation

Acreage Reserved: 7.50 acres

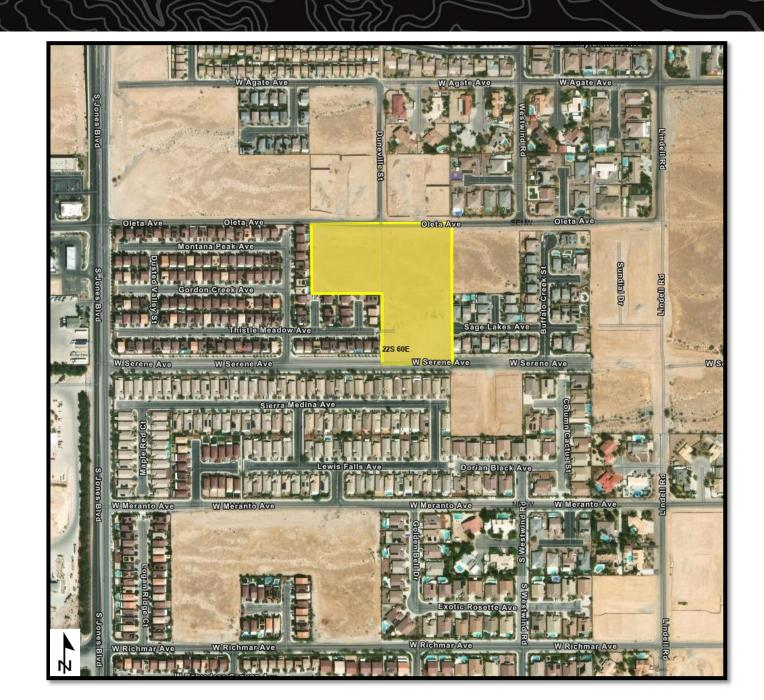
Date Reserved: 03/04/2024

Legal Land Description:

Mount Diablo Meridian, Nevada
T. 22 S., R. 60 E.,
sec. 24, NE1/4SE1/4SW1/4NW1/4,
NW1/4SW1/4SE1/4NW1/4, and
SW1/4SW1/4SE1/4NW1/4.

(Reference Only)

Portion of APN: 176-24-201-046



Land set aside for the purpose of: Clark County

Fire Department (CCFD)

Acreage Reserved: 2.50 acres

Date Reserved: 03/04/2024

Legal Land Description:

Mount Diablo Meridian, Nevada

T. 22 S., R. 60 E.,

sec. 24, NE1/4SW/14SE1/4NW1/4.

(Reference Only)

Portion of APN: 176-24-201-046



Land set aside for the purpose of: Public Works

Acreage Reserved: 5 acres

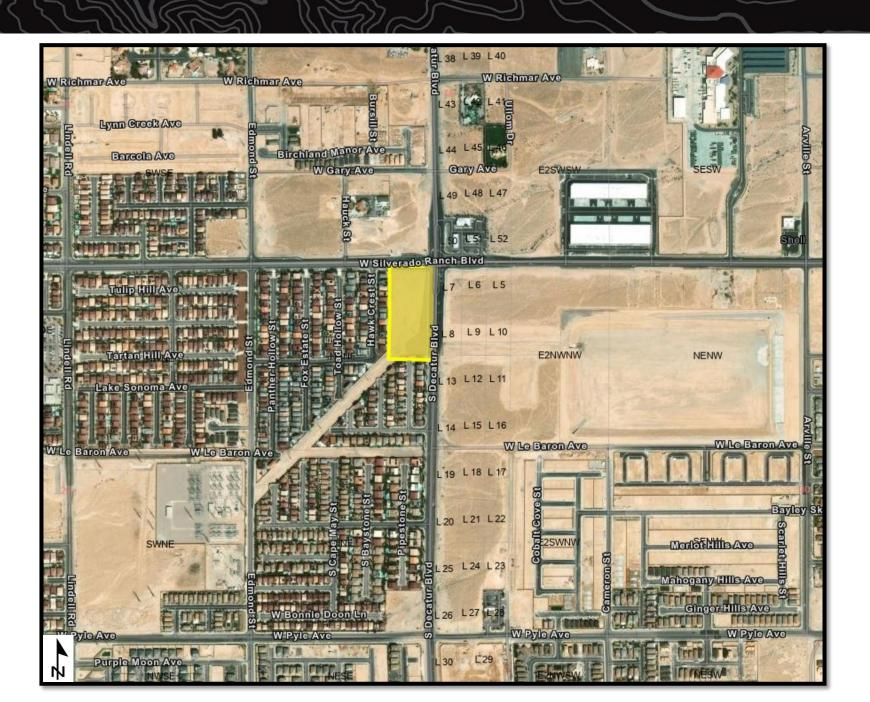
Date Reserved: 03/04/2024

Legal Land Description:

Mount Diablo Meridian, Nevada
T. 22 S., R. 60 E.,
sec. 25, E1/2NE1/4NE1/4NE1/4.

(Reference Only)

APN: 176-25-501-022



Land set aside for the purpose of: Parks &

Recreation

Acreage Reserved: 10 acres

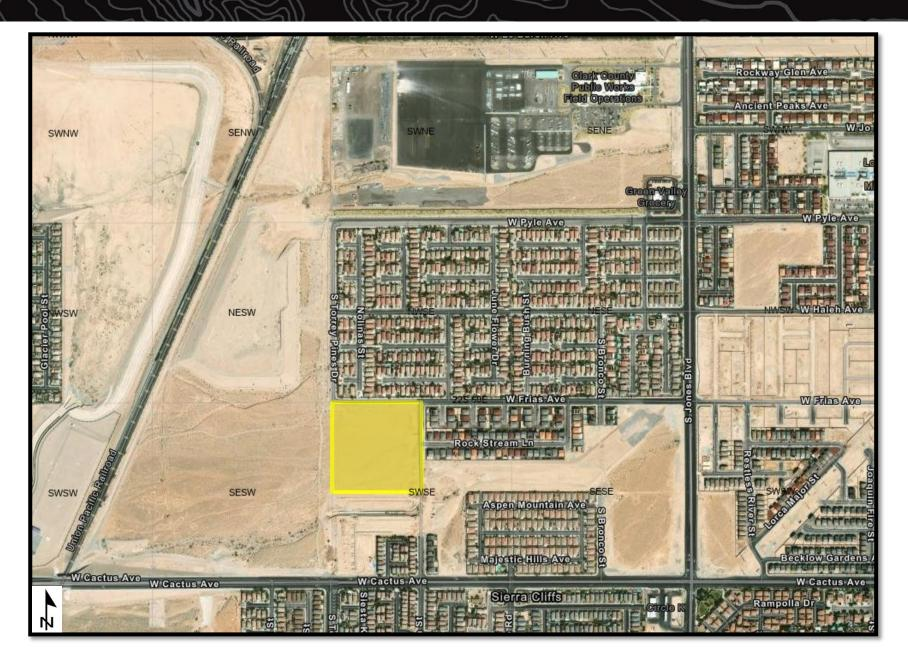
Date Reserved: 03/04/2024

Legal Land Description:

Mount Diablo Meridian, Nevada T. 22 S., R. 60 E., sec. 26, NW1/4SW1/4SE1/4.

(Reference Only)

APN: 176-26-801-013



Land set aside for the purpose of: Las Vegas

Metropolitan Police Department (LVMPD)

Acreage Reserved: 10 acres

Date Reserved: 03/04/2024

Legal Land Description:

Mount Diablo Meridian, Nevada

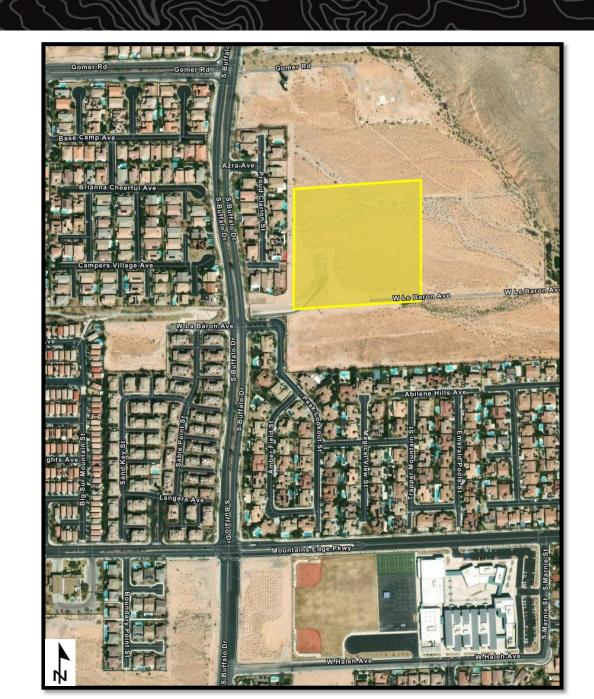
T. 22 S., R. 60 E.,

sec. 27, W1/2SE1/4NW1/4NW1/4, and

E1/2SW1/4NW1/4NW1/4.

(Reference Only)

Portion of APN: 176-27-101-036



Land set aside for the purpose of: Parks &

Recreation

Acreage Reserved: 25 acres

Date Reserved: 03/04/2024

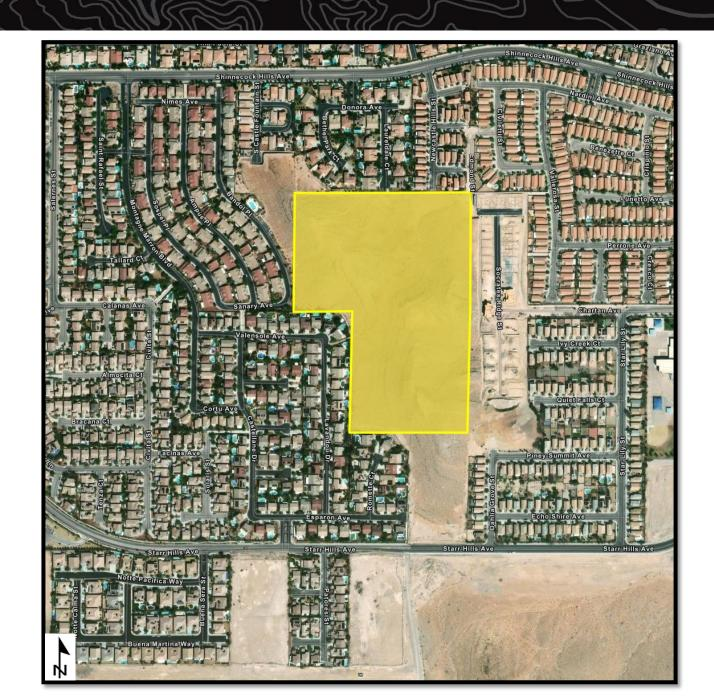
Legal Land Description:

Mount Diablo Meridian, Nevada
T. 22 S., R. 60 E.,
sec. 36, SE1/4NW1/4SE1/4, E1/2SW1/4NW1/4

SE1/4, and NE1/4SW1/4SE1/4.

(Reference Only)

APN: 176-36-801-016



Land set aside for the purpose of: College of

Southern Nevada (CSN)

Acreage Reserved: 37.50 acres

Date Reserved: 03/04/2024

Legal Land Description:

Mount Diablo Meridian, Nevada
T. 22 S., R. 61 E.,
sec. 7, W1/2SE1/4SW1/4,
SE1/4SE1/4SW1/4, N1/2NE1/4SE1/4SW1/4,
and SE1/4NE1/4SE1/4SW1/4.

(Reference Only)

Portion of APN: 177-07-401-014



Land set aside for the purpose of: Regional Transportation Commission of Southern Nevada (RTC)

Acreage Reserved: 20 acres

Date Reserved: 03/04/2024

Legal Land Description:

Mount Diablo Meridian, Nevada T. 22 S., R. 61 E., sec. 11, E1/2SW1/4SW1/4.

(Reference Only) **APN:** 177-11-401-004



Land set aside for the purpose of: Conservation

District of Southern Nevada (CDSN)

Acreage Reserved: 3.75 acres

Date Reserved: 03/04/2024

Legal Land Description:

Mount Diablo Meridian, Nevada
T. 22 S., R. 61 E.,
sec. 14, SW1/4SW1/4SW1/4SE1/4, and
W1/2NW1/4SW1/4SW1/4SE1/4.

(Reference Only)

Portion of APN: 177-14-801-021



Land set aside for the purpose of: Clark County Fire Department (CCFD)

Acreage Reserved: 2.50 acres

Date Reserved: 03/04/2024

Legal Land Description:

Mount Diablo Meridian, Nevada
T. 22 S., R. 61 E.,
sec. 30, SE1/4SE1/4SE1/4SW1/4.

(Reference Only)

APN: 177-30-401-016



Land set aside for the purpose of: Las Vegas Metropolitan Police Department (LVMPD)

Acreage Reserved: 15 acres

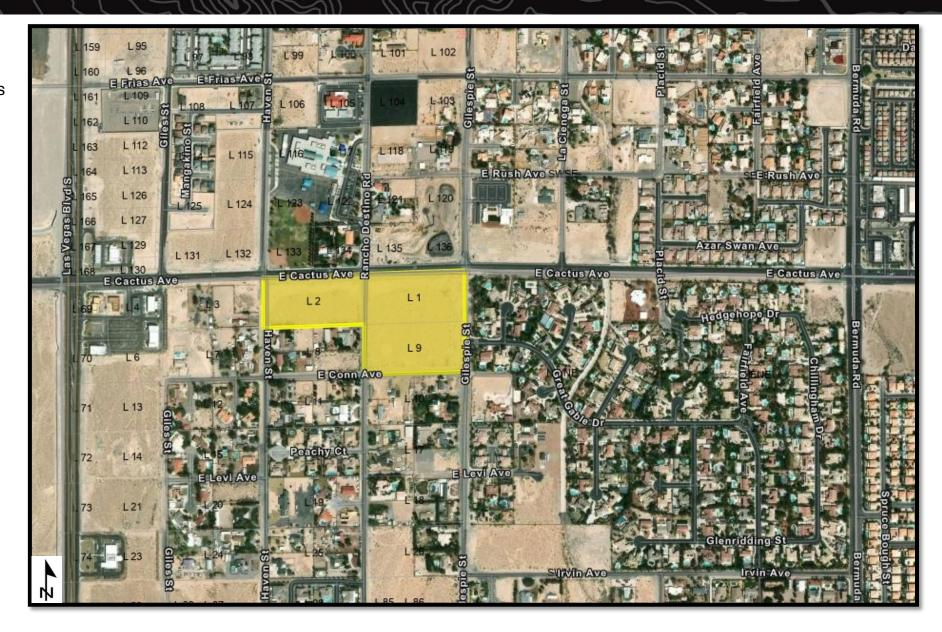
Date Reserved: 03/04/2024

Legal Land Description:

Mount Diablo Meridian, Nevada T. 22 S., R. 61 E., sec. 33, lots 1-2, and 9.

(Reference Only)

APN: 177-33-103-005



Land set aside for the purpose of:

Conservation District of Southern Nevada (CDSN)

Acreage Reserved: 5 acres

Date Reserved: 03/04/2024

Legal Land Description:

Mount Diablo Meridian, Nevada
T. 22 S., R. 61 E.,
sec. 33, W1/2NW1/4SW1/4SE1/4.

(Reference Only)

APN: 177-33-801-026



Land set aside for the purpose of:

Regional Transportation Commission of Southern Nevada (RTC)

Acreage Reserved: 5 acres


Date Reserved: 03/04/2024

Legal Land Description:

Mount Diablo Meridian, Nevada
T. 23 S., R. 61 E.,
sec. 5, N1/2NW1/4SE1/4SE1/4.

(Reference Only)

APN: 191-05-801-006



Land set aside for the purpose of: Las Vegas

Metropolitan Police Department (LVMPD)

Acreage Reserved: 10 acres

Date Reserved: 03/04/2024

Legal Land Description:

Mount Diablo Meridian, Nevada

T. 23 S., R. 61 E.,

sec. 20, N1/2NW1/4NW1/4NW1/4, and

N1/2NE1/4NW1/4NW1/4.

(Reference Only)

APN: 191-20-101-009

Portion of APN: 191-20-199-002



Land set aside for the purpose of: Regional Transportation Commission of Southern Nevada (RTC)

Acreage Reserved: 20 acres

Date Reserved: 03/04/2024

Legal Land Description:

Mount Diablo Meridian, Nevada

T. 20 S., R. 60 E.,
sec. 20, S1/2NE1/4SE1/4NE1/4,
N1/2SW1/4SE1/4NE1/4, N1/2SE1/4SE1/4NE1/4,

(Reference Only)

APN: 176-20-601-014

Portion of APN: 176-20-699-001

and NE1/4SE1/4SW1/4NE1/4.



Land set aside for the purpose of: Parks &

Recreation

Acreage Reserved: 10 acres

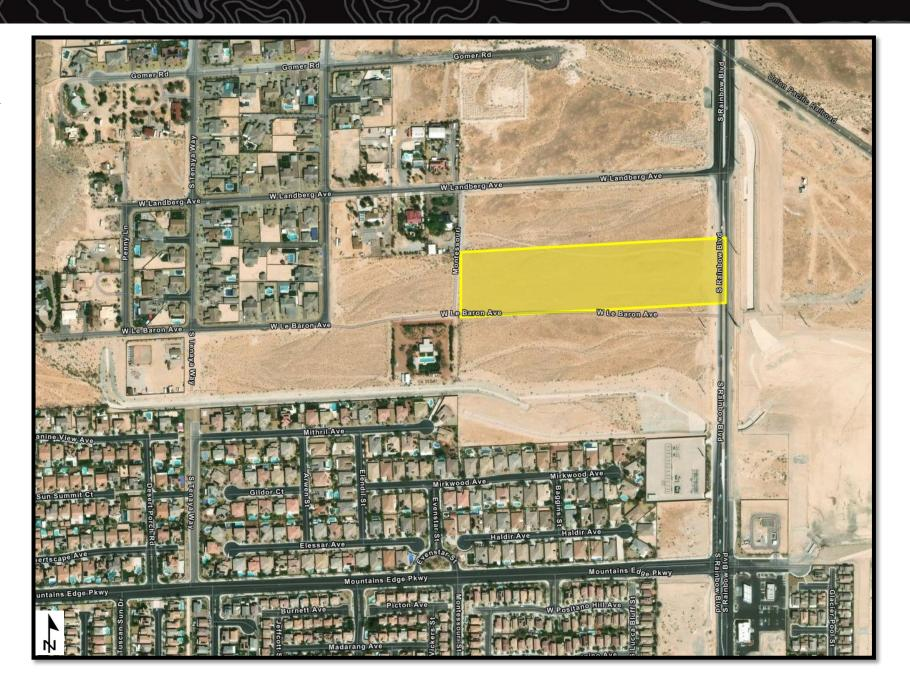
Date Reserved: 03/04/2024

Legal Land Description:

Mount Diablo Meridian, Nevada T. 22 S., R. 60 E., sec. 27, S1/2SW1/4NE1/4NE1/4, and S1/2SE1/4NE1/4NE1/4.

(Reference Only)

Portion of APN: 176-27-501-025



Reserved by: State of Nevada

Land set aside for the purpose of: Department of Motor

Vehicles (DMV)

Acreage Reserved: 56.25 acres

Date Reserved: 03/04/2024

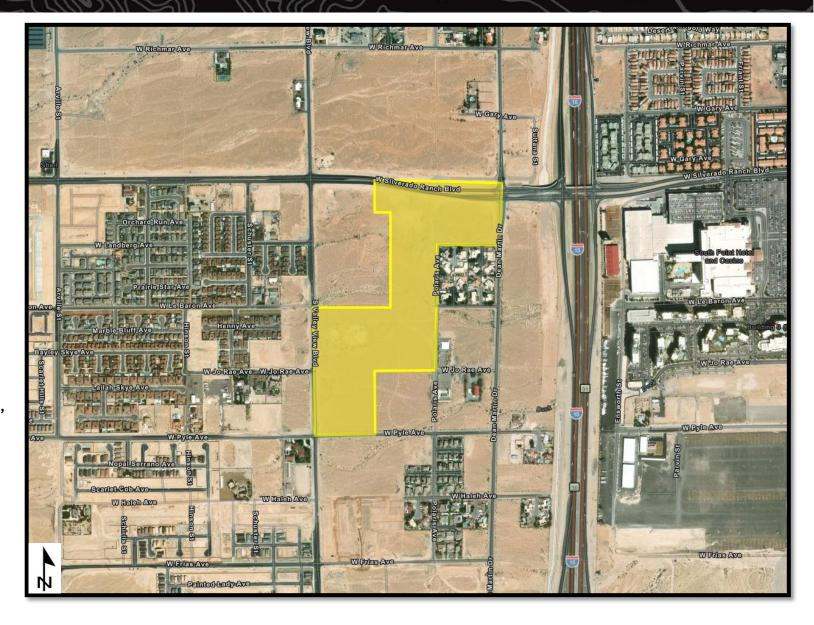
Legal Land Description:

Mount Diablo Meridian, Nevada T. 22 S., R. 61 E.,

sec. 29, NW1/4NE1/4NW1/4, E1/2NE1/4NW1/4NW1/4, NW1/4NE1/4NW1/4NW1/4, E1/2SW1/4NE1/4NW1/4NW 1/4, E1/2SE1/4NW1/4NW1/4, E1/2NW1/4SE1/4NW1/4NW1/4NW1/4, N1/2SW1/4NW1/4, and SW1/4SW1/4NW1/4.

(Reference Only)

Portion of APN: 177-29-101-007



Reserved by: State of Nevada

Land set aside for the purpose of: Nevada

National Guard

Acreage Reserved: 286.10 acres

Date Reserved: 03/04/2024

Legal Land Description:

Mount Diablo Meridian, Nevada T. 19 S., R. 62 E., sec. 20, lots 1-3, 6, 9, 11-13, 27, 29, and NE1/4 NE1/4 NW1/4 SE1/4.

(Reference Only)

Portion of APN: 123-20-000-002





Glossary of Terms and Abbreviations

M.D.M.: Mount Diablo Meridian

T.: Township

R.: Range

Sec.: Section

APN: Assessor's Parcel Number

PLSS: Public Land Survey System

GISMO: Geographic Information System Management Office

Subject to Valid Existing Rights

In the context of federal land conveyance, this means that any transfer or disposal of federal lands does not extinguish or override legally recognized rights or interests that were established before the conveyance. These rights remain enforceable even after the land is transferred to a new owner or entity.