

Final Business Plan for: Atlantic City, Big Atlantic Gulch, and Cottonwood Campgrounds Lander Field Office March 2024



Final Business Plan for: Atlantic City, Big Atlantic Gulch, and Cottonwood Campgrounds

RECOMMENDATIONS, REVIEWS, AND APPROVALS

Prepared and recommended by:	
LFO Outdoor Recreation Planner	Date
Reviewed and recommended by:	
Assistant Field Manager	Date
Reviewed and recommended by:	
Lander Field Office Manager (Acting)	Date
Approved by:	
Wind River/Bighorn Basin District Manager (Acting)	Date

This business plan was prepared pursuant to the Federal Land Recreation Enhancement Act (Public Law 10-8-447) and BLM recreation fee program policy. It establishes future management goals and priorities for the recreation fee program for campgrounds in the Lander Field Office.



United States Department of the Interior

BUREAU OF LAND MANAGEMENT Wind River/Bighorn Basin District Lander Field Office 1335 Main Street Lander, Wyoming 82520 www.blm.gov/wy



Dear Reader,

I would like to present the Final Business Plan for Lander Field Office Campgrounds. The Bureau of Land Management (BLM) Lander Field Office (LFO) currently manages three campgrounds that annually provide over 3,000 visitors with outstanding camping opportunities on their public lands. Consistent with the Federal lands Recreation Enhancement Act (FLREA) this business plan establishes a field office wide campground business plan that standardizes fees for all campgrounds within the field office. This includes Atlantic City, Big Atlantic Gulch, and Cottonwood Campgrounds.

Currently the camping fees at the Lander Field Office campgrounds, set in 1992, are \$6 per night per individual site. The Federal Land Policy and Management Act (FPLMA) authorizes the BLM to regulate the use of public lands, and the Federal Lands Recreation Enhancement Act (FLREA) authorizes the BLM to collect recreational fees when sites and areas meet specific criteria. All three developed campgrounds in the LFO meet the criteria as an expanded amenity site under FLREA.

The selected fee change outlined in this business plan would be initiated on May 1st, 2025. This includes a cost of \$20 per night for standard sites and \$40 per night for group sites. Additional vehicles can be added at a rate of \$10 per vehicle or trailer. For additional details see Section 5 of this document. The rationale for these fees, including comparison of other campgrounds with similar amenities, various fee scenarios contemplated, and a breakdown of operating costs versus anticipated revenue, is also found in this document.

The Lander Field Office provided a 30-day public comment period on the plan with postings and notifications across multiple mediums and locations. The business plan was also coordinated with Windriver Outdoor Recreation Collaborative and the Wyoming Recreation Advisory Committee (REACT). The BLM received 15 comments during the comment period and a letter of support from the Wyoming REACT. These comments are further summarized in Section 7 of this plan.

Sincerely,

Laura Lozier, Lander Field Manager (Acting)

Contents

1	Exe	cutiv	/e Summary	2
2	Intr	oduc	ction	3
	2.1	Bac	kground and Authorities	3
	2.2	Dep	partment of the Interior and BLM Priorities	4
	2.3	Lan	der Field Office Overview	4
	2.4	Lan	der Field Office Recreation Program Overview	4
	2.4.	1	Applicable Land Use Plan Decisions	4
	2.4.	2	Resources and Attractions	5
	2.4.	3	Visitation Statistics and Trends	5
	2.4.	4	Visitor Demographics	6
	2.4.	5	Partnerships and Volunteers	6
3	Des	cript	tion of Fee Sites Covered by This Plan	7
	3.1	Site	e Overview and Amenities	7
	3.1.	1	Atlantic City Campground	8
	3.1.	2	Big Atlantic Gulch	9
	3.1.	3	Cottonwood Campground	9
	3.2	Visi	itor Use, Trends, and Demographics	9
	3.2.	1	Visitation Statistics and Trends	9
	3.2.	2	Visitor Demographics	11
	3.3	Par	tnerships and Volunteers	11
4	Exis	sting	Financials	12
	4.1	Ann	nual Operating Cost	12
	4.2	Pric	prities for Future Expenditures	12
	4.2.	1	Maintenance Expenses	12
	4.2.	2	Savings To Ensure Continuity of Operations	13
	4.2.	3	Planned New Investments	13
	4.3	Exis	sting Revenue	13
5	Fina	ancia	al Change	13
	5.1	Ass	sumptions:	13
	5.2	Sele	ected Fee:	14
	5.3	Oth	er Methods	14

	5.3.	1	No Change	. 14
	5.3.	2	Break-even	. 15
	5.3.	3	Comparables	. 15
6	Eff€	ects (Comparison	. 16
	6.1	Rec	reation and Visitor Services	.16
	6.2	Biol	ogical and Cultural Resources	. 17
	6.3	Soc	io-economic	. 17
	6.3.	1	Impact to Underserved Communities	. 17
	6.3.	2	Impact to Revenue of Other Providers	. 17
7	Pub	olic O	utreach	. 17
	7.1	Pub	lic Outreach Process	. 17
	7.2	Pub	lic Involvement Summary	. 18

List of Tables

Table 1: LFO Recreation Management Areas (RMA)	5
Table 2: Overview of LFO Expanded Amenity Sites	8
Table 3: Overview of Expenditures at LFO Campgrounds	12
Table 4: Yearly Gross Revenue of LFO Campgrounds	13
Table 5: Selected Fee	14
Table 6: Comparable Facilities	15
Table 7: Percent of Annual Operating Cost Generated from Users by Method	16
Table 8: Agencies and Organizations Consulted	18
Table 9: Individuals Consulted	18
Table 10:Comment Summary and Response	19

List of Figures

Figure 1: Map of LFO Fee Sites	2
Figure 2: Lander Field Office Visits and Trend	6
Figure 3: Atlantic City Campground Visits and Trend	
Figure 4: Big Atlantic Gulch Campground Visits and Trend	10
Figure 5: Cottonwood Campground Visits and Trend	11
Figure 6: Wyoming REACT Letter of Support	23

1 Executive Summary

As directed by the Federal Lands Recreation Enhancement Act of 2004, this business plan provides information regarding fee rates at the three Lander Field Office Expanded Amenity Sites: Atlantic City Campground, Big Atlantic Gulch Campground, and Cottonwood Campground. These campgrounds are displayed in Figure 1. The plan also compares the final fee schedule with three other fee options including no change, break-even, and a comparables methods.

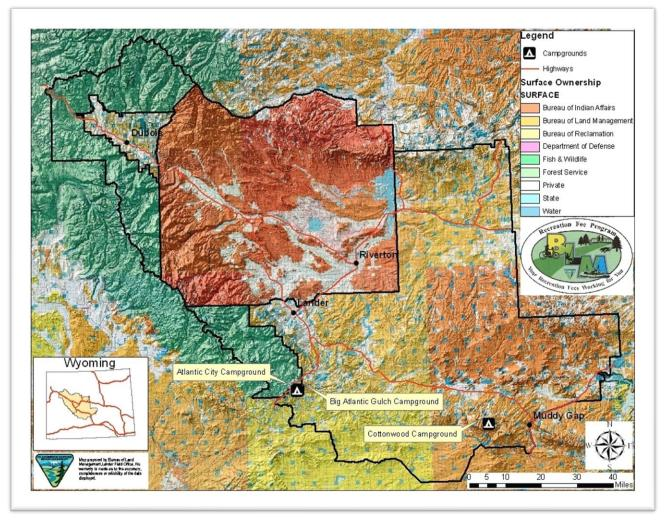


Figure 1: Map of LFO Fee Sites

2 Introduction

2.1 Background and Authorities

The authorities and regulations for this business plan are:

- The Federal Land Policy and Management Act of 1976 (Public Law 94-579), contains the BLM's general land use management authority over the public lands, and establishes outdoor recreation as one of the principal uses of those lands. Section 302 (b) of FLPMA authorizes the BLM to manage the use of the public lands through permits.
- Section 315 of the Department of the Interior and Related Agencies Appropriations Act of 1996, established the Recreation Fee Demonstration Program (Public Law 104-134) as a 3-year pilot program, which authorized the BLM to keep recreation fees collected and expend them within the guidelines of the law. Public Law 106-291 extended the authorization for the program through September 30, 2004, until enactment of the Federal Lands Recreation Enhancement Act.
- The Federal Lands Recreation Enhancement Act of 2004 (Public Law 108-447) repealed applicable portions of the Land and Water Conservation Fund Act and replaced the BLM's authority to collect recreational fees. This law authorizes BLM to collect recreation fees at sites that meet certain requirements, allows BLM to keep the fee revenues at the local offices where they are collected, and directs how BLM will manage and utilize these revenues. Section 6802 contains BLM's authority to issue permits and charge a permit fee for use at the LFO Campgrounds.
- Code of Federal Regulations, Title 43, Part 2930 (43 CFR 2930), contains the regulations governing the BLM's recreation permitting programs. 43 CFR, Subpart 2933.11 contains the BLM's authority to issue recreation use permits for use of the LFO Campgrounds. It states that, "You must obtain a Recreation Use Permit for individual or group use of fee areas. These are sites where we provide or administer specialized facilities, equipment, or services related to outdoor recreation. You may visit these areas for the uses and time periods the BLM specifies. We will post these uses and limits at the entrance to the area or site and provide this information in the local BLM office with jurisdiction over the area or site. You may contact this office for permit information when planning your visit. This information will also be posted online.
- BLM Recreation Permit Administration Handbook (H-2930-1), explains how the BLM implements its recreation permit and fee program. Chapter 2, page 71, states: "The intent of the BLM Recreation Fee Program is not to maximize revenue but to help protect natural resources, provide for public health and safety, and facilitate access to public lands and related waters. Fees should be balanced and affordable for all members of the public, rather than an impediment. Fees are a way of ensuring that those who actively use recreation opportunities make a greater, but reasonable, contribution toward protecting and enhancing these opportunities than those who do not."

2.2 Department of the Interior and BLM Priorities

The Department of the Interior (DOI) Strategic Plan for Fiscal Years 2022-2026 provides the BLM with goals, objectives, and strategies for implementing the Biden-Harris Administration priorities as well as the priorities of DOI Secretary Haaland.

This business plan makes progress towards the DOI strategic plan. Specifically, performance goal 2.3.1 directs the BLM to ensure that visitors to public lands are satisfied with recreational opportunities. As such, this business plan seeks to ensure that fee revenue is returned to the site of where it is generated, while also ensuring that the facilities maintain a revenue stream to support maintenance and provide for visitor enjoyment.

The business plan also makes progress towards *The Bureau of Land Management's Blueprint for* 21st Century Outdoor Recreation. Specifically, this plan implements several 'core strategies' that are integral to achieving the four pillars of the blueprint, including:

- 1. Grow and Diversify Resources for BLM Recreation
- 2. Prioritize and Embrace Partnerships
- 3. Expand Outreach and Establish a Culture of Inclusion
- 4. Meet the Demand, Protect Resources, and Improve Access

2.3 Lander Field Office Overview

The Lander Field Office (LFO) encompasses 6.6 million acres in central Wyoming and includes most of Fremont County; the southwest corner of Natrona Country; and small portions of Carbon, Sweetwater and Hot Springs Counties (Figure 1). Of the 6.6 million acres, 2.5 million acres are public lands (surface estate) managed by the BLM. The LFO also manages approximately 2.7 million acres of federal mineral estate.

The LFO manages a wide diversity of resources and uses including National Historic Trails, the Continental Divide National Scenic Trail (CDNST), historic mining areas, rock climbing, hiking, mountain biking, hang gliding, livestock grazing, and wild horses.

2.4 Lander Field Office Recreation Program Overview

2.4.1 Applicable Land Use Plan Decisions

The Approved Lander Resource Management Plan (2014) provides a framework for Recreation and Visitor Service decision making across the entire planning area. Specifically, the RMP identified Recreation Management Areas (RMAs) in response to demonstrated customer demand for recreation opportunities. H-8320-1 Planning for Recreation and Visitor Services, defines the two types of RMAs as follows:

Special Recreation Management Areas (SRMA): An administrative unit where the exiting or proposed recreation opportunities and recreation setting characteristics are recognized for their unique value, importance, or distinctiveness, especially compared to other areas used for recreation.

Extensive Recreation Management Area (ERMA): An Administrative Unit that requires specific management consideration to address recreation use, demand, or recreation and visitor service program investments.

Of the 2.5 million surface acres within the LFO, 21% (518,680 acres) are within an RMA where visitor services and recreation opportunities are a management priority. In contrast, 79% (1,981,320 acres) of the Field Office are not within an RMA and therefore resource protection, user health and safety, and conflict reduction is the focus of the R&VS program in these areas. Table 1 below list the RMAs designated in the 2014 Lander RMP.

RMA Name	RMA Acres
Lander Valley Community-based SRMA Zones: Johnny Behind the Rocks (4,828 acres), The Bus at Baldwin Creek (1,159 ac.), and Sinks Canyon Climbing Area (139 ac.)	6,126
Dubois Mill Site Community-based SRMA	608
Sweetwater Rocks Undeveloped SRMA	41,806
Sweetwater Canyon Undeveloped SRMA	9,136
Green Mountain ERMA ¹	129,579
Lander Slope/Red Canyon ERMA	38,876
Whiskey Mountain/Eastfork ERMA	15,913
Beaver Creek Nordic Ski Area ERMA	748
CDNST Destination SRMA Zones: Alkali Basin (37,407) and Sweetwater Historic Mining District (45,394) ²	82,801
National Trails Undeveloped SRMA	92,598
National Historic Trails (NHT) Destination SRMA Zones: NHT Auto Tour Route and Group Reenactment	62,331
CDNST ERMA	4,589
Willow Creek National Scenic and Historic Trails (NSHT) ERMA	33,569
 Cottonwood Campground is located within the Green Mountain ERMA Atlantic City and Big Atlantic Gulch Campgrounds are located within the Sweetwater Mining District Zo SRMA 	ne of the CDNST

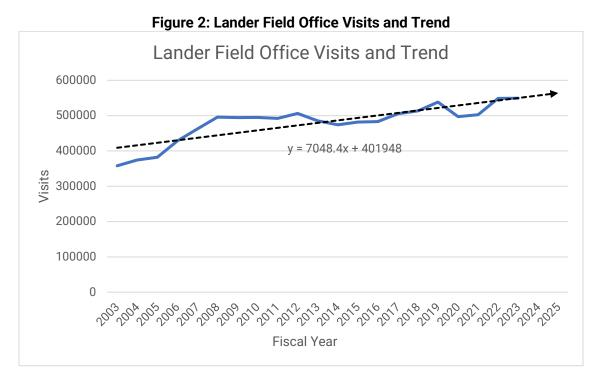
Table 1: LFO Recreation Management Areas (RMA)

2.4.2 Resources and Attractions

The Lander Field Office has always attracted traditional users (such as hunters, recreational shooters, and rockhounds) who disperse throughout the large blocks of contiguous public lands offered within the field office. In addition, there is immense growth and interest to attractions such as the South Pass Segment of the Oregon/California/Mormon Pioneer/Pony Express National Historic Trail and the Continental Divide National Scenic Trail. Finally, the LFO is known as a destination area for mountain biking and climbing. Most recently, Johnny Behind the Rocks was recognized by the International Mountain Bike Association as a top 20 BLM Mountain Biking Area; and Sinks Canyon received similar recognition from the climbing community as a top 20 Climbing Area.

2.4.3 Visitation Statistics and Trends

As displayed in Figure 2 below, visitation in the Lander Field office has been increasing. This trend is due to the increased popularity of destinations like the National Historic and Scenic trails, but also an increased interest in close to home recreation opportunities like those provided at Johnny Behind the Rocks.



2.4.4 Visitor Demographics

In the summer months (June - August), the Lander Field Office receives an influx of destinationoriented visitors. Many of these visitors are on their way to Grand Teton and Yellowstone National Park. However, many visitors' primary destination is the National Historic Trails within the Lander Field Office, as these trails contain numerous facilities that attract visitators. Specifically, handcart trekking and site visitation in association with the Mormon Pioneer National Historic Trail account for over 75,000 visitors annually. In addition, it is during this time that the community of Lander hosts several festivals and social attractions such as the International Climbing Festival and the Jurassic Classic Mountain Bike Festival.

By fall (September-November), the visits tend to be focused on the Big Game Hunting Season with use dispersing throughout the field office. Hunters tend to focus within the South Pass and Green Mountain region, due in part to the facilities available as well as the hunting opportunities prescribed by Wyoming Game and Fish in these areas. The visits during this timeframe are mixed between Wyoming Residents and non-residents.

The winter and spring (December-May) season brings local and sometimes regional visitors to the close to home recreation areas such as the Lander Valley Community SRMA and the Beaver Creek Nordic Ski ERMA. Each of these areas are intensively developed to provide for close to home recreation and skill development. In addition, dispersed uses from locals continues so long as access is not impeded by snow or mud.

2.4.5 Partnerships and Volunteers

The LFO has a diverse partnership and volunteer program that supports the stewardship of public land and facilities. Non-profit groups such as Boy Scouts of America, Lander Cycling,

Wyoming Pathways, The Church of Jesus Christ of Latter-Day Saints, Oregon-California Trails Association, Friends of Dubois Badlands, and Wind River Backcountry Horsemen are all active in the LFO. These partnerships are essential to providing for more intensive customer demands for recreation opportunities that could not be provided solely by the LFO recreation program.

3 Description of Fee Sites Covered by This Plan

3.1 Site Overview and Amenities

This business plan is focused on the three fee sites in the Lander Field Office: Atlantic City Campground, Big Atlantic Gulch Campground, and Cottonwood Campground. Each of these sites contain enough amenities to be classified by the Federal Lands Recreation Enhancement Act (FLREA) as an Expanded Amenity Site.

These sites are further defined in H-2930-1 as:

"This category includes sites and services that provide direct benefits to individuals or groups. It is appropriate that the individual or group receiving a direct service or using a specialized facility should bear a greater share of the direct costs of providing the service or facility. ...

Expanded amenity recreation sites and services include the following:

(1) Developed campgrounds with at least five of the following nine amenities: tent or trailer spaces, picnic tables, drinking water, access road, refuse containers (trash receptacles), toilet facilities, fee collection by an employee or agent of the BLM, reasonable visitor protection, and (if campfires are permitted in the campground) simple devices for containing a campfire. ..."

As detailed in table 2 below, each of the campgrounds discussed in this plan contain all the services required of a campground to be considered an 'Expanded Amenity Site'.

Table 2. Overview of LFO Expanded Amenity Sites					
Amenity	Atlantic City	Big Atlantic Gulch	Cottonwood		
	Campground	Campground	Campground		
Tent or Trailer	18 sites	8 Sites	17 Sites		
Spaces					
Picnic Tables	One per site	One per site	One per site		
Drinking Water	Well, holding tank,	One well and hand	One well and hand		
	and distribution	pump	pump		
	system with seven				
	hose bibs.				
Drinking Water	Testing, monitorir	ng, and facility mainten	ance by LFO staff		
Testing	meets EPA T	ransient Drinking Wate	er Standards.		
Access Roads	Access roads are or	pen seasonally and ma	intained annually to		
	reasonably a	accommodate trucks a	nd campers.		
Refuse Containers	Four containers	Two, with biweekly	Four, with biweekly		
	with biweekly trash	trash removal	trash removal		
	removal conducted	conducted by a	conducted by a		
	by a contractor.	contractor.	contractor.		
Visitor Protection	Campground host,	Campground host,	Consistent LFO		
	Consistent LFO	Consistent LFO	staff and LEO		
	staff and LEO	staff and LEO	patrols.		
	patrols.	patrols.			
Toilet Facilities	Five units with	Two units with	Four units with		
	biweekly cleaning	biweekly cleaning	biweekly cleaning		
	and toilet paper	and toilet paper	and toilet paper		
	restocking by a	stocking by a	stocking by a		
	contractor	contractor	contractor.		
Fee Collection		be with collection by L			
Fire Rings	One prefabricated metal fire ring and cement pad per site.				
	Weekly ash removal by a contractor.				

Table 2: Overview of LFO Expanded Amenity Sites

3.1.1 Atlantic City Campground

Atlantic City Campground is located just a few miles from the community of Atlantic City and the South Pass City Wyoming State Historic Site. The Campground is shaded by a forested draw with mixed conifers and aspen. Nearby attractions in the area include Miner's Delight Historic Site, South Pass City Historic Site, Atlantic City, the National Historic Trails and interpretive sites, Continental Divide National Scenic Trail, and the USFS Managed Wild Iris rock climbing area. Atlantic City Campground offers 18 campsites featuring picnic tables and campfire grills. Also included are vault toilets, potable water, receptacles for garbage collection, and a campground host during the summer months. It is handicap accessible and can accommodate large recreational vehicles.

3.1.2 Big Atlantic Gulch

Big Atlantic Gulch is located in a pocket of young aspens on the Fort Stambaugh Loop Road just one-half mile from Atlantic City campground. The attractions and uses of this campground are the same as detailed for Atlantic City Campground. Big Atlantic Gulch Campground offers 8 sites for tent and recreational vehicle use with picnic tables and campfire grills. Potable water, vault toilets, and receptacles for garbage collection are also included. This site is overseen by the Atlantic City Campground Host during the summer.

3.1.3 Cottonwood Campground

Cottonwood Campground is situated on Cottonwood Creek on the east loop of Green Mountain Road in south-central Wyoming. It's location among aspens and pines offers visitors cool shade on warm summer days, and excellent opportunities to view wildlife throughout the summer and fall. Popular activities in the area include hunting, fishing, viewing Wild Horses and other wildlife, camping, picnicking, rock collecting, and driving off-highway vehicles (OHVs). Cottonwood Campground offers 17 campsites for tent or recreational vehicle use with picnic tables and campfire grills. Also included are vault toilets, potable water, and receptacles for garbage collection. The campground is open from June 1 to December 1.

3.2 Visitor Use, Trends, and Demographics

3.2.1 Visitation Statistics and Trends

As demonstrated in the figures below, over the last 5 years, visitation to all of the campgrounds is on an upward trend. Visitation was down in 2023, while many variables could be driving this, it is very likely that the late opening of the campgrounds (45 days later, due to record snow loads) in spring of 2023 contributed heavily to this decline.

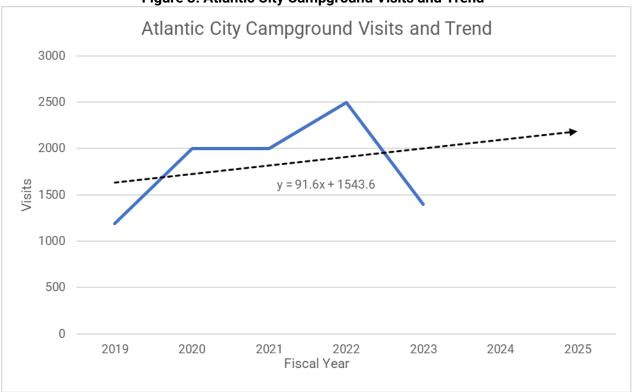
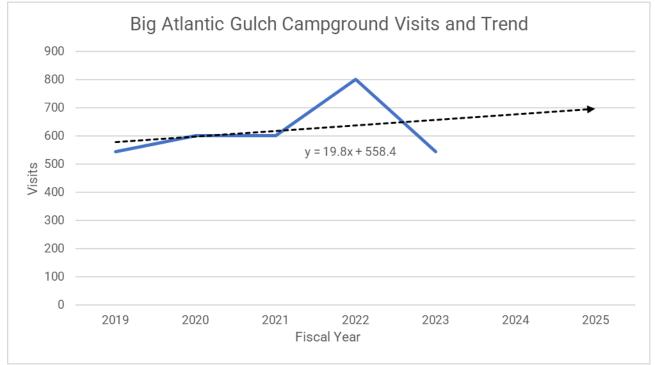
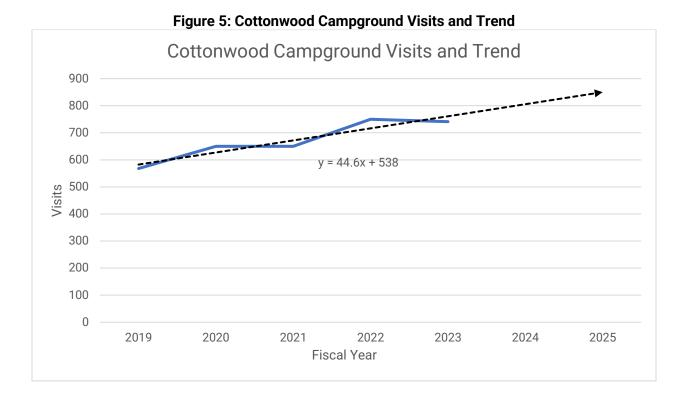


Figure 3: Atlantic City Campground Visits and Trend

Figure 4: Big Atlantic Gulch Campground Visits and Trend





3.2.2 Visitor Demographics

The visitor demographics to the campgrounds is congruent with that of the Field Office that is discussed in section 2.4.4. The Atlantic City and Big Atlantic Gulch Campgrounds receive heavy visitation from groups interested in the history of the area, as well as prospectors. Each campground receives annual visitation from both national and international visitors, with Wyoming residents comprising the majority of visitation. The Cottonwood Campground attracts visitors from the Casper region, while the Atlantic City and Big Atlantic Gulch Campgrounds attract visitors from Rock Springs and Green River region. All three sites are popular to residents of Riverton and Lander due to their proximity to these population centers.

The highest visitation period to Atlantic City and Big Atlantic Gulch tends to occur in early to mid-July, culminating with the State Parks events surrounding Gold Rush Days. On the other hand, Cottonwood Campground receives peak visitation during the fall hunting season, culminating in Mid-September to Mid-October with opening of Pronghorn, Elk, and Mule Deer seasons.

3.3 Partnerships and Volunteers

Over the last 5 years, the LFO has implemented several partnerships and volunteer projects at each of these campgrounds. For example, a troop of Boys Scouts assisted the LFO with replacing and painting the boards in each of the campgrounds. In addition, the site-host is a volunteer position who receives free camping, hookups, and a small daily stipend during their time of service. These volunteer efforts have proven extremely economical to the BLM, whilst

providing meaningful volunteer opportunities to customers who want to be involved with the stewardship of the site. Ultimately, these partnerships keep operating cost low, and these savings are passed to the campground user.

4 Existing Financials

The current rate for a Recreation Use Permit (RUP) at each campground is \$6.00 per site/night, with Golden Age Passport Holders paying \$3.00 per night. Dividing the total revenue generated in 2023 by the total RUPs, indicates an average visitor fee of \$4.66 per RUP. Therefore, the three LFO Campgrounds sell a yearly average of 2,380 Recreation Use Permits (RUP) to generate \$11,100 in annual revenue. Annually, the BLM spends \$53,172 to operate the three sites, which results in an annual loss of \$42,072. These data are further detailed in the rest of this section.

4.1 Annual Operating Cost

The table below details the annual operating expenditures for the three LFO Campgrounds.

Table 5. Overview of Experialities at El O Gampgiounds				
Expenditure Item (provider)	Cost	Funding Source		
Janitorial Services (contracted service)	\$20,039	Mix of fee revenue and appropriated funds.		
Toilet Pumping (contracted service)	\$18,133	Mix of fee revenue and appropriated funds.		
Water Testing (BLM Labor)	\$3,700	Appropriated funds.		
Fee Collection (BLM Labor)	\$3,800	Appropriated Funds		
Atlantic City and Big Atlantic Gulch Campground Host (Paid Volunteer)	\$3,000	Fee Revenue		
Law Enforcement (BLM Labor)	\$3,200	Appropriated Funds		
Incidental Maintenance Supplies	\$1,300	Fee Revenue		
Total Annual Expenditure	\$53,172			

Table 3: Overview of Expenditures at LFO Campgrounds

4.2 Priorities for Future Expenditures

4.2.1 Maintenance Expenses

The BLM Lander Field Office expends \$39,500 annually on standard maintenance activities including cleaning and toilet pumping. Other maintenance costs include painting and finishing of picnic tables, painting of outbuildings, and sign replacements. These costs occur on a

random basis in unpredictable increments, however, the LFO tentatively plans for these activities at least one-in-five years.

4.2.2 Savings To Ensure Continuity of Operations

To ensure an entire year of continuous service, the BLM Lander Field Office needs to be able to fund the janitorial services and toilet pumping operations which cost \$38,172 annually. Since the campgrounds average \$11,100 in annual revenue, the minimum (under the current fee structure) that the LFO should save to ensure operations is \$27,072.

4.2.3 Planned New Investments

In the next 5-10 years (as funding allows), the BLM Lander Field Office is planning to install tent pads and new fire grates and pits at all 46 sites within the three campgrounds. The projected cost of the tent pads materials and labor is \$100,000, while the projected cost for the fire grates and pits is \$60,000. Finally, the LFO desires to implement electronic kiosks at all sites. The initial investment in electronic kiosks is high, but the ease of use for users and the reduced collection time is worth the investment. The projected cost for purchasing and installing the electronic kiosks is \$30,000.

4.3 Existing Revenue

Table 4 below shows the revenue generated by each fee site for the last 5 years.

Table 4. Tearly 61055 Revenue of LFO Campgrounds					
	2019	2020	2021	2022	2023
Atlantic City	\$4,143	\$4,733.75	\$5,756.75	\$4,917.54	\$6,152.06
Campground					
Big Atlantic	\$2,350.75	\$1,952.25	\$2,602.89	\$2,086	\$2,291
Gulch					
Campground					
Cottonwood	\$3,318.67	\$3,608.65	\$4,340.25	\$3,178.73	\$4,051.85
Campground					
Sum of All	\$9,812.45	\$10,294.65	\$12,699.89	\$10,182.27	\$12,494.91
Campgrounds					

Table 4: Yearly Gross Revenue of LFO Campgrounds

5 Financial Change

5.1 Assumptions:

The following assumptions are necessary to project the fee calculations for each fee method:

- RUP sales will remain at the five-year annual average of 2,380 permits. In the last 2 years the BLM LFO has refined its RUP counting process during receipting. As a result, historic RUP data is inconsistent and produced error. To account for this issue, the BLM LFO divided each year's total RUP Revenue by the average paid per RUP (4.663) to produce a yearly total of RUPs issued. The Five-year annual RUP average was then calculated by totaling the last 5 years of RUPs (11,900) and dividing by the number of years (5).
- 2) To avoid the need for coins, any odd number or decimal is rounded to the nearest even number.

- 3) The Golden Age and America the Beautiful discounts will continue to be popular. Currently the undiscounted fee is \$6 per night, but the average paid per RUP is \$4.663. The average paid per RUP is 78% of the undiscounted rate. This analysis assumes that the average paid per RUP will remain at 78% of the undiscounted rate.
- 4) The cost of maintaining the sites has increased substantially in the last two decades. However, it is unlikely that annual expenses will increase significantly because the cleaning and pumping contracts (72% of the annual expenditures) are fixed through 2026. Therefore, annual expenditure projections will remain at the 2023 level of \$53,172.
- 5) The selected fee structure could result in a positive net revenue to the BLM. If this occurs, all revenue will go back to the priorities for future expenditures detailed in section 4.2 of this document.

5.2 Selected Fee:

The Table below describes the final fee:

Table 5: Selected Fee						
Site Type	Nightly Fee Per Site (Passport)	Maximum number of people per site ¹	Any Combination of Vehicles or Trailers Allowed Before Additional Charges	Additional Vehicle or Trailer Fee (Passport)	Estimated Vehicle and Trailer Capacity ²	
Standard	\$20 (\$10)	10	2	\$10 (\$5)	4	
Group	\$40 (\$20)	20	4	\$10 (\$5)	6	
 All rules and restrictions in developed sites are established through the process identified in 43 CFR 8365.2. Many of these rules can and do change as needed to address visitor service issues. All vehicles trailers and tents must locate within the established parking area and tent pads at each site. Tents are allowed on 						

Table 5: Selected Fee

All vehicles, trailers, and tents must locate within the established parking area and tent pads at each site. Tents are allowed on both the parking area and tent pads. Vehicles or trailers are not allowed on the tent pads.
 Since this fee rate varies based on use and site type, the prediction of revenue assumes an

Since this fee rate varies based on use and site type, the prediction of revenue assumes an undiscounted rate of \$30 and an average paid per RUP of \$23.40 This will result in \$55,692 of annual revenue. Assuming 2023 spending levels, the Fee would result in a net revenue of \$2,520. In the event of positive net income, the BLM will ensure the entirety of the revenue goes back to the future expenditures detailed in section 4.2 of this document or other pressing investments in the campgrounds.

5.3 Other Methods

The document compares the selected fee method to three other methods: no change, breakeven, and comparables. Each of these methods are explained further.

5.3.1 No Change

This method would continue to charge \$6 per night and \$3 per night for the discounted rate for Golden Age and America the Beautiful Passport holders. Annual gross revenue would remain near the current five-year average of \$11,100, which will result in an annual operating loss of \$42,072.

5.3.2 Break-even

This method implements a fee structure of sufficient rate to recover most of the 2023 operational cost.

Given these assumptions, the BLM would charge \$28/night and \$14/night for the discounted rate for Golden Age and America the Beautiful Passport holders. This rate will result in an average paid per RUP of \$21.84, which will bring the annual revenue to \$51,790, which is nearly commensurate with the 2023 annual operating cost, but still results in an annual loss of \$1,382.

5.3.3 Comparables

This method derives a fee by finding the median of other fees charged by nearby facilities that contain similar amenities to the LFO campgrounds. The following adjustments were necessary to facilitate this calculation:

- 1. The Dexter Mill RV Park in Atlantic City has electric and sewer to each RV site, however, it has 5 sites that are not shaded and in a gravel lot, so it is considered comparable to the LFO developed sites.
- The Sleeping Bear and Twin Pines RV parks in Lander have variable rates ranging from full hook-up RV sites to tent sites. Since the RV sites provide more amenities than the LFO campgrounds and the tent sites provide less, the BLM calculated an average rate for each of these businesses.
- 3. Wyoming State Parks charges a discounted rate for Wyoming Residents, this type of discount is not feasible on Federal Lands. Therefore, an average was derived between the non-resident and resident calculation.
- 4. The USFS Campgrounds are currently \$15 per night but are in the process of moving that rate to \$20 a night. This method assumes the higher rate.

The comparables used for this method are displayed below in Table 6.

Name	Manager	Comparable Standard Rate per Night			
Dexter Mill RV Park	Private	\$45			
Sleeping Bear RV Park	Private	\$35			
Twin Pines	Private	\$38.5			
Boysen State Park	Wyoming State Parks	\$25.25			
Sinks Canyon State Park	Wyoming State Parks	\$15.75			
Worthen Meadows Campground	USFS	\$20			
Fiddlers Lake Campground	USFS	\$20			
Average C	omparable	\$28.50			
Average Comparable Round	\$28.00				
Median Co	\$25.25				
Median Comparable Round	Median Comparable Rounded to Nearest Even Number				

Table 6: Comparable Facilities

With this method the BLM would charge \$26 per night and \$13 per night for Golden Age and America the Beautiful Passport holders. This rate would result in an average paid per RUP of

\$20.28, which would bring the annual revenue to \$48,266, which will result in an annual operating loss of \$4,906.

6 Effects Comparison

6.1 Recreation and Visitor Services

Table 6 below shows each method and the projected annual operating cost born by users of facilities.

Method	Nightly Undiscounted Rate	Projected Gross Annual Revenue	% of 2023 operating cost from users
Selected Fee	Variable based on use and site type. See section 5.2	\$55,692 ¹	100%²
No Change	\$6	\$11,100	21%
Break-even	\$28	\$51,790	97%
Comparables	\$26	\$48,266	91%

Table 7: Percent of Annual Operating Cost Generated from Users by Method

1. Since this method is variable based on use and site type, projected gross annual revenue was calculated using a projected undiscounted rate of \$30. 2. The selected fee structure could result in a positive net revenue to BLM. If this occurs, all revenue will go back to

the priorities for future expenditures detailed in section 4.2 of this document.

The Lander Field Office and Wyoming has experienced an increase in the cost to maintain recreation sites which has been compounded by increased demand for a developed camping experience. The increase of fees at the LFO fee sites would allow the facilities to be more selfsustaining. Self-sustaining sites are insulated from agency budget fluctuations which will allow the LFO to continue to fund annual campground operating costs, without reliance upon appropriated funds, which can fluctuate. This is especially important regarding the agency's ability to continue to fund the restroom cleaning contracts for each campground. These services increase public health and safety at the campgrounds and improve visitor experience.

Campground facilities (e.g., restrooms, trash receptacles) also help to protect resources in other locations throughout the LFO by decreasing the potential for negative effects to resources from human waste and refuse. An increase in fees commensurate with available amenities would ensure that funds are available to provide for routine maintenance and replacement of infrastructure.

Since the selected fee schedule has the structure to grow with use, it will also be the most selfsustaining and the least reliant on appropriated funds, which will allow the LFO to sustain the quality of the site and services. The fee structure will also potentially provide a partial funding source for improvements. As a result, visitor experience, satisfaction, and health and safety would be improved.

Finally, it is impossible to project how the selected fee increase will impact use patterns and ultimately fee revenue. In example, while use could decrease to a level below current visitation levels, it is impossible to project that with enough accuracy to also relate that to gross and net revenue. Also, it is important to conversely assume that operations cost would also go down commensurately with visitation. As directed by the FLREA, BLM will continue to evaluate and update this business plan to ensure fee levels meet FLREA and LFO Planning objectives.

6.2 Biological and Cultural Resources

Visitation to public lands within the LFO continues to increase. The availability of maintained campgrounds may decrease negative effects to the environment from the creation of dispersed camping sites and the accumulation of human waste. Developed campground facilities provide the BLM with opportunities to reduce the amount of human waste, trash, fire pits, and other resource damage on the land that it manages. An increase in funds available to maintain campground facilities would help to avoid the use of funding or workforce from other program areas, preventing negative effects to resources beyond the immediate scope of the campground program.

6.3 Socio-economic

6.3.1 Impact to Underserved Communities

While the 'no change' method has the least impact to underserved communities because it proposes the lowest fee; it is assumed that under all fee calculation methods the likelihood of impacts to underserved communities will be greatly reduced because the LFO continues to allow free camping in the majority of the 2.5 million acres it manages. These opportunities are prevalent in the areas directly adjacent to the developed campgrounds, so visitors will not be displaced to other areas if they seek a free site. In addition, the LFO has several developed sites within the field office where fees could be charged but aren't to promote access and enjoyment of the area.

Additionally, the selected method gives visitors the option to share sites and carpool if they desire to keep fees low, while also, increasing the cost as the use on infrastructure increases. For these reasons, the selected method strikes a balance between the fiscal considerations and accessibility to underserved communities.

6.3.2 Impact to Revenue of Other Providers

The 'no change' method would continue to provide services at a level not commensurate with the services provided at the LFO campgrounds. This fee level would undercut other providers, especially private facilities, because non-resident visitors would be far more likely to choose the BLM campgrounds over those provided at the higher rate. In contrast, the selected method is close enough to the fees of other providers that fee rates would no longer be a factor influencing the users facility choice.

7 Public Outreach

7.1 Public Outreach Process

A Draft of this business was made available for public review and comment for 30 days. The LFO also conduct the following outreach efforts to notify the public of its opportunity to review and comment on the draft business plan:

• A press release to notify the public and partners of the opportunity to comment on the Draft Business Plan.

- Presented Draft Business Plan at Wyoming Office of Outdoor Recreation Collaborative meetings, ensuring at least one presentation to the Windriver Outdoor Recreation Collaborative.
- The Draft Business Plan for BLM Lander Field Office Campgrounds was posted to the website (https://www.blm.gov/programs/recreation/permits-and-fees/business-plans) for 30 days.
- A copy of the draft business plan was made available at the Lander Field Office, and press releases were posted at the three affected campgrounds.
- The LFO presented the draft Plan and proposed fee increase to the Wyoming interagency Recreation Action Team (REACT) for a formal review. The FLREA mandates that the appropriate Recreation RAC review all BLM recreation fee proposals prior to approval. BLM Wyoming has approval from the agency Director to use the REACT for this purpose.
- Comments from both the public, partners, Wyoming Office of Outdoor Recreation Collaboratives, and the REACT were considered prior to approval of any decision.

7.2 Public Involvement Summary

The BLM Lander Field Office provided a 30-day public comment period on the Business Plan. Press releases were distributed throughout local and statewide media and the business plan was posted on the BLM website during this time. In addition, the press release was posted at the three campgrounds and a copy of the business plan was available at the BLM Lander Field Office. Finally, the BLM provided the press release and business plan to the local Windriver Outdoor Recreation Collaborative which also distributed the plan across local, state, and national outlets. Table 9 and

Table 6. Agencies and Organizations Consulted	
Agencies and Organization Consulted	Method
Windriver Outdoor Recreation Collaborative	Presentations and Email Notifications
Wyoming Recreation Advisory Committee	Presentation

Table 9: Individuals Consulted

Individuals Consulted	Method
Cris Kirkpatrick	Email
Jerry York	Email and Phone
Nancy York	Email
Cody Beers	Email
Neil Otto	Email
Chris Scheibe	Email
Dusty Myrup	Email
Travis Becker	Email

Nyssa Whitford	Email
Zack Demundo	Email
Ron Kopriva	Email and Phone
Darell Scott	Email
Richard Brown	Email
Linda Jo Brown	Email
Tom Scheffer	Email
Robert Arey	Standard Mail

The BLM received a total of 15 comments, containing 10 unique themes or issues. The summary of those comments, along with the BLM's response is contained in the table 8. The Letter of Support from the Wyoming REACT is contained in Figure 6.

Line #	Comment Theme: "Example Comment"	BLM Response
1	Concern for the increase when compared to the current fee of \$6: "I think an increase of over 300 percent is a bit much"	It is important to note that the BLM Lander Field Office (LFO) hasn't raised these fees since 1992, despite an annual loss of \$42,000. In addition, the existing charge of \$6 per night is not commensurate with similar facilities in the area. For these and many other reasons, comparing the current fee to proposed fees is not helpful to addressing the BLM's need to reduce the facilities dependency on appropriated funds and avoid unfair competition with comparable facilities managed by private and governmental providers in the area.
2	Concern regarding increased impacts from displaced campground users choosing to camp on lands outside of the campgrounds: "Should you continue to raise the fee you will drive people out to the BLM land where there are no amenities. They will be running into the campground at all times of day and night on their 4- wheelers to use the camp facilities without paying, furthermore the trash in BLM lands will increase but that may be cured when their camp fire's get out of control and become brush and forest fire."	The BLM recognizes the importance of developed campgrounds for reducing the impacts from dispersed camping. We also recognize that dispersed camping is currently very popular, even with the low fee of \$6 per night at the developed sites. In addition, the BLM has no data to indicate that dispersed campers violate rules more than campers who use developed sites. For these and other reasons, the BLM finds that the potential for increased disperse camping is speculative and discounts the appeal of well-kept amenities. Finally, the BLM makes decisions regarding visitor services by assuming that users follow the rules regarding camping, trash removal, and fires.

Table 10:Comment Summary and Response

Line #	Comment Theme: "Example Comment"	BLM Response
3	Economic concerns: "But now with the cost of gas and food, economy is out of control I really think this is not the time to be pricing people out from enjoying the campgrounds."	In part, the need to raise the fees at these facilities is largely due to the increased cost of goods and services. However, the BLM LFO is responsive to this concern by crafting the proposed fee structure in a manner that provides a 50% discount to passport holders and a base fee (before added vehicles) that is \$8 below the rate needed to break-even on operation cost. Finally, the majority of BLM lands in the Lander Field Office will remain free of charge, including some facilities with amenities that meet the criteria for charging a fee.
4	Proposed fee is high relative to the amenities provided: "This seems pretty steep for nothing more than a level place to park and access to a public outhouse and a public water faucet. We are in our 80's, retired, on a fixed income, and cannot reasonably afford this."	The amenities provided at each of the campgrounds discussed in this business plan include: access roads, developed parking, law enforcement and employee patrols, potable water that meets EPA transient drinking water standards, fire rings, picnic tables, multiple toilet and trash receptacles, biweekly janitorial services, and hazard patrol and removal. The mean comparable cost for facilities (both private and public) in the region that provide similar services is \$26 per night. Finally, passports will continue to be recognized at these facilities providing a 50% discount from the fee paid by undiscounted users. As proposed, passport holders would pay \$10 per night for a campsite or \$16 less than the comparable rate.
5	"Even Louis lake is just raising their to \$10.00. They have a boat ramp, lake, and campground. I know they're not BLM, but	

Line #	Comment Theme: "Example Comment"	BLM Response
6	Options to charge less: "If more fees are needed for maintenance or materials, then raising to \$12 or so would seem to be plenty adequate.	Based on 2023 use numbers, charging \$12 per night would result in users contributing 42% of the annual operating cost and an annual operating loss to the BLM of \$30,990.
7	Justification for fee increase: "Personally, we don't know what maintenance is required or what materials are needed, since things look good the way they are and the campsites are enjoyed by the campers as they now exist. Please consider an appropriate fee increase if it is really needed, but don't get so high as the \$20 figure."	currently provided. A break-even analysis indicated that the BLM would have to charge
8	Support for raising fees: "I support raising the campground fees to \$20 per night and charging for additional vehicles and campers."	Thank you for your comment.
9	Stepped Fee Increase Option: "I understand fees have not risen in some time, but a step increase would be better. I suggest \$12, then the following year \$15, then the next year \$18, and then finally \$21 if it can be justified."	even at these campgrounds. In addition, \$26 per night would be necessary to ensure the price at LFO sites didn't create unfair competition with other providers in the area.
10	Concern for Additional Vehicle Charge: "Another big concern I have is charging for additional vehicles. I have always had to pay for another spot at full price because my things wouldn't fit. I do not see this as beneficial to the user. I did not see any definition of additional vehicle. Would that be each side by side, car, truck, etc in its' own assigned slot?"	The additional vehicle fee and higher group- site fee is a way for the BLM to provide options to users, while also grading fees by the amount of use on the site. In addition, groups wanting to keep fees down can carpool and split sites. Moreover, the additional vehicle fee will ensure fees are commensurate to the groups size. In example, a small family with 1 tent will have less demand on the site and should pay less than a large group with 2 vehicles and 2 trailers.

Line #	Comment Theme: "Example Comment"	BLM Response
11	Support of Fees in Other Areas: "Yes, please increase the fees. And add fees to the campgrounds around Lander as well. The "free" campers abuse it and ruin it for others."	At this time the BLM lands surrounding Lander (not including the developed sites discussed in this plan) do not have enough facilities to qualify as standard or expanded amenity sites under the Federal Lands Recreation Enhancement Act (FLREA). Therefore, the BLM cannot consider adding a fee here. In addition, the BLM cannot make decisions regarding other facilities not on BLM lands.

Figure 6: Wyoming REACT Letters of Support



Wyoming State Parks and Cultural Resources 2301 Central Ave. Cheyenne, WY 82001

July 23, 2024

Jared Oakleaf, Recreation Planner Lander Field Office, Bureau of Land Management 1335 W Main St. Lander, WY 82520

Re: Fee increase proposal for Lander BLM

To whom it may concern,

This letter is to provide documentation of support from the REACT team for the proposed fee increases for recreational sites under the management of the Lander Field Office of the Bureau of Land Management. The REACT Team, created through executive action, acts as Wyoming's Recreation Advisory Committee for proposed fee changes on National Forest and Bureau of Land Management lands.

On June 24, 2024, the REACT group convened in Cheyenne and heard a proposal from the Bureau of Land Managements' Lander Field Office to:

 Increase fees at Atlantic City Campground, Big Atlantic Campground, and Cottonwood Campground.

The Lander Field Office demonstrated that increased or new fees are in response to a poor balance of user generated and appropriated funds. They also presented a business plan that demonstrated their assessed camping fees are lower than others regionally, to the point of potentially undercutting private businesses. They showed how increased user generated fees will go to supporting maintenance of existing infrastructure and service contracts. The proposed fee is within, if not slightly lower, that regionally comparable parameters for the level of services provided at the campgrounds.






The REACT group has no concerns at this time regarding the fee increases proposed by the Lander BLM Field Office, but would like to invite them back to REACT on September, 23rd, 2024 at 9am to report on how public input was gathered and considered before implementation of the new fees.

Thank you,

Patrick Harrington Manager, Office of Outdoor Recreation

2301 Central Avenue - Barrett Building, 4th Floor - Cheyenne, WY 82002 - 307.777.6323 - wyorec.com Mark Gordon | Governor Dave Glenn | Acting Director Nick Neylon | Deputy Director



Wyoming State Parks and Cultural Resources 2301 Central Ave. Cheyenne, WY 82001

October 31st, 2024

Jared Oakleaf, Recreation Planner Lander Field Office, Bureau of Land Management 1335 W Main St. Lander, WY 82520

Re: Fee increase proposal for Lander BLM

To whom it may concern,

This letter is to provide documentation of support from the REACT team for the proposed fee increases for recreational sites under the management of the Lander Field Office of the Bureau of Land Management. The REACT Team, created through executive action, acts as Wyoming's Recreation Advisory Committee for proposed fee changes on National Forest and Bureau of Land Management lands.

On June 24, 2024, the REACT group convened in Cheyenne and heard a proposal from the Bureau of Land Managements' Lander Field Office to:

 Increase fees at Atlantic City Campground, Big Atlantic Campground, and Cottonwood Campground.

On September 23rd, 2024, BLM presented the findings and decision from their public comment process.

The Lander Field Office demonstrated that increased or new fees are in response to a poor balance of user generated and appropriated funds. They also presented a business plan that demonstrated their assessed camping fees are lower than others regionally, to the point of potentially undercutting private businesses. The proposed fee is within, if not slightly lower, than regionally comparable parameters for the level of services provided at the campgrounds.

2301 Central Avenue • Barrett Building, 4th Floor • Cheyenne, WY 82002 • 307.777.6323 • wyorec.com

Mark Gordon | Governor Dave Glenn | Acting Director Nick Neylon | Deputy Director





The REACT group has no concerns at this time regarding the fee increases proposed by the Lander BLM Field Office, including the decision to not adjust the fee proposal after public comment,

Thank you,

Patrick Harrington Manager, Office of Outdoor Recreation

2301 Central Avenue • Barrett Building, 4th Floor • Cheyenne, WY 82002 • 307.777.6323 • wyores.com

