# PROSPECTUS

Sale Date: May 19, 2020 SBA SET-ASIDE

# (2) Roseburg Sale No.: <u>2020.0005</u> Douglas County, Oregon: <u>O&C</u> : Oral Auction

Sale Name: <u>Horse Play</u> Bid Deposit Required: <u>\$145,000.00</u>

All timber designated for cutting on:

NE¼, NW¼, SW¼, SW¼SE¼

Sec. 25 T. 31 S., R. 6 W., Willamette Meridian

Approx. Number Merch. Trees	Est. Vol. MBF 32' Log	Species	Est. Vol. MBF 16' Log	Appraised Price Per MBF		Est. Volume Times Appraised Price
22,857	7,588	Douglas-fir	9,174	\$154.30		\$1,415,548.20
447	112	Grand Fir	138	\$74.00		\$10,212.00
780	74	Incense-cedar	97	\$224.40		\$21,766.80
389	39	Ponderosa Pine	51	\$25.00	*	\$1,275.00
20	14	Sugar Pine	17	\$27.20	*	\$462.40
131	10	Western Hemlock	13	\$52.60		\$683.80
24,624	7,837		9,490			\$1,449,948.20

# \* Minimum Stumpage values were used to compute the Appraised Price/MBF (10% of Pond Value)

SEALED BIDS WILL BE RECEIVED BY THE DISTRICT MANAGER, OR DESIGNATED REPRESENTATIVE BY MAIL ONLY. MAIL SEALED BIDS TO THE BUREAU OF LAND MANAGEMENT ROSEBURG DISTRICT OFFICE, 777 NW GARDEN VALLY BLVD., ROSEBURG, OREGON 97471. SEALED BIDS MUST BE RECEIVED ON OR BEFORE TUESDAY, MAY 19, 2020. SEALED BIDS SHOULD BE CLEARLY MARKED, "ATTN: SEALED BID HORSE PLAY TIMBER SALE".

SEALED BIDS WILL BE OPENED AND HIGH BIDDER WILL BE NOTIFIED BY EMAIL BY 4:30 PM PST. ON WEDNESDAY, MAY 20, 2020.

BIDDERS MUST SUBMIT A WRITTEN BID ON FORM 5440-9 ON A PRICE PER MBF AT A MINIMUM BID INCREMENT OF \$0.01 ON THE DOUGLAS-FIR SPECIES ONLY. THE BID MUST NOT BE LESS THAN THE APPRAISED PRICE OF \$154.30/MBF. ALL OTHER SPECIES WILL BE SOLD AND AT THE APPRAISED PRICE PER UNIT (MBF).

<u>THE VOLUMES LISTED</u> herein are estimates only, based on 16-foot taper breaks, which must be taken into consideration if comparisons are made with volume predictions based on other standards. The volumes based on 32-foot taper breaks are shown for comparison purposes. No sale shall be made for less than the total purchase price, without regard to the amount bid per unit, even though quantity of timber actually cut or removed or designated for taking is more or less than the estimated volume or quantity so listed.

<u>APPRAISED PRICES</u> are determined by analytical appraisal methods unless otherwise noted on individual timber sale notices.

# LOG EXPORT AND SUBSTITUTION RESTRICTIONS:

All timber sales, including timber from Federal rights-of-way, shall be subject to the restrictions relating to the export and substitution of unprocessed timber from the United States in accordance with P.L. 94-165 and 43 CFR 5400 and 5424 as amended.

Excepting Port-Orford-cedar, all timber offered for sale hereunder is restricted from export from the United States in the form of unprocessed timber and is prohibited from being used as a substitute for exported private timber.

## **CRUISE INFORMATION:**

For the un-managed portions of Harvest Areas 1 & 3: the Douglas-fir up to 42 inches D.B.H.O.B. have been cruised using the 3P system to select sample trees. For the remaining units: The Douglas-fir up to 32 inches D.B.H.O.B. have been cruised using the 3P system to select sample trees. Over the entire sale the Incense-cedar up to 32 inches D.B.H.O.B. have been cruised using the 3P system to select sample trees. The sample trees have been 100% cruised and their volume computed on corresponding form class tables for estimating volume in 16-foot lengths. This volume is then applied to corresponding stem tallies and expanded to a total sale volume. A map showing the location of these sample trees is available at the Roseburg District Office. The volume of the Grand Fir, Ponderosa Pine, Sugar Pine and Western Hemlock in the sale have been determined by individual tree measurements using a 100% cruise.

With respect to merchantable trees of all species: the average tree is 18.0 inches D.B.H.O.B., the average log contains 95 bd. ft., the total gross volume is approximately 11,132 MBF and 85% recovery is expected.

## CUTTING AREA:

An area of approximately 226 acres in Harvest Areas 1, 2 and 3 will be regeneration harvested, 19 Acres will be thinned in Harvest Area 1 and 2 acres of road right-of-way will be clear cut.

#### TIMBER ACREAGE:

Area 1: 175 AcresArea 3: 59 AcresArea 2: 11 AcresR/W: 2 Acres

#### ACCESS:

Access to the sale area is provided by Government, County, and privately controlled roads. A road use fee of \$477.15 will be required to be paid to Roseburg Resources Co. A road use fee of \$17,865.10 will be required to be paid to Silver Butte Timber Company.

## DIRECTIONS TO SALE AREA:

From Roseburg, proceed South on I-5 approximately 25.4 miles to Exit 98 Canyonville. Then:

Harvest Area 1, 2, and 3: proceed West on 1<sup>st</sup> St/Canyonville-Riddle Rd. (County Road 21) approximately 5.0 miles, turn left onto Shoestring Road for approximately (County Road 44) 2.3 miles, turn left onto the 30-6-35.0. Refer to timber sale Exhibits A and D for further details to Contract Area.

#### ROAD MAINTENANCE:

Rockwear fees of \$29,928.86 will be required to be paid to the BLM.

## ROAD CONSTRUCTION:

Estimates include the following: construct 29+80 stations, renovate 578+25 stations of road. Approximately 114 Net MBF is to be cut and removed in association with road renovation, daylighting; this timber volume will be included on the Exhibit B of the contract but no acres have been attributed to the road renovation. Additional information is available in the Exhibits C & D of the Timber Sale Contract.

<u>DURATION OF CONTRACT</u> will be 36 months for cutting and removal of timber. The contract contains SPECIAL PROVISIONS regarding: logging; road construction, renovation, maintenance, and use; environmental protection; fire prevention; slash disposal; safety; and log exports. Log scaling may be required under the terms of this contract.

# NOTES:

- 1. A revised Special Provision has been added to the contract which enables the Contracting Officer to suspend the contract to facilitate protection of certain plant or animal species, and/or to modify or terminate the contract when necessary to: (1) Comply with the Endangered Species Act or to prevent incidental take of northern spotted owls in accordance with management direction in the Record of Decision (ROD) and Resource Management Plan (RMP), or; (2) Comply with a court order, or; (3) Protect species which were identified for protection in accordance with management direction established in the ROD and RMP.
- 2. Seasonal restrictions on operations apply to this sale regarding road work, falling, bucking, yarding, loading, hauling, sub-soiling, machine piling and burning. Refer to Sections, 42(A)(7)(b), 42(A)(8)(b), 42(A)(12), 42(A)(13), 42(B)(2), 42(C)(3)(c), 42(C)(4)(d), 42(F)(1)(f)(6) and Exhibit A for details. A Seasonal Restriction Matrix is included with this prospectus to serve as a guide in planning and scheduling operations for each Harvest Area.
- 3. License agreements with SILVER BUTTE TIMBER CO. and ROSEBURG RESOURCES CO. are required. The terms and conditions of the license agreement are available for inspection at the Roseburg District Office.
- 4. This contract contains both regeneration and thinning harvest areas. Refer to Exhibit A to see which areas are scheduled for thinning or regeneration harvest.
- 5. For the thinning harvest area, this contract contains provisions for the sale and removal of additional timber necessary to facilitate safe and efficient Purchaser operations. It is estimated that approximately 13 MBF of such additional timber would be removed under the contract, but is not included in the advertised sale volume.
- 6. Slash disposal requirements consist of the following: machine piling, covering and burning slash and debris within a fifty (50) foot radius of landings (approximately 105 landings) and 11 Acres of Machine piling in Harvest Area 2. The Purchaser will have the option to assist in burning or to make a contribution to the Bureau of Land Management in lieu thereof. Refer to Sections 42(F) and 42(G)(1) for details.
- 7. Purchaser shall, upon completion of logging operations, perform subsoiling operations on approximately forty-one hundredths (0.41) miles of landings, and main skid trails, and associated compacted areas such as turnouts, truck turnarounds and log decking areas as designated by the Authorized Officer. Refer to Section 42(C)(4).
- 8. In all Harvest Areas reserve trees are marked with pink paint. Old orange paint is to be disregarded in all Harvest Areas.

THIS IS A SALE PROSPECTUS ONLY. ATTACHMENTS MAY NOT INCLUDE ALL EXHIBITS REFERRED TO IN THE CONTRACT PROVISIONS. THE COMPLETE CONTRACT, INCLUDING ALL EXHIBITS, IS AVAILABLE FOR INSPECTION AT THE ROSEBURG DISTRICT OFFICE.

<u>Section 41.</u> TIMBER RESERVED FROM CUTTING -The following timber in the Contract Area is hereby reserved from cutting and removal under the terms of this contract and is retained as the property of the Government.

- (a) All timber on the Reserve Areas as shown on Exhibit A, except trees marked for cutting heretofore by the Government with blue paint above and below stump height along Roads 31-6-24.0, 31-6-25.1 and 31-6-26.0 in the vicinity of Harvest Area 1.
- (b) All retention trees marked with <u>pink</u> paint dots and bands above and below stump height within Harvest Areas, and all <u>pink</u> painted and posted trees which are on or mark the boundaries of the Reserve Areas.

<u>Section 42</u>. The Purchaser shall comply with the special provisions which are attached hereto and made apart hereof, unless otherwise authorized in writing by the Authorized Officer.

## Section 42(A) Logging:

- (1) Before beginning operations on the Contract Area for the first time or after a shutdown of ten (10) or more days, the Purchaser shall notify the Authorized Officer in writing of the day they plan to begin operations. The Purchaser shall also notify the Authorized Officer in writing if they intend to cease operations for any period of ten (10) or more days.
- (2) Prior to the commencement of operations, the Purchaser shall obtain from the Authorized Officer written approval of a written operations and logging plan commensurate with the terms and conditions of the contract which shall include measures needed to assure protection of the environment and watershed. A pre-work conference between the Purchaser's authorized representative and the Authorized Officer must be held at a location designated by the Authorized Officer before the logging plan will be approved. All logging shall be done in accordance with the plan developed by this provision.
- (3) In the Harvest Areas shown on Exhibit A, all trees designated for cutting which are within one hundred (100) feet of the Reserve Areas shall be felled and yarded away from these areas.
- (4) No cable yarding, ground based yarding, or log loading is permitted in or through the Reserve Areas as shown on Exhibit A, unless otherwise approved by the Authorized Officer.
- (5) In the <u>Thinning Harvest Areas</u> shown on Exhibit A, all trees designated for cutting shall be manually felled, limbed and cut into log lengths not to exceed forty-two (42) feet before being yarded, unless otherwise approved by the Authorized Officer.
- (6) In the Thinning portion of Harvest Area 1, designated for cable yarding as shown on Exhibit A (approximately 19 acres):
  - (a) Yarding shall be done with a cable skyline system utilizing a mechanical slack-pulling carriage capable of maintaining a fixed position on the skyline while lateral yarding and having a lateral capability of seventy-five (75) feet. The carriage must not move during in-haul. The cable yarder shall have a maximum tower height of fifty (50) feet and a maximum of two hundred fifty (250) horsepower. The system shall have the capability to yard in multi-span configuration.
  - (b) Wherever possible, cable yarding corridors shall be perpendicular to hill-slope contour lines, parallel to each other and spaced at least one hundred fifty (150) feet apart to minimize damage to reserve trees.
  - (c) Cable yarding of logs shall be done under the canopy and with one end suspended. Lift trees and/or intermediate support trees shall be employed where necessary to meet this requirement. All logs shall be yarded away from or parallel to streams as shown on Exhibit A.

- (d) Prior to attaching any logging equipment to a reserve tree, the Purchaser shall obtain written approval from the Authorized Officer and shall take precautions to protect the tree from damage as directed in writing by the Authorized Officer.
- (7) In the <u>Regeneration Harvest Areas</u> shown on Exhibit A, all trees designated for cutting shall be manually felled, unless otherwise approved by the Authorized Officer. Regeneration Harvest Areas 2 and 3 and portions of Regeneration Harvest Area 1 may be felled mechanically using a feller-processor or feller-buncher with the approval of the Authorized Officer and in accordance with the following specifications:
  - (a) Mechanized felling operations shall generally be limited to slopes of thirty-five (35) percent or less.
  - (b) Mechanized felling operations are subject to seasonal operating restrictions as described in Section 42(A)(8)(b) of this contract.
  - (c) The feller-processor or feller-buncher shall be approved by the Authorized Officer prior to the start of mechanized felling operations. Only purpose-built carriers with boommounted felling heads may be approved. The purpose-built carrier may be of the articulated, rubber-tired design or the zero tail swing, leveling, track-mounted design.
- (8) In Regeneration Harvest Area 2 designated for ground-based yarding as shown on Exhibit A (approximately 11 acres):
  - (a) Ground-based yarding operations shall generally be limited to slopes of thirty-five (35) percent or less, and existing skid trails shall be utilized to the greatest extent possible.
  - (b) No ground-based yarding shall be permitted between October 15 of one calendar year and July 15 of the following calendar year, both days inclusive, or other periods of unseasonably wet weather and soil moisture conditions, unless otherwise approved by the Authorized Officer.
  - (c) A rubber-tired or track-mounted skidder may be used in accordance with the following specifications:
    - (1) The skidder shall be approved by the Authorized Officer prior to ground-based yarding operations.
    - (2) Yarding shall be done with one end of the log suspended.
    - (3) The skidder shall be restricted to designated skid trails. Skid trails shall be clearly identified on the ground, fourteen (14) feet or less in width and spaced at least one hundred fifty (150) feet apart. Designated skid trails, whether existing or newly proposed, shall be approved by the Authorized Officer prior to the felling of timber.

- (d) A track-mounted log loader, or shovel yarding system, may be used in accordance with the following specifications:
  - (1) The track-mounted log loader shall be approved by the Authorized Officer prior to ground-based yarding operations.
  - (2) The track-mounted log loader shall be restricted to designated skid trails and shall utilize the swing yarding method to the greatest extent practicable. The designated skid trail network shall minimize both the amount of ground covered by the tractor treads and the number of passes over any single spot on the ground. Designated skid trails, whether existing or newly proposed, shall be approved by the Authorized Officer prior to the felling of timber.
  - (3) The track-mounted log loader shall be required to place logging slash in front of the machine's tracks prior to traveling designated skid trails in order to reduce soil compaction.
- (e) A cut-to-length system may be used in accordance with the following specifications:
  - (1) The harvester shall be required to cut off limbs and tops in front of the machine's tracks in order to reduce the potential for soil compaction. The harvester must have a lateral reach of twenty (20) feet or more, and the machine's lateral reach must be utilized as much as possible.
  - (2) The forwarder shall operate only on designated skid trails approved by the Authorized Officer. Forwarder trails shall be located on existing skid trails and/or the slash-covered areas traversed by the harvester. Forwarder trails shall be perpendicular to hill-slope contour lines as much as possible. Forwarder trails shall be located such that there are two harvester trails between forwarder trails, resulting in a spacing of at least one hundred (100) feet between forwarder trails.
  - (3) Logs that are too large for the harvester/forwarder operation may be yarded with a rubber-tired or track-mounted skidder, or a track-mounted log loader approved by the Authorized Officer, and as directed by the Authorized Officer. The skidder shall operate on designated skid trails approved by the Authorized Officer.
- (9) In Regeneration Harvest Areas 1 and 3 designated for cable yarding as shown on Exhibit A (approximately 215 acres):
  - (a) All trees designated for cutting shall be manually felled, and yarded with limbs attached to the bole and the top attached to the top log, unless otherwise directed by the Authorized Officer.
  - (b) Yarding shall be done with a cable skyline system utilizing a mechanical slack-pulling carriage capable of maintaining a fixed position on the skyline while lateral yarding and

having a lateral capability of seventy five (75) feet. The carriage must not move during in-haul. The system shall have the capability to yard in multi-span configuration.

- (c) The leading end of all logs shall be suspended free of the ground during yarding. Lift trees and/or intermediate support trees shall be employed where necessary to meet this requirement.
- (d) Prior to attaching any logging equipment to a reserve tree, the Purchaser shall obtain written approval from the Authorized Officer and shall take precautions to protect the tree from damage as directed in writing by the Authorized Officer.
- (10) Before cutting and removing any trees necessary to facilitate logging in the Harvest Areas shown on Exhibit A, the Purchaser shall identify the location of the skid trails, cable yarding corridors, and tailhold, tieback, guyline, lift, intermediate support, and danger trees on the ground in a manner approved by the Authorized Officer at the pre-work conference and documented in the logging plan. Said Purchaser identification of trees to be cut and removed does not constitute authority to proceed with cutting and removal. In addition, before proceeding with cutting the following conditions must be met:
  - (a) All skid trails and/or cable yarding corridors upon which timber is identified by the Purchaser to be cut and removed in accordance with this special provision must be necessary for the safe and expeditious removal of timber sold under this contract and shall be limited to the minimum width necessary for yarding of logs with a minimum of damage to reserve trees, however, unless otherwise approved in writing by the Authorized Officer, the width of skid trails shall be limited to fourteen (14) feet and cable yarding corridors shall be limited to twenty (20) feet.
  - (b) The Purchaser may immediately cut and remove additional timber to clear skid trails and cable yarding corridors; and provide tailhold, tieback, guyline, lift and intermediate support trees; and to clear danger trees when the trees have been marked with blue paint above and below stump height by the Authorized Officer and thereby approved for cutting and removal by the Authorized Officer. The volume of the timber to be sold will be determined by the Authorized Officer in accordance with Bureau of Land Management prescribed procedures. No timber may be cut or removed under terms of this provision unless sufficient installment payments have been made in accordance with Section 3(b) of the contract or sufficient bonding has been provided in accordance with Section 3(f) of the contract.
  - (c) The Purchaser agrees that sale of this additional timber shall be accomplished by a unilateral modification of the contract executed by the Contracting Officer and that such timber shall be sold at the unit prices shown in Exhibit B of this contract unless: the value of the timber must be reappraised subject to the terms for contract extension set forth in Section 9 of the contract; or the Authorized Officer determines that trees otherwise reserved in Section 41 of the contract or any tree that exceeds forty-two (42) inches diameter at breast height shall be appraised and sold by bilateral modification of the contract at current fair market value in accordance with Section 8 of the contract.

- (d) This authorization for the Purchaser to cut and remove additional timber prior to the execution of a modification may be withdrawn by the Contracting Officer if the Authorized Officer determines that the Purchaser has cut and removed any tree not previously marked and approved for cutting by the Authorized Officer, which under Section 10 of the contract constitutes a violation of the contract and under Section 13 of the contract may constitute a trespass rendering the Purchaser liable for damages under applicable law.
- (e) If authorization is withdrawn, the Contracting Officer shall issue a written notice to the Purchaser that the sale of additional timber under this special provision is no longer approved. In this case, the Purchaser shall inform the Authorized Officer at least one (1) working day prior to the need for cutting and removing any additional timber, and execute a bilateral modification prior to cutting for such additional approved timber at the unit prices shown in Exhibit B of the contract or in accordance with Section 8 or Section 9 of the contract as determined by the Authorized Officer in accordance with this provision. The Contracting Officer may issue a written order to the Purchaser to suspend, delay, or interrupt any or all contract work for the period of time deemed necessary and appropriate for the Government to safely measure and mark additional timber.
- (f) The Government may reserve trees previously designated for cutting and removal by applying pink reserve paint as replacements for additional trees cut and removed for skid trails and/or cable yarding corridors when the Authorized Officer determines such reservation is necessary to maintain stand densities consistent with objectives set forth in the management prescription(s). This may include the replacement of trees damaged by storm events, or insects or disease. The volume of this timber to be reserved will be determined by the Authorized Officer in accordance with Bureau of Land Management prescribed procedures and the value shall be based on the unit prices shown in Exhibit B of the contract. The Purchaser agrees that the Total Purchase Price shall be reduced accordingly through a unilateral modification to the contract executed by the Contracting Officer.
- (11) In accordance with the requirements of Section 8 of the contract it has been determined that it is in the best interest of the Government and within the provisions of 43 CFR 5402.0-6 to sell additional timber located in the Contract Area which is obstructing needed cable yarding corridors, hazardous to workers, needed for guyline, tail hold or tieback trees, and/or severely damaged from the normal conduct of felling or yarding operations to meet all applicable safety laws, codes or regulations. This timber must be cut or removed so that the Purchaser can continue active falling and yarding operations. The Purchaser is, therefore, authorized to cut and remove such additional timber in accordance with the provisions of Section 8 of the contract: provided, however, that:
  - (a) Trees forty-two (42) inches and greater, trees reserved for the tree improvement program and trees reserved for the wildlife habitat objectives under section 41 of the contract are not included in the authorization.

- (b) The Purchaser shall identify each tree sold and cut in accordance with the provision by marking the cut surface of the stump and the bottom log immediately after falling with high visibility red paint. The stump shall be marked by flagging the location of the stump with plastic fluorescent pink ribbon hung within five (5) feet of the stump at eye level so that the stump can be visually located from a distance of not less than one hundred (100) feet.
- (c) The volume and price for such timber shall be determined by the Authorized Officer in accordance with Bureau of Land Management prescribed procedures and paid for by the Purchaser in accordance with Section 3(b) or 3(f) of the contract as required by Section 8 of the contract.
- (d) No timber may be cut or removed under the terms of this provision if all contract payments required by Section 3(b) or 3(f) of the contract have been made.
- (e) The permission to cut and remove additional timber contained in this provision may be withdrawn by the Contracting Officer if the Authorized Officer determines that the Purchaser:
  - (1) Failed to properly mark any stump with high visibility paint.
  - (2) Failed to identify the location of any stump.
  - (3) Cut any tree that was reserved for tree improvement and/or wildlife habitat.
  - (4) Cut any tree in or adjacent to cable yarding corridors that was not necessary to facilitate cable yarding.
  - (5) Cut any reserve tree in or adjacent to skid trails that was not necessary to facilitate ground based yarding.
  - (6) Failed to properly segregate any pulled-over tree that was yarded to the landing.
  - (7) Cut any reserve tree that was not severely damaged (as defined during the prework conference) from felling and yarding operations.
  - (8) Cut more than the minimum number of trees necessary to properly serve as guyline anchor stumps.
  - (9) Cut or topped more than the minimum number of trees necessary to properly serve as tail hold trees.
  - (10) Cut more than the minimum number of trees necessary to properly serve as tiebacks for topped tail hold trees.
  - (11) Failed to maintain accurate and current (no more than twenty-four [24] hours old) documentation of additional timber cut and removed.

If the permission to cut and remove additional timber provision is withdrawn, the Authorized Officer shall deliver to the Purchaser a written notice that additional sale of timber under this special provision is no longer approved.

If the permission to cut and remove additional timber provision is withdrawn, the Purchaser shall inform the Authorized Officer at least two (2) working days prior to the need for cutting and yarding any guyline tree, tailhold tree, tie-back tree, danger tree, corridor tree, pulled over tree, and severely damaged tree. All sales of additional timber shall comply with Section 8 of the contract. The Contracting Officer may order the Purchaser, in writing, to suspend, delay, or

interrupt all or any part of the work of this contract for the period of time that the Contracting Officer determines appropriate for the Government to safely measure and mark additional timber.

All cable yarding corridors and/or ground based equipment skid trails upon which timber may be cut and removed in accordance with this special provision must be needed for the removal of timber sold under this contract and shall be limited to the narrowest width necessary for the yarding of logs with minimum damage to reserved trees.

The Purchaser shall be liable for damages in accordance with Section 13 of the contract for any reserved timber cut or removed in violation of the terms of this special provision.

- (12) Except for right-of-way logging, no falling or yarding shall be conducted in the thinning portion of <u>Harvest Area 1</u>, as shown on Exhibit A between April 15 and July 15 (bark slip period), both days inclusive, unless otherwise approved by the Authorized Officer.
- (13) No logging activity or log hauling shall be conducted on unsurfaced roads between October 15 of one calendar year and May 15 of the following calendar year (wet season), both days inclusive, unless otherwise approved by the Authorized Officer.
- (14) For a distance of fifty (50) feet from the perimeter of each landing designated by the Authorized Officer, all logs more than eight (8) inches in diameter at the large end and longer than eight (8) feet in length shall be decked or windrowed at the location designated by the Authorized Officer, except logs sold and removed from the Contract Area. If a log or piece of log meeting or exceeding the above specifications is bucked and left in place, all portions of that log shall be yarded and decked at the above described location.

# Section 42(B) Road Construction, Maintenance & Use:

- (1) Purchaser shall construct and renovate as shown on Exhibits A and C, all roads in strict accordance with the plans and specifications shown on Exhibit C, which is attached hereto and made a part hereof. Any required construction, renovation, or improvement of structures and roads shall be completed and accepted, in accordance with Section 18, prior to the removal of any timber, except right-of-way timber, over that road.
- (2) No road construction or renovation shall be conducted between October 15 of one calendar year and May 15 of the following calendar year, both days inclusive, or other periods of unseasonably wet weather and soil moisture conditions, unless otherwise approved by the Authorized Officer.
- (3) The Purchaser is authorized to use the roads listed and shown on Exhibit D which are under the jurisdiction of the Bureau of Land Management for the removal of Government timber sold under the terms of this contract provided that the Purchaser pay the required maintenance and rockwear obligations described in Section 42(B)(4). Any road listed on Exhibit D and requiring improvement or renovation in Exhibit C of this contract shall be maintained by the Purchaser until receiving written acceptance of the construction or renovation from the Authorized Officer.

The Purchaser shall pay current Bureau of Land Management maintenance and rockwear fees for the sale of additional timber under modification to the contract.

- (4) The Purchaser shall pay the Government a rockwear obligation in the amount of Twenty-nine Thousand nine hundred and twenty-eight and 86/100 dollars (\$29,928.86) for the transportation of timber included in the contract price over roads listed on the Exhibit D. The above road rockwear amount is for use of Eight (8.0) miles of road or less. Unless the total rockwear amount is paid prior to commencement of operations on the Contract Area, payments shall be made in installments of not less than Five Hundred and 00/100 dollars (\$500.00) payable in the same manner as and together with payments required in Section 3 of this contract.
- (5) The Purchaser shall perform any required road repair and maintenance work on roads used by them, under the terms of Exhibit D of this contract.
- (6) The Purchaser also agrees that if they elect to use any other private road which is the subject of a right-of-way agreement with the Government for the removal of Government timber sold under the terms of this contract, the Purchaser shall request and agree to the modification of this contract to provide for such use and for allowances for amortization of the Government's share of the capital investment of any such road.

# IF OTHER THAN ROSEBURG RESOURCES CO. PURCHASES:

- (7) In the use of Road 31-6-25.0 Segment B (Base) and 31-6-36.0 Segment A (Por), the Purchaser shall comply with the conditions, including but not limited to those set out below, of the Right-of-Way and Road Use Agreement No. R-851, dated July 13, 1967, between the United States of America and Roseburg Resources Co., Oregon, available for inspection at the Bureau of Land Management, Roseburg District Office, 777 N.W. Garden Valley Blvd., Roseburg, Oregon 97471. These conditions include:
  - (a) Prior to the use of said roads, the Purchaser shall furnish the Authorized Officer a copy of the executed license agreement.
  - (b) Payment of a road use obligation in the amount of Four hundred seventy-seven and 15/100 dollars (\$477.15).
  - (c) Payment for right-of-way timber from the renovation of Road 31-6-36.0 Segment B, approximately 7.3 MBF, located in NW¼NW¼ Section 36, T. 31 S., R. 6 W., W.M., prior to cutting as follows:

Number of Trees	Species	Estimated Volume (MBF)	Appraised Price per MBF*	Value
154	Douglas-fir	7.0	\$167.20	\$1,170.40
1	Western Hemlock	0.2	\$123.30	\$24.66
1	Incense-cedar	.1	\$303.40	\$30.34
168	Totals	7.3		\$1,225.40

\* These figures will not be available until after the timber sale.

(d) Default by the Purchaser of said Right-of-Way and Road Use Agreement, or any License Agreement executed pursuant thereto, for failure to pay appropriate road use fees shall be considered a violation of this contract. The amount of unpaid fees shall be considered as the amount of damage suffered by the Government as a result of the violation of this provision.

# IF ROSEBURG RESOURCES CO. PURCHASES:

(8) In accordance with 43 CFR 2812.6-2(a)(5), the following allowances have been made for amortization on capital investment of the roads covered by Road Agreement No. R-851 with the Purchaser; Four-hundred seventy-seven and 15/100 dollars (\$477.15) for Road 31-6-25.0 Segment B (base) and Road 31-6-36.0 Segment A (Por). It is understood that the purchase price stated in Sec. 2 of this contract is the net price and no deductions will be made from the purchase price because of such allowances.

# IF OTHER THAN SILVER BUTTE TIMBER CO. PURCHASES:

- (9) In the use of Roads 30-6-35.0 Segments A, A1 (base), A2, B, D1 and D2 (base), Road 31-6-24.0 Segment B (por) (base), Road 31-6-25.0 Segment A (Base) and Road 31-6-26.0 Segment A, the Purchaser shall comply with the conditions, including but not limited to those set out below, of the Right-of-Way and Road Use Agreement No. R-824, dated December 20, 1966, between the United States of America and Silver Butte Timber Co., available for inspection at the Bureau of Land Management, Roseburg District Office, 777 N.W. Garden Valley Blvd., Roseburg, Oregon 97471. These conditions include:
  - (a) Prior to the use of said roads, the Purchaser shall furnish the Authorized Officer a copy of the executed license agreement.
  - (b) Payment of a road use obligation in the amount of Seventeen thousand eight hundred and sixty-five and 10/100 dollars (\$17,865.10).
  - (c) Payment for right-of-way timber from the yarding wedge on Road 31-6-35.0, approximately 0.3 MBF, located in E½SE¼ Section 26, T. 31 S., R. 6 W., W.M., prior to cutting as follows:

Number of Trees	Species	Estimated Volume (MBF)	Appraised Price per MBF*	Value
2	Douglas-fir	0.3	\$303.40	\$91.02
2	Totals	0.3		\$91.02
				+

\* These figures will not be available until after the timber sale.

(d) Default by the Purchaser of said Right-of-Way and Road Use Agreement, or any License Agreement executed pursuant thereto, for failure to pay appropriate road use fees shall be considered a violation of this contract. The amount of unpaid fees shall be considered as the amount of damage suffered by the Government as a result of the violation of this provision.

# IF SILVER BUTTE TIMBER CO. PURCHASES

(10) In accordance with 43 CFR 2812.6-2(a)(5), the following allowances have been made for amortization on capital investment of the roads covered by Road Agreement No. R-824 with the Purchaser; Seventeen thousand eight hundred and sixty-five and 10/100 dollars (\$17,865.10) for Road 30-6-35.0 Segments A, A (base), A2, B, D1 and D2 (base), Road 31-6-24.0 Segment B (por)(base), Road 31-6-25.0 Segment A (base) and Road 31-6-26.0 Segment A. It is understood that the purchase price stated in Sec. 2 of this contract is the net price and no deductions will be made from the purchase price because of such allowances.

#### Section 42(C) Environmental Protection:

- (1) In addition to the requirements set forth in Section 26 of this contract, the Purchaser shall clean road surfaces, cut banks, landings, ditch lines and culverts of all debris created by logging operations.
- (2) In addition to the requirements set forth in Section 26 of this contract, the Purchaser shall steam clean or pressure wash all logging and road building equipment, except logging trucks, prior to initial move-in, to minimize the likelihood of spreading noxious weeds and non-native plant species to the Contract Area. Equipment washing shall occur at a location approved by the Authorized Officer. Equipment will be visually inspected by the Authorized Officer prior to use. Any logging or road building equipment removed from the Contract Area during the duration of the contract must be steam cleaned or pressure washed before it is returned to the Contract Area. Cleaning shall be defined as removal of all dirt, grease, plant parts and material that may carry noxious weed seeds.
- (3) In addition to the requirements set forth in Section 26 of this contract, the Purchaser shall winterize all native surfaced roads used under Section 42(B)(1) or any portion thereof, in accordance with the plans and specifications shown on Exhibit D, and in accordance with the following stipulations:
  - (a) The Purchaser intends to use the native surfaced roads or portions thereof for more than a single operating season; or, circumstances require that the roads or portions thereof overwinter before decommissioning.
  - (b) Winterizing shall consist of water-barring, blocking and mulching to the satisfaction of the Authorized Officer.
  - (c) Winterizing shall take place prior to the end of the operating season as described in Section 42(B)(2) of this contract, or as directed by the Authorized Officer.
- (4) In addition to the requirements set forth in Section 26 of this contract, the Purchaser shall, upon completion of logging operations, perform subsoiling operations on approximately forty-one hundredths (0.41) miles of landings, and main skid trails, and associated compacted areas such as turnouts, truck turnarounds and log decking areas as designated by the Authorized Officer and in accordance with the following stipulations:

- (a) All subsoiling equipment shall be inspected and approved by the Authorized Officer before subsoiling begins.
- (b) The compacted surfaces shall be subsoiled (broken up, loosened, and de-compacted) using excavator attachments, log loader tongs or other approved equipment.
- (c) Slash and other organic debris and some topsoil will be spread over the subsoiled surface to cover at least fifty (50) percent of the subsoiled area, where levels of this material are available. Waterbars shall be constructed concurrently with subsoiling operations on grades steeper than ten (10) percent, as directed by the Authorized Officer.
- (d) Subsoiling shall occur during the same dry season as ground-based harvesting as described in Section 42(A)(8)(b), unless otherwise approved by the Authorized Officer.
- (e) Subsoiling shall be completed to a minimum depth of eighteen (18) inches below the ground surface, unless otherwise approved by the Authorized Officer.
- (f) Treated areas shall span the total width of compaction, as identified by the Authorized Officer. At least eighty (80) percent of the compacted soil profile shall be shattered. No more than fifty (50) percent of the treated soil shall have clods greater than two (2) inches in diameter, unless otherwise approved by the Authorized Officer.
- (g) Subsoiling shall not occur within a five foot radius of the boles of residual trees where major roots can be cut, mangled or pulled, unless otherwise directed by the Authorized Officer.
- (h) Equipment shall not be allowed to operate on slopes in excess of thirty-five (35) percent or to cross streams or drainages unless approved by the Authorized Officer.
- (5) The Purchaser shall immediately discontinue specified construction or timber harvesting operations upon written notice from the Contracting Officer that:
  - (a) Threatened or endangered plants or animals protected under the Endangered Species Act of 1973, as amended, may be affected by the operation, and a determination is made that consultation or reinitiation of consultation is required concerning the species prior to continuing operation, or;
  - (b) When, in order to comply with the Endangered Species Act, or to prevent incidental take of northern spotted owls in accordance with management direction in the Record of Decision (ROD) and Resource Management Plan (RMP), the Contracting Officer determines it may be necessary to modify or terminate the contract, or;
  - (c) Federal proposed, federal candidate, Bureau sensitive or State listed species protected under BLM Manual 6840 - Special Status Species Management - have been identified, and a determination is made that continued operations would affect the species or its habitat, or;

- (d) When, in order to comply with a court order, which enjoins operations on the sale or otherwise requires the Bureau of Land Management to suspend operations, or;
- (e) When, in order to comply with a court order which enjoins operations on the sale or otherwise requires the Bureau of Land Management to suspend operations, or;
- (f) When, in order to comply with a court order, the Contracting Officer determines it may be necessary to modify or terminate the contract, or;
- (g) Species have been discovered which were identified for protection in accordance with management direction established in the ROD and RMP, the Contracting Officer determines that continued operations would affect the species or its habitat, or;
- (h) When, in order to protect species which were identified for protection in accordance with management direction established in the ROD and RMP, the Contracting Officer determines it may be necessary to modify or terminate the contract.

Those operations necessary for a safe removal of personnel and equipment from the Contract Area and those directed by the Contracting Officer which are required in order to leave the Contract Area in an acceptable condition will be permitted. Discontinued operations may be resumed upon receipt of written instructions and authorization by the Contracting Officer.

During any period of suspension, the Purchaser may withdraw performance and payment bond coverage aside from that deemed necessary by the Authorized Officer to secure cut and/or removed timber for which the Bureau of Land Management has not received payment, and/or unfulfilled contract requirements associated with harvest operations that have already occurred and associated post-harvest requirements.

In the event of a suspension period or a combination of suspension periods that exceed a total of thirty (30) days, the First Installment held on deposit may be temporarily reduced upon the written request of the Purchaser. For the period of suspension extending beyond thirty (30) days, the First Installment on deposit may be reduced to five (5) percent of the First Installment amount listed in Section 3(b) of the contract. Any First Installment amount temporarily reduced may be refunded or transferred to another BLM contract at the request of the Purchaser. However, if the Purchaser has outstanding debt owing the United States, the Contracting Officer must first apply the amount of First Installment that could be refunded to the debt owed in accordance with the Debt Collection Improvement Act, as amended (31 USC 3710, *et seq.*). Upon Purchaser's receipt of a bill for collection and written notice from the Contracting Officer lifting the suspension, the Purchaser shall restore the First Installment to the full amount shown in Section 3(b) of the contract. The Purchaser shall not resume contract operations until the First Installment amount is fully restored.

In the event of a suspension period or a combination of suspension periods that exceed a total of thirty (30) days, the unamortized Out-of-Pocket Expenses for road or other construction required pursuant to Exhibit C of the contract shall be refunded or transferred to another BLM contract at the request of the Purchaser. Upon written notice from the Contracting Officer lifting

the suspension, the Purchaser shall reimburse the Government the amounts refunded or transferred. The Purchaser may choose to pay this reimbursement at once or in installments payable at the same time as payments are due for the timber under the contract and in amounts approximately equal to the expenses associated with the timber for which payment is due.

In the event that operating time is lost as a result of the incorporation of additional contract requirements, or delays due to Endangered Species Act consultation with the U.S. Fish and Wildlife Service or U.S. National Marine Fisheries Service, or court-ordered injunctions, the Purchaser agrees that an extension of time, without reappraisal, will constitute a full and complete remedy for any claim that delays due to the suspension hindered performance of the contract or resulted in damages of any kind to the Purchaser.

The Contracting Officer may determine that it is necessary to modify the contract or terminate the cutting and removal rights under the contract in order to comply with the Endangered Species Act, prevent incidental take of northern spotted owls in accordance with the ROD and RMP, protect occupied marbled murrelet sites in accordance with the ROD and RMP, protect species that have been discovered which were identified for protection in accordance with management direction established in the ROD and RMP, or comply with a court order. Following the issuance of a written notice that cutting and removal rights will be terminated, the Purchaser will be permitted to remove timber cut under the contract, if allowed by the Endangered Species Act, if able to proceed without causing incidental take of northern spotted owls in accordance with the ROD and RMP, consistent with marbled murrelet occupied site protection in accordance with the ROD and RMP, consistent with species protection in accordance with the ROD and RMP, consistent with species protection in accordance with the ROD and RMP, consistent with species protection in accordance with the ROD and RMP, consistent with species protection in accordance with the ROD and RMP, consistent with species protection in accordance with management direction established in the ROD and RMP, or court order requirements necessitating the modification or termination.

In the event the contract is modified or cutting and removal rights are terminated under this subsection, the Purchaser agrees that the liability of the United States shall be limited to the actual costs incurred by the Purchaser which have not been amortized by timber removed from the Contract Area. This calculation of liability shall utilize actual Purchaser costs and Government estimates of timber volumes. At the Authorized Officer's request, the Purchaser agrees to provide documentation of the actual costs incurred in the performance of the contract. In addition, the Purchaser shall be released from the obligation to pay the contract price for any timber which is not authorized to be removed from the Contract Area.

The Purchaser specifically and expressly waives any right to claim damages, other than those described in the preceding paragraphs, based on an alleged breach of any duty to the Purchaser, whether express or implied, in regard to the manner in which the Government defended the litigation which resulted in the court order affecting the operation of the contract. This waiver also extends to any claims based on effects on the operation of the contract that arise from litigation against another agency. Furthermore, the Purchaser specifically acknowledges and agrees that a court ruling that the Government violated the Administrative Procedures Act cannot be interpreted, in itself, to mean that the Government had not acted reasonably in regard to its duties to the Purchaser under this contract.

## Section 42(D) Miscellaneous:

(1) The Government, at its option, may administratively check scale any portion of the timber removed from the Contract Area, and if necessary, conduct check scaling of independent scalers contracted to BLM for administrative check scaling purposes. The Purchaser hereby agrees to make such contract timber available for such scaling at a location or locations to be approved in writing by the Authorized Officer. At the approved location or locations, the Purchaser shall provide an area for logs to be safely rolled out for scaling, to unload logs from trucks, place logs in a manner so that both ends and three faces of each log are visible for scaling, and to reload or remove logs after scaling has been completed. In the event that BLM elects to administratively check scale, and if such check scaling causes a delay in log transportation time, an adjustment will be made to the purchase price as follows: if the entire sale is check scaled, the purchase price of this contract shall be reduced by Seven Thousand One Hundred Seventeen and 50/100 dollars (\$7,117.50); in the event only a portion of the contract timber is scaled, the purchase price shall be reduced by that portion of Seven Thousand One Hundred Seventeen and 50/100 dollars (\$7,117.50) which is equal to the percentage of timber sold which was actually scaled by the Government. For purposes of computing this price reduction, the percentage of timber sold which has been scaled shall be determined by the Government. Any reduction in purchase price under the terms of this provision shall be full compensation to the Purchaser for any expense or loss incurred as a result of such scaling. Scaling shall be conducted in accordance with the Eastside (Scribner Decimal C) Rules by BLM scalers, and/or independent scalers contracted to BLM. A copy of the scale report will be made available to Purchaser upon request.

# Section 42(E) Fire Prevention and Control:

(1) Primarily for purposes of fire prevention and control, the Purchaser shall, prior to the operation of power driven equipment in construction or logging operations under this contract during the closed fire season or periods of fire danger, prepare a fire prevention and control plan to the satisfaction of the Authorized Officer.

# Section 42(F) Slash Disposal and Site Preparation:

- (1) <u>Fire Hazard Reduction</u>. In addition to the requirements of Section 15 of this contract, and notwithstanding the Purchaser's satisfactory compliance with State laws and regulations regarding offsetting or abating the additional fire hazard created by this operation and the State's willingness to release the Purchaser from liability for such hazard, the Purchaser shall remain responsible to the Government for performance of the following hazard reduction measures required by this contract:
  - (a) Slash, as defined for this section, shall mean all material (brush, limbs, tops, unmerchantable stems and chunks) severed or knocked over as a result of the Purchaser's operations under the terms of this contract.

- (b) Landings shall be piled and covered within thirty (30) days of the completion of yarding from each landing.
- (c) Covering of slash piles shall be done concurrently with piling operations. The covers shall be firmly fixed to each pile.
- (d) Finished piles shall be tight and free of earth.
- (e) <u>Machine pile and cover</u> all slash within fifty (50) feet of all <u>landings</u>, or other locations as directed by the Authorized Officer in accordance with the following specifications:
  - (1) Landing slash piles shall be capped with a ten (10) foot by ten (10) foot cover of four (4) mil black plastic at minimum to maintain a dry ignition point.
  - (2) Slash piles shall be located away from unit boundaries, retention trees, snags, downed logs and stumps.
- (f) <u>Machine pile and cover</u> all slash within Harvest Area 2 as shown on Exhibit A, or other locations as directed by the Authorized Officer in accordance with the following specifications:
  - (1) Landing slash piles shall be capped with a ten (10) foot by ten (10) foot cover of four (4) mil black plastic at minimum to maintain a dry ignition point.
  - (2) Slash piles shall be located away from unit boundaries, retention trees, snags, downed logs and stumps.
  - (3) In order to limit soil disturbance, the piling method shall minimize both total amount of ground covered by the tractor treads and the number of passes over any single spot on the ground.
  - (4) Unmerchantable logs greater than five (5) inches in diameter on the small end shall be left in place, or positioned so that they will not be burned.
  - (5) Machine piling operations shall generally be limited to slopes of fifty (50) percent or less; when operating on slopes between thirty-five (35) and fifty (50) percent, equipment shall be required to travel straight up and down the slope, thereby minimizing soil displacement associated with side-hill travel.
  - (6) Machine piling operations are subject to seasonal operating restrictions as described in Section 42(A)(8)(b) of this contract.
- (2) Notwithstanding the provisions of Section 15 of this contract, the Government shall assume all obligations for disposal or reduction of fire hazards created by the Purchaser's operations on Government lands, except for burning and mop-up assistance as required herein. In accordance with written instructions to be issued by the Authorized Officer at least ten (10) days in advance of the earliest date of required performance, the Purchaser shall, under

supervision of the Authorized Officer or designated representative, assist in preparing units for burning, mop-up and patrol by furnishing, at the Purchaser's own expense, the services of personnel and equipment on each unit as shown below:

For igniting and burning all slash piles in the Contract Area, the Purchaser shall provide one (1) eight (8) person hand crew including a designated crew foreman. The crew shall be equipped with fuel, ten (10) drip torches or propane burners, four (4) fire shovels, four (4) pulaskis, one (1) power saw and enough radios to facilitate inter-crew communications. All crew members must have a current qualification card for FFT2 or higher. All qualifications are defined according to National Wildfire Coordinating Group (NWCG) Wildland Fire Qualifications System guide, PMS 310-1. Qualifications and equipment levels are the minimum and may exceed those stated above.

Aircraft and pilots used for logging residue reduction or the suppression of escaped fires from logging residue reduction operations, shall be acquired from a list of aircraft and pilots approved (i.e. carded for these specific activities) by the Office of Aircraft Services or the U.S. Forest Service. This list is available from BLM District Offices upon request.

All listed personnel shall be physically fit, experienced and fully capable of functioning as required. All personnel shall arrive at the project area with the following personal safety equipment: lug-soled leather boots with minimum eight (8) inch uppers that provide ankle support; an approved hardhat; leather gloves; long pants and a long sleeve shirt made of approved aramid fabric (Nomex or equivalent); and an approved fire shelter.

All listed tools and equipment shall be in good usable condition. All power-driven equipment shall be fully fueled and available for immediate use. During periods of use under this subsection, the Purchaser shall provide fuel and maintenance for all such power-driven equipment. In addition, all listed personnel directly involved in burning operations shall be certified Fire Fighters qualified according to National Wildfire Coordinating Group (NWCG) Wildland Fire Qualification System guide, PMS 310-1 and provide documentation. The work leaders must be fluent in English and be able to effectively speak to all crew members under their direction. Personnel who do not meet these requirements or who do not have proper clothing and personal protective equipment (PPE) will not be allowed to participate.

Except as provided hereafter for fire escapement, the Purchaser shall continue the required assistance in mop up on each unit shown on Exhibit A for 72 hours as directed by the Authorized Officer within a 30 day period beginning 8:00 a.m. the day following completion of ignition in that unit or until released from such services by the Authorized Officer, whichever occurs first.

In the event of a fire escapement, Purchaser's personnel and equiptmentment shall, under supervision of the Authorized Officer, take action to suppress, including control and mop-up, the escaped fire until released from such services by the Government. If it becomes necessary to suppress a fire which escapes from the prescribed fire area for a period beyond midnight of ignition day, then the Government shall, at its option:

 Reimburse Purchaser for such additional use of personel and equiptment at wage rates shown in the current Administratively Determined Pay Rates for Western Area and at equipment rates shown in current Oregon-Washington Interagency Fire Fighting Equipment Rental Rates schedule, until the Purchaser is released from such service by the Government, or release the Purchaser from additional suppression work and assume responsibility for suppressing the escaped fire.

In situations where an escaped fire is controlled abd contained by an adequate fire break (e.g., trail, road, stream, rock formation), the Government may permit the Purchaser to remove personnel for that day; provided that, all mop up work on the escaped fire area is included with mop up work on the prescribed fire area. In such an event, the Purchaser must sign a statement of agreement to complete mop up work on all escaped fire areas comcurrently with mop up work on the prescribed fire area.

In case of injury to personnel or damage to equipment furnished by the Purchaser as required by this subsection, liability shall be borne by the Purchaser, unless such injury or damage is caused by Government negligence.

Time is of the essence in complying with this provision. In the event the Purchaser fails to provide the personnel and equipment required herein, the Purchaser shall be responsible for all additional costs incurred by the Government in disposing of slash including but not limited to the wages and other costs of providing federal employees and others as substitute labor force, the cost of providing substitute equipment and appropriate additional overhead expenses. If the Purchaser's failure results in a deferral of burning and new conditions necessitate additional site preparation work and/or use of additional personnel and equipment to accomplish planned burning, the Purchaser shall also be responsible for such additional costs.

# Section 42(G) Optional Contributions:

(1) The Purchaser shall assist in burning as described in Section 42(F)(2). The Purchaser shall have the option of completing this work, or in lieu thereof, may make a contribution to the Bureau of Land Management in the amount of Three Thousand Nine Hundred twenty-four and 46/100 dollars (\$3,924.46) and upon making such contribution, the Purchaser shall be relieved of the obligations set out in these subsections. The amount of the contribution shown above shall be paid prior to cutting. The Purchaser shall notify the Authorized Officer of his intention to make this contribution upon execution of this contract.

# Section 42(H) Log Exports:

(1) All timber sold to the Purchaser under the terms of this contract, except exempted species, is restricted from export from the United States in the form of unprocessed timber, and is prohibited from being used as a substitute for exported private timber. For the purpose of this contract, unprocessed timber is defined as: (1) any logs except those of utility grade or below, such as sawlogs, peeler logs and pulp logs; (2) cants or squares to be subsequently

remanufactured exceeding eight and three-quarters (8¾) inches in thickness; (3) split or round bolts or other roundwood not processed to standards and specifications suitable for endproduct uses; or (4) western red cedar lumber which does not meet lumber of American Lumber Standards Grades of Number 3 dimension or better, or Pacific Lumber Inspection Bureau R-List Grades of Number 3 Common or better. Thus, timber manufactured into the following will be considered processed: (1) lumber and construction timber, regardless of size, manufactured to standards and specifications suitable for end-product uses; (2) chips, pulp and pulp products; (3) green or dry veneer and plywood; (4) poles and piling cut or treated for use as such; (5) cants, squares and lumber cut for remanufacturing of eight and three-quarters (8¾) inches in thickness or less; (6) shakes and shingles.

Substitution will be determined under the definition found in 43 CFR 5400.0-5(n).

The Purchaser is required to maintain and upon request to furnish the following information:

- (a) Date of last export sale.
- (b) Volume of timber contained in the last export sale.
- (c) Volume of timber exported in the past twelve (12) months from the date of last export sale.
- (d) Volume of Federal timber purchased in the past twelve (12) months from the date of last export sale.
- (e) Volume of timber exported in succeeding twelve (12) months from date of last export sale.
- (f) Volume of Federal timber purchased in succeeding twelve (12) months from date of last export sale.

In the event the Purchaser elects to sell any or all of the timber sold under this contract in the form of unprocessed timber, the Purchaser shall require each party buying, exchanging, or receiving such timber to execute a Form 5460-16 (Certificate as to Nonsubstitution and the Domestic Processing of Timber). The original of such certification shall be filed with the Authorized Officer. Additionally, when the other party is an affiliate of the Purchaser, the Purchaser will be required to update information under item (2) of Form 5450-17 (Export Determination) and file the form with the Authorized Officer.

In the event an affiliate of the Purchaser has exported private timber within twelve (12) months prior to purchasing or otherwise acquiring Federal timber sold under this contract, the Purchaser shall, upon request, obtain from the affiliate information in a form specified by the Authorized Officer and furnish the information to the Authorized Officer.

Prior to the termination of this contract, the Purchaser shall submit to the Authorized Officer Form 5460-15 (Log Scale and Disposition of Timber Removed Report) which shall be

executed by the Purchaser. In addition, the Purchaser is required under the terms of this contract to retain for a three-year period from the date of termination of the contract the records of all sales or transfer of logs involving timber from the sale for inspection and use of the Bureau of Land Management.

Unless otherwise authorized in writing by the Authorized Officer, the Purchaser shall brand clearly and legibly one end of all logs with a scaling diameter (small end inside bark) of over 10 inches, prior to the removal of timber from the Contract Area. All loads of 11 logs or more will have a minimum of 10 logs clearly and legibly branded on one end regardless of the diameter of the logs. All logs will be branded on loads of 10 logs or less. One end of all branded logs to be processed domestically will be marked with a 3 square inch spot of highway yellow paint. The Purchaser will stop trucks for accountability monitoring at mutually agreed upon locations when notified by the Authorized Officer.

If multiple trailers (mule trains) are used, each bunked load shall be considered an individual load, and these guidelines will apply to each bunked load. If a flatbed stake trailer is used, each bundle will be treated as a separate load.

At the discretion of the Contracting Officer, the Purchaser may be required to brand and paint all logs. Any increased costs for log branding and painting shall be the responsibility of the Purchaser.

In the event of the Purchaser's noncompliance with this subsection of the contract, the Authorized Officer may take appropriate action as set forth in Section 10 of this contract. In addition, the Purchaser may be declared ineligible to receive future awards of Government timber for a period of one year.

#### Section 42(I) Small Business Administration (SBA) Set Aside:

(1) The Purchaser agrees not to sell and/or exchange more than 30 percent of the timber or log volume from this preferential sale to concerns that do not meet the Small Business Administration small business size standard (13 CFR 121).

The Purchaser understands that in addition to other penalties which may be imposed for violating the foregoing, the Purchaser may be declared ineligible to participate in future Federal timber sales that are set-aside for preferential bidding by small business qualified concerns for two semi-annual triggered periods succeeding the violation.

The Purchaser shall provide a current, interim Log Scale and Disposition of Timber Removed Report (Form 5460-15) upon request by the Authorized Officer at any time during the contract period for cutting and removal specified in Section 4 of this contract as amended.

#### Section 42(J) Safety:

(1) Purchaser's operations shall facilitate BLM's safe and practical inspection of Purchaser's operations and BLM's conduct of other official duties on Contract Area. Purchaser has all responsibility for compliance with safety requirements for Purchaser's employees, contractors and subcontractors.

In the event that the Authorized Officer identifies a conflict between the requirements of this contract or agreed upon methods of proceeding hereunder and State or Federal safety requirements, the contract may be modified. If the cost of such contract modification is of a substantial nature (\$2,000.00 or more), the Purchaser may request, in writing, an adjustment in the total contract purchase price specified in Section 2 of the timber sale contract, as amended, to compensate for the changed conditions.

Unless otherwise specified in writing, when operations are in progress adjacent to or on roads and/or trails in the harvest unit area, Purchaser shall furnish, install, and maintain all temporary traffic controls that provide the road or trail user with adequate warning of and protection from hazardous or potentially hazardous conditions associated with its operations. Purchaser shall prepare a Traffic Control Plan, which the Purchaser has determined is compliant with state and local OSHA and Transportation standards no later than the pre-work meeting and prior to commencing operations. Traffic control devices shall be appropriate to current operating and/or weather conditions and shall be covered or removed when not needed. Flagmen and devices shall be as specified in state OSHA and Transportation standards for logging roads or the "Manual on Uniform Traffic Control Devices for Streets and Highways" (MUTCD) published by the U.S. Department of Transportation – Federal Highway Administration. Included in the Traffic Control Plan, Purchaser shall note traffic control device locations on a Purchaser produced copy of the contract Exhibit A Map.

# **Horse Play Seasonal Restrictions Matrix**

# ORR05-TS-2020.0005 (Page 1 of 1)

**Restricted Times Are Darkly Shaded** 

Sale Area	Activity	J	an	Fe	eb	Μ	ar	A	pr	M	ay	Ju	ne	Ju	ly	Αι	Jg	Se	ept	0	ct	No	)V	De	с
		1	15	1	15	1	15	1	15	1	15	1	15	1	15	1	15	1	15	1	15	1	15	1	15
Harvest Area 1	Right-of-way logging and clearing, road construction, renovation and/or decommissioning <sup>2</sup>																								
	Falling and bucking in thinning portion <sup>3</sup>																								
Harvest Area 2	Right-of-way logging and clearing, road construction, renovation and/or decommissioning <sup>2</sup>																								
	Ground-based yarding and sub-soiling <sup>1</sup>																								
	Loading or hauling on limited strength roads <sup>2</sup>																								
Harvest Area 3	Right-of-way logging and clearing, road construction, renovation and/or decommissioning <sup>2</sup>																								

<sup>1</sup>Wet season restriction: ground-based yarding (October 15 –July 15) may be shortened or extended depending on weather conditions.

<sup>2</sup> Wet season restriction applying to use of unsurfaced (or limited strength) roads and all road construction/renovation (October 15-May 15) may be shortened or extended depending on weather conditions.

<sup>3</sup> Bark slip seasonal restriction (April 15 – July 15) may be conditionally waived.

Note: This matrix is intended to serve prospective purchasers as a guide only.

Refer to the contract Special Provisions and Exhibit A and D Seasonal Restrictions Map for a full statement of the seasonal operating restrictions.

		Save	Prin	t	Clear			
	DEPARTME	TED STATES NT OF THE IN LAND MANA						020.0005
DEPOSIT AND BID FOR: DEPOSIT AND BID FOR: Comparison of the two of	/ood Produc Products: bi	ets or omass, firewood				Sale BLM <b>Ros</b>	Notice ( <i>dated</i> ) 04/2 I District eburg Distri	ie Play 1/2020 ict n Valley Blvd.,
Roseburg, OR 97471								
Sealed Bid for Sealed Bid	d Sale See	e Comments Be	elow	Wr	itten Bid for Oral	Aucti	ion Sale	
Time for opening sealed bids		a.m.	p.m.	Sale co	ommences		a.m.	p.m.
On (date) 05-19-2020	Place BLM	, Roseburg I	District	On (da	te)	Pl	lace	
In response to the above date and/or Other Wood Products						or the	e purchase of c	designated Timber
Required bid deposit is \$ <u>14</u> cash money order bid bond of corporate surety IT IS AGREED That the bid undersigned fails to execute a days after the contract is rece per product and species will	cashier on approved deposit shall and return the cived by the s	's check	the United ether with an er. It is unde	ck [ ry [ States as y require rstood th	bank draft guaranteed remitt liquidated damag ed performance bo nat no bid for less	es if tond ar	the bid is acce and any require	d payment within 30
BID SCHEDUL	E – TIMBE	R AND/OR O	THER WO	OD PRO	ODUCTS OR VE			OURCES
	BID	SUBMITTE					ORAL	BID MADE
PRODUCT & SPECIES	UNIT	ESTIMATEI VOLUME OR QUANIT	UNIT PH	RICE	TOTAL VALUE	τ	JNIT PRICE	TOTAL VALUE
Douglas-fir	MBF	9,174	Х	=	= \$	Х		=
Grand Fir	MBF	138	x \$74	.00 =	\$10,212.00	) X		=
Incense-cedar	MBF	97	x \$224	1.40 =	\$21,766.80	) X		=
Ponderosa Pine	MBF	51	x \$25	.00 =	\$1,275.00	X		=

* Minimum Stumpa	ade values wer	e used to cor	noute the Ar	praised Price/MI	BF (10% of Po	ond Value)
		TOTAL PUE	RCHASE PRICE	\$		
TOTALS	MBF	9,490	Х	=	Х	=
			Х	=	Х	=
			X	=	Х	=
			Х	=	Х	=

Х

x **\$27.20** 

x \$52.60

=

=

=

\$462.40

\$683.80

Х

Х

Х

=

=

=

values were used to compute the Appraised Price/MBF (10% of Pond Value) Minimum Stump ay

Sugar Pine

Western Hemlock

MBF

MBF

17

13

If sale contract is executed, undersigned is liable for total purchase price including all modifications executed under the terms of the contract. Timber and/or Other Wood Products or Vegetative Resources designated for taking may be less or more than total estimated volume or quantity shown above. Undersigned certifies bid was arrived at by bidder or offeror independently, and was tendered without collusion with any other bidder or offeror. In submitting or confirming this bid, undersigned agrees to the foregoing provisions, applicable regulations, and certifies that he is authorized to act as, or on behalf of, the bidder.

Bid submitted on (date)

(Check appropriate box, sign in	ink, and complete the following)
Signature, if firm is individually owned	Name of firm (type or print)
Signatures, if firm is a partnership or L.L.C.	Business address, include zip code (type or print) Email Address
Corporation organized under the state laws of Signature of Authorized Corporate Signing Officer	(To be completed following oral bidding) I HEREBY confirm the above oral bid By (signature)
Title	Date
Submit bid, in <i>duplicate</i> , to qualify for either an oral auction or sealed bid sale together with the required bid deposit made payable to the Department of the Interior – BLM. Oral Auction – Submit to Sales Supervisor prior to closing of qualifying period for tract.	<ul> <li>Sealed Bid – Send to District Manager, who issued the sale notice, in a sealed envelope marked on the outside:</li> <li>(1) "Bid for Timber and/or Other Wood Products or</li> <li>(1a) "Vegetative Resources"</li> <li>(2) Time bids are to be opened</li> <li>(3) Legal description</li> </ul>

# NOTICES

The PrivacyAct and the regulations in 43 CFR 2.223(d) require that you be furnished with the following information:

AUTHORITY: 38 FR 6280 and 43 CFR 5442.1

PRINCIPAL PURPOSE: To qualify an oral auction bidder, and then if successful, to bind bidder to certain contract conditions.

**ROUTINE USES:** To determine that an individual is qualified to participate in oral auction bidding, and, as surety that bidder will fulfill contract requirements.

**EFFECT OF NOT PROVIDING INFORMATION:** Filing this deposit and bid information is necessary only when an individual wishes to participate in a sealed or auction bid sale for Timber and/or Other Wood Products or Vegetative Resources.

SEALED BIDS WILL BE RECEIVED BY THE DISTRICT MANAGER, OR DESIGNATED REPRESENTATIVE BY MAIL ONLY. MAIL SEALED BIDS TO THE BUREAU OF LAND MANAGEMENT ROSEBURG DISTRICT OFFICE, 777 NW GARDEN VALLY BLVD., ROSEBURG, OREGON 97471. SEALED BIDS MUST BE RECEIVED ON OR BEFORE TUESDAY, MAY 19, 2020. SEALED BIDS SHOULD BE CLEARLY MARKED, "ATTN: SEALED BID HORSE PLAY TIMBER SALE".

SEALED BIDS WILL BE OPENED AND HIGH BIDDER WILL BE NOTIFIED BY EMAIL BY 4:30 PM PST. ON WEDNESDAY, MAY 20, 2020.

BIDDERS MUST SUBMIT A WRITTEN BID ON FORM 5440-9 ON A PRICE PER MBF AT A MINIMUM BID INCREMENT OF \$0.01 ON THE DOUGLAS-FIR SPECIES ONLY. THE BID MUST NOT BE LESS THAN THE APPRAISED PRICE OF \$49.50/MBF. ALL OTHER SPECIES WILL BE SOLD AT THE APPRAISED PRICE PER UNIT (MBF). **PLEASE INCLUDE AN EMAIL AND MAILING ADDRESS.** 

#### **INSTRUCTIONS TO BIDDERS**

1. *AUTHORITY* – Timber and/or Other Wood Products or Vegetative Resources, located on the revested Oregon and California Railroad Grant Lands and on the reconveyed Coos Bay Wagon Road Grant Lands is administered and sold pursuant to authority of the Act of August 28, 1937 (50 Stat. 874; 43 U.S.C. 1181a); Timber and/or Other Wood Products or Vegetative Resources located on other public lands of the United States under jurisdiction of the Bureau of Land Management are administered and sold pursuant to authority of the Act of July 31, 1947 (61 Stat. 681), as amended, by the Act of July 23, 1955 (69 Stat. 367; 30 U.S.C. 601 et. seq.). Regulations of the Secretary of the Interior governing sale of Timber and/or Other Wood Products or Vegetative Resources, are codified in 43 CFR Group 5400.

2 *QUALIFICATIONS OF BIDDERS* – A bidder for sale of Timber and/or Other Wood Products or Vegetative Resources must be either (a) a citizen of the United States, (b) a partnership composed wholly of such citizens, (c) an unincorporated association composed wholly of such citizens, or (d) a corporation authorized to transact business in the State in which the Timber and/or Other Wood Products or Vegetative Resources are located.

3. INSPECTION OF TIMBER AND/OR OTHER WOOD PRODUCTS OR VEGETATIVE RESOURCES – Bidder is invited, urged, and cautioned to inspect the Timber and/or Other Wood Products or Vegetative Resources prior to submitting a bid. By executing the Timber and/or Other Wood Products or Vegetative Resources sale contract, bidder warrants that the contract is accepted on the basis of his examination and inspection of the Timber and/or Other Wood Products or Vegetative Resources and his opinion of its value.

4. DISCLAIMER OF WARRANTY – Government expressly disclaims any warranty of the fitness of the designated Timber and/or Other Wood Products or Vegetative Resources for any purpose of the bidder; all Timber and/or Other Wood Products or Vegetative Resources are to be sold "As Is" without any warranty of merchantability by Government. Any warranty as to the quantity or quality of Timber and/or Other Wood Products or Vegetative Resources to be sold is expressly disclaimed by Government.

5. *BIDS* – Sealed or written bids for not less than the advertised appraised price, per Timber and/or Other Wood Products or Vegetative Resources must be submitted in duplicate to the District Manager who issued *Timber and/or Other Wood Products or Vegetative Resources Sale Notice*.

(a) Sealed Bid Sales – Bids will be received until time for opening which is set out in the Notice. Enclose both copies of bid with required bid deposit in a sealed envelope marked on the outside *Bid for Timber and/or Other Wood Products or Vegetative Resources*, time bid is to be opened, tract number, and legal description of land on which Timber and/or Other Wood Products or Vegetative Resources are located. In event of a tie, the high bidder shall be determined by lot from among those who submitted the tie bids.

(b) Auction Sales – Submission of the required bid deposit and a written bid is required to qualify for oral bidding. Oral bidding shall begin from the highest written bid. No oral bid will be considered which is not higher than the preceding bid. In the event there is a tie in high written bids, and no oral bidding occurs, the bidder who was the first to submit his bid deposit and written bid shall be declared the high bidder. If the officer conducting the sale cannot determine who made the first submission of high tie written bids, the high bidder shall be determined by lot. High bidder must confirm his bid, in writing, immediately upon being declared high bidder.

(c) Except as otherwise provided in 43 CFR 5442.2, bids will not be considered in resale of Timber and/or Other Wood Products or Vegetative Resources remaining from an uncompleted contract from any person or affiliate of such person who failed to complete the original contract because of (1) cancellation for the purchaser's breach or (2) through failure to complete payment by expiration date.

(d) When it is in the interest of the Government to do so, it may reject any and all bids and may waive minor deficiencies in bids or in sale advertisement.

6 *BID FORMS* – All sealed, written bids, and confirmation of oral bids shall be submitted on forms provided by Government.

(a) *Timber and/or Other Wood Products or Vegetative Resources Sales* – For each product and species, bids shall specify (1) Bureau of Land Management estimated unit volume or quantity, (2) bidder's price per unit and total value, and (3) bidder's total purchase price. Estimated volume and price per unit are to be used for administrative and appraisal purposes only. Upon award of contract, the high bidder agrees to pay the Government for the Timber and/or Other Wood Products or Vegetative Resources designated for removal in accordance with the terms of the contract. Timber and/or Other Wood Products or Vegetative designated for taking may be less or more than total estimated volume or quantity shown above.

7. *BID DEPOSIT* – All bidders must make a deposit of not less than the amount specified in the *Timber and/or Other Wood Products or Vegetative Resources* 

*Notice*. Deposit may be in the form of cash, money orders, bank drafts, cashiers or certified checks made payable to the Department of the Interior – BLM, bid bonds of a corporate surety shown on the approved list of the United States Treasury Department (*Applies To Timber Only*), or any approved guaranteed remittance approved by the Contracting Officer. Upon conclusion of bidding, the bid deposit of all bidders, except high bidder, will be returned. The cash deposit of the successful bidder may be applied toward the required sale deposit and/or the purchase price. Cash not applied to the sale deposit or the purchase price, or a corporate surety bid bond, will be returned at the time the contract is signed by the Government.

8 *AWARD OF CONTRACT* – Government may require high bidder to furnish such information as is necessary to determine the ability of bidder to perform the obligation of contract. Contract will be awarded to high bidder, unless he is not qualified or responsible or unless all bids are rejected. If high bidder is not qualified or responsible or fails to sign and return the contract together with required performance bond and any required payment, contract may be offered and awarded to the highest bidders qualified, responsible, and willing to accept the contract.

9. *TIMBER AND/OR OTHER WOOD PRODUCTS OR VEGETATIVE RESOURCES SALE CONTRACTS* – To be executed by purchaser, has been prepared by Government, and may be examined in the District or Field Manager's office.

#### 10. PERFORMANCE BOND – (Primarily Used For Timber Sales)

(a) A performance bond in an amount of not less than 20 percent of total purchase price is required, but the amount of the bond shall not be in excess of \$500,000, except when the purchaser opts to increase the minimum bond to permit cutting prior to payment as provided in 43 CFR 5451.2, or in the event the purchaser is a holder of an unresolved default the bond may be increased as provided in 43 CFR 5450.1(b). Performance bond may be (1) bond of a corporate surety shown on approval list issued by the United States Treasury Department and executed on an approved standard form, (2) personal surety bond executed on an approved standard form, if Government determines principals and bondsman are capable of carrying out the terms of the contract, (3) cash bonds, (4) negotiable securities of the United States, or (5) any guaranteed remittance approved by the Contracting Officer.

(b) If purchaser elects to cut Timber and/or Other Wood Products or Vegetative Resources without skidding or yarding it to a loading point or removing it prior to the payment of the second or subsequent installments, Government shall require an increase in amount of performance bond initially required by an amount equal to the value of Timber and/or Other Wood Products or Vegetative Resources to be cut. Such increase must be on a bond rider form supplied by Government and/or Other Wood Products or Vegetative Resources covered by the bond increase. This increased amount of bond shall be used to assure payment for Timber and/or Other Wood Products or Vegetative Resources cut in advance of payment.

#### 11. PAYMENT BOND—(Primarily Used For Timber Sales)

If purchaser elects to (a) cut and remove Timber and/or Other Wood Products or Vegetative Resources, or (b) remove Timber and/or Other Wood Products or Vegetative Resources already cut which has been secured by an increased performance bond as provided in paragraph 10(b) above, before payment of the second or subsequent installments, Government shall require a payment bond on a form supplied by Government. Purchaser shall obtain written approval from Government of payment bond prior to cutting and/or removal of Timber and/or Other Wood Products or Vegetative Resources covered by the bond. Payment bond shall be used to assure payment for Timber and/or Other Wood Products or Vegetative Resources cut and/or removed in advance of payment.

12. PAYMENT OF PURCHASE PRICE – For sales of \$500 or more, Government may allow payment by installments. Except as discussed in paragraphs 10 and 11 above, no part of any Timber and/or Other Wood Products or Vegetative Resources sold may be severed, cut, or removed unless advance payment has been made as provided in contract.

13. LIQUIDATED DAMAGES – Within thirty (30) days from receipt of *Timber* and/or Other Wood Products or Vegetative Resources Sale Contract, the successful bidder shall sign contract and return it to Government, together with required bond and any required payment. If successful bidder fails to comply within the stipulated time, his bid deposit shall be retained by Government as liquidated damages.

14. *NINETY-DAY SALES* – If no bid is received within time specified in the advertisement of sale and if Government determines that there has been no significant rise in the market value of Timber and/or Other Wood Products or Vegetative Resources, it may, in its discretion, keep the sale open, not to exceed ninety (90) days.

15. UNAUTHORIZED USE OF GOVERNMENT PROPERTY – A sale may be refused to high bidder who has been notified that he has failed to make satisfactory arrangements for payment of damages resulting from unauthorized use of, or injury to, property of the United States.

16. EQUAL OPPORTUNITY CLAUSE – This contract is subject to the provisions of Executive Order No. 11246 of September 24, 1965, as amended, which sets forth the nondiscrimination clauses. Copies of this order may be obtained from the District Manager. 43 CFR 60-1.7(b) requires that the Equal Opportunity *Compliance Report Certification* will be completed by prospective contractors. Certification may be obtained from District Manager.

17. LOG EXPORT - All timber offered for sale except as noted in the*Timber Sale Notice*is restricted from export from the United States in the form of unprocessed timber and cannot be used as a substitute for exported private timber. For the purpose of this contract, unprocessed timber is defined as: (1) any logs except those of utility grade or below, such as saw logs, peeler logs, and pulp logs; (2) cants or squares to be subsequently remanufactured exceeding eight and three quarters (8-3/4) inches in thickness; (3) split or round bolts or other roundwood not processed to standards and specifications suitable for end product use; or (4)

western red cedar lumber which does not meet lumber of American Lumber Standards Grades of Number 3 dimensions or better, or Pacific Lumber Inspection Bureau R-List Grades of Number 3 common or better. Timber manufactured into the following will be considered processed: (1) lumber and construction timbers, regardless of size, manufactured to standards and specifications suitable for end product uses; (2) chips, pulp and pulp products; (3) green or dry veneer and plywood; (4) poles and piling cut or treated for use as such; (5) cants, squares, and lumber cut for remanufacture of eight and three quarters (8-3/4) inches in thickness or less; or (6) shakes and shingles. In event purchaser wishes to sell any or all of timber restricted from export in the form of unprocessed timber, the buyer, exchanges, or recipient shall be required to comply with contractual provisions relating to "*unprocessed timber*". Special reporting, branding and painting of logs may be included in contract provisions.\*

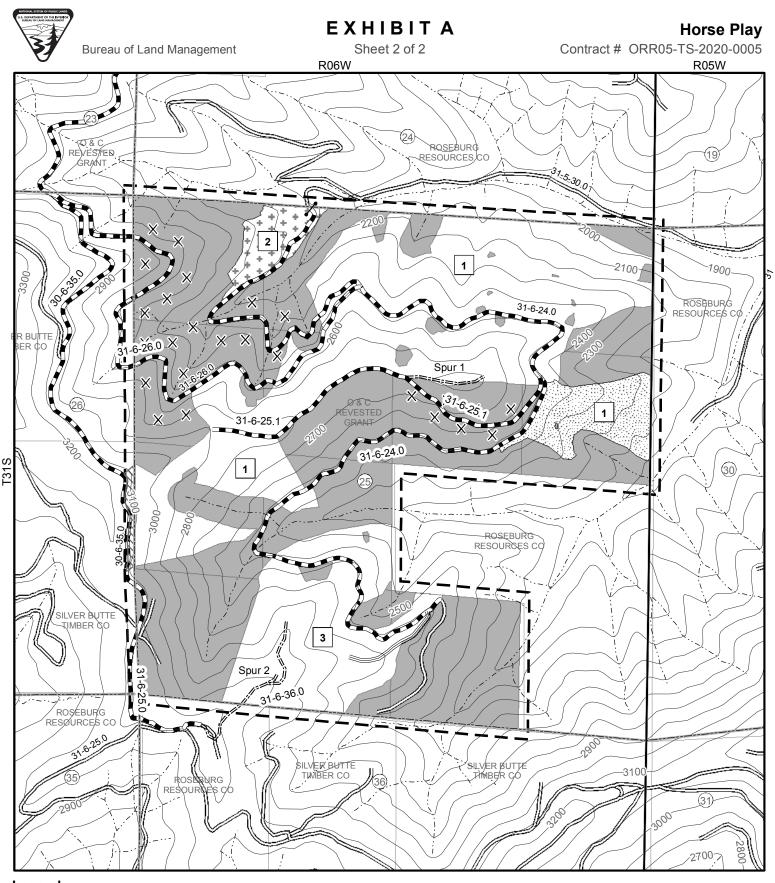
18. *DETAILED INFORMATION* – Detailed information concerning contract provisions, bid, performance bond forms, tract location maps, and access conditions may be obtained from the District Manager. All persons interested in bidding on the products listed are encouraged to familiarize themselves with all such detailed information.

#### Township 31 South, Range 6 West, Sections 25, Willamette Meridian

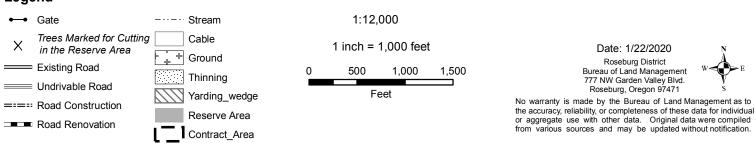
Harvest Area	Thinning Acres	Regeneration Acres	Total Harvest Acres	Harvest Method
1	19	156	175	Cable
2	0	11	11	Ground
3	0	59	59	Cable
TOTALS	19	226	245	

Regeneration Harvest Area	226 Acres
Thinning Harvest Area	19 Acres
Right-of-Way (Clearing)	2 Acres
Total Harvest Area	247 Acres
Reserve Area	273 Acres
Total Contract Area	520 Acres

- 1. Boundaries of all Harvest Areas are posted with tags that read "Boundary of Timber Reserve" and boundary trees are blazed and painted pink. Trees marked with pink blazes to delineate the boundaries of Harvest Areas, and trees marked with pink paint within these harvest areas, are reserved by the Government.
- 2. Property lines are posted with orange and white tags that read "Timber Cutting Boundary".
- 3. Clearing limits on road right-of-ways outside the Harvest Areas on BLM managed lands are posted with tags that read "Right-of-Way" and trees are blazed and painted pink; trees marked with pink blazes to delineate clearing limits outside the harvest areas are reserved by the Government.
- 4. Ground-based yarding is limited to dry season operations and slopes 35% or less within the ground-based area shown on Exhibit A, approximately 11 acres.
- 5. Blue painted trees are designated to be cut in the reserve area along roads 31-6-24.0, 31-6-25.1, 31-6-26.0 as shown on Exhibit A.



# Legend



Form 5450-3a

(February 1986)

#### UNITED STATES DEPARTMENT OF THE INTERIOR BUREAU OF LAND MANAGEMENT

Contract No. ORR05-TS-2020.0005 Horse Play

# EXHIBIT B / PRE-SALE

5450-3

The following estimates and calculations of value of timber sold are made solely as an administrative aid for determining: (1) adjustments made or credits given in accordance with Secs. 6, 9, or 11; (2) when payments are due; and (3) value of timber subject to any special bonding provisions. The value of timber will be determined by multiplying the value per acre as shown below, times the amount of acreage as determined by the Authorized Officer, which has been cut or removed or designated for taking. Except as provided in Sec. 2, Purchaser shall be liable for total purchase price even though quantity of timber actually cut or removed or designated for taking is less than the estimated volume or quantity shown. Cutting areas are shown on **Exhibit A**.

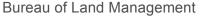
SPECIES	ESTIMATED VOLUM (Units Spec		JANTITY		PRICE PER UNIT	ESTIMATED VOLUME OR QUANTITY X UNIT PRICE
Douglas Fir		9,	174.0	MBF	\$154.30	\$1,415,548.20
Grandfir			138.0	MBF	\$74.00	\$10,212.00
Incense-cedar			97.0	MBF	\$224.40	\$21,766.80
Ponderosa Pine			51.0	MBF	\$25.00	\$1,275.00
Sugar Pine			17.0	MBF	\$27.20	\$462.40
Western Hemlock			13.0	MBF	\$52.60	\$683.80
TOTALS			9,490.0	MBF		\$1,449,948.20
The apportionment of the total purch	hase price is as follows:					
<u>Unit 1</u>						
Douglas Fir	6,525.0 MBF	х	\$154.30	=	\$1,006,807.50	
Grandfir	132.0 MBF	Х	\$74.00	=	\$9,768.00	
Incense-cedar	93.0 MBF	Х	\$224.40	=	\$20,869.20	
Ponderosa Pine	49.0 MBF	Х	\$25.00	=	\$1,225.00	
Sugar Pine	11.0 MBF	Х	\$27.20	=	\$299.20	
Western Hemlock	4.0 MBF	Х	\$52.60	=	\$210.40	
Total	6814.0 Mbf				\$1,039,179.30	÷ 176.0 acres = \$5,904.43/Acre
Unit 2						
Douglas Fir	292.0 MBF	х	\$154.30	=	\$45,055.60	
Grandfir	1.0 MBF	х	\$74.00	=	\$74.00	
Incense-cedar	1.0 MBF	Х	\$224.40	=	\$224.40	
Total	294.0 Mbf				\$45,354.00	÷ 11.0 acres = \$4,123.09/Acre
Unit 3						
Douglas Fir	2,357.0 MBF	х	\$154.30	=	\$363,685.10	
Grandfir	5.0 MBF	Х	\$74.00	=	\$370.00	
Incense-cedar	3.0 MBF	Х	\$224.40	=	\$673.20	
Ponderosa Pine	2.0 MBF	х	\$25.00	=	\$50.00	
Sugar Pine	6.0 MBF	Х	\$27.20	=	\$163.20	
Western Hemlock	9.0 MBF	Х	\$52.60	=	\$473.40	
Total	2382.0 Mbf				\$365,414.90	÷ 60.0 acres = \$6,090.25/Acre

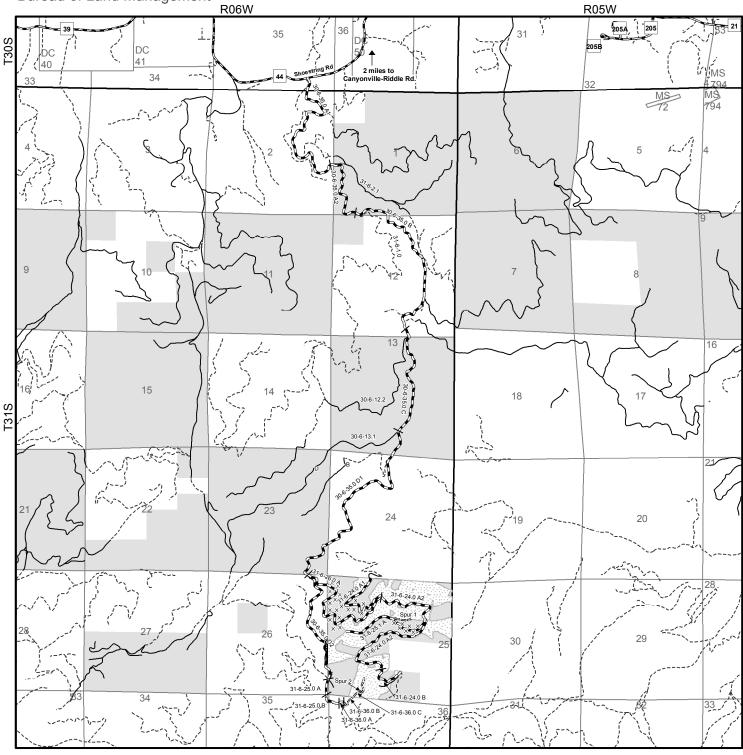




EXHIBIT D

Contract # ORR05-TS-2020.0005





#### Legend

Bureau of Land Managemen	t Road ==== Road Construction	1:50.000	Date: 1/15/2020
County Road	Road Renovation	,	Roseburg District
Private Road	X Trees Marked For Cutting	0 0.25 0.5 0.75 1	Bureau of Land Management
BLM Ownership		Miles	777 NW Garden Valley Blvd. Roseburg, Oregon 97471



No warranty is made by the Bureau of Land Management as to the accuracy, reliability, or completeness of these data for individual or aggregate use with other data. Original data were compiled from various sources and may be updated without notification.

# United States Department of the Interior Bureau of Land Management Roseburg District EXHIBIT D

Sale Name: Horse F Contract No. ORR0							
Road Number	Road Seg.	Segment Length	Segment Owner	Road Use Fees	Surface Type	Timber Haul Fees	Maintained By
30-6-35.0	Α	0.10	SBTC	\$1.69	Rock		Purchaser
30-6-35.0	A1 (base)	1.50	SBTC	Paid Off	Native		Purchaser
30-6-35.0	A1 (imp)	1.50	BLM		Rock	\$0.73	Purchaser
30-6-35.0	A2	0.71	SBTC	Free Use	Rock		Purchaser
30-6-35.0	В	1.60	SBTC	Paid Off	Rock		Purchaser
30-6-35.0	С	1.06	BLM		Rock	\$0.73	Purchaser
30-6-35.0	D1	2.10	SBTC	Paid Off	Rock		Purchaser
30-6-35.0	D2 (base)	1.00	SBTC	Free Use	Native		Purchaser
30-6-35.0	D2 (imp)	1.00	BLM		Rock	\$0.73	Purchaser
31-6-24.0	A1	0.77	BLM		Native		Purchaser
31-6-24.0	A2	1.67	BLM		Rock	\$0.73	Purchaser
31-6-24.0	B (por)(base)	0.30	SBTC	Paid Off	Native		Purchaser
31-6-24.0	B (por)(imp)	0.30	BLM		Rock	\$0.73	Purchaser
31-6-25.0	A (base)	0.20	SBTC	\$1.00	Native		Purchaser
31-6-25.0	A (imp)	0.20	BLM		Rock	\$0.73	Purchaser
31-6-25.0	B (base)	0.15	RRC	\$0.17	Native		Purchaser
31-6-25.0	B (imp)	0.15	BLM		Rock	\$0.73	Purchaser
31-6-25.1	А	0.82	BLM		Rock	\$0.73	Purchaser
31-6-26.0	А	1.30	SBTC	Paid Off	Rock		Purchaser
31-6-36.0	A (por)	0.04	RRC	\$0.27	Rock		Purchaser
31-6-36.0	В	0.14	BLM		Rock	\$0.73	Purchaser
31-6-36.0	С	0.20	BLM		Rock	\$0.73	Purchaser
SPUR 1	Α	0.17	BLM		Rock	\$0.73	Purchaser
SPUR 2	А	0.05	BLM		Rock	\$0.73	Purchaser

# ROAD MAINTENANCE SPECIFICATIONS

General road maintenance specifications are designated by numeric symbols according to the type of work performed as follows:

SECTION	DESCRIPTION
3000	General
3100	Operational Maintenance
3200	Seasonal Maintenance
3300	Final Maintenance
3400	Other Maintenance
3500	Decommissioning

# ROAD MAINTENANCE SPECIFICATIONS

# **GENERAL - 3000**

- 3001 The Purchaser shall be required to maintain all roads listed and/or referenced in section 42(D) Special Provisions of this contract in accordance with Sections 3000, 3100, 3200, 3300, 3400, and 3500 of this exhibit.
- 3002 The Purchaser shall maintain the cross section of existing dirt or graveled roads to the existing geometric standards. Any roads required to be constructed, improved, or renovated under terms of this contract shall be maintained to the geometric standards required in Exhibit C of this contract.
- 3003 The minimum required maintenance on any roads shall include the provisions specified in Subsections 3101, 3104, and 3105.
- 3004 The Purchaser shall be responsible for providing timely maintenance and cleanup on any roads with logging units substantially completed prior to moving operations to other roads. The maximum length of non-maintained or non-cleanup of the road prism shall not exceed the sum of one (1) mile at any time. Release of maintenance requirements may be granted, upon written request, when the conditions specified in Sections 3300 and 3400 are met satisfactorily.

# **OPERATIONAL MAINTENANCE - 3100**

- 3101 The Purchaser shall blade and shape the road surface and shoulders with a motor grader. Banks shall not be undercut. Back blading with tractors or similar equipment will be allowed only around landings and other areas when approved by the Authorized Officer.
- 3104 The purchaser shall perform other road cleanup including removal of debris, fallen timber, bank slough, and slides which can practicably be accomplished by a motor grader, rubber tired front end bucket loader, rubber tired backhoe, street sweeper, or comparable equipment, and by the use of hand tools.
- 3104a Removal of bank slough and slide material includes placement of material at the nearest designated, suitable disposal site where material cannot erode into streams, lakes, or reservoirs or cause undue damage to road fill slopes which have been planted or mulched to control soil erosion as directed by the Authorized Officer.

3104b The Purchaser shall be responsible for removal of all slides or slough, up to fifteen station yards in quantity, at any one site. This work includes unlimited multiple sites on all roads required to be maintained by the purchaser.

Prior to removal of any slough or slide material exceeding fifteen station yards at any one site, the Purchaser and the Authorized Officer or their Authorized Representatives shall agree in writing, in the field, to the quantity of material, method of disposal, and the disposal site. Work may commence immediately after agreement.

Upon completion of agreed upon work, a reduction in timber sale purchase price will be made to offset the cost of the work, based on current BLM Road Cost Guide. Adjustments in purchase price for completed work shall be made as necessary and no less than once per year when actual work is ongoing.

- 3105 The Purchaser shall be responsible for maintaining normal flow in drainage structures. This includes cleaning out drainage ditches, catch basins, clearing pipe inverts of sediment and other debris lodged in the barrel of the pipe, and maintaining water dips and water-bars using equipment specified in Subsection 3104 and other culvert cleaning and flushing equipment.
- 3106 The Purchaser shall be responsible for repair and replacement of all materials eroded from road shoulders and fill slopes, up to fifteen station yards in quantity, at any one site. This work includes unlimited multiple sites on all roads required to be maintained by the Purchaser. Prior to repair and replacement of eroded material exceeding fifteen station yards at any one site, the Purchaser and the Authorized Officer or their Authorized Representatives shall agree in writing, in the field, to the quantity of material, borrow source and method of repair. Work may commence immediately after agreement.

Upon completion of agreed upon work, a reduction in timber sale purchase price will be made to offset the cost of the work based upon current BLM Road Cost Guide. Adjustments in purchase price for completed work shall be made as necessary and no less than once per year when actual work is ongoing.

3107 The Purchaser shall cut or trim trees and brush which obstructs vision or prevents the safe passage of traffic along the traveled way when directed by the Authorized Officer.

The Purchaser shall also cut trees or brush encroaching on the road prism that are a result of his activities or winter damage during the contract period. Disposal of such vegetative material shall be by scattering below the road.

- 3108 The Purchaser shall avoid fouling gravel or bituminous surfaces through covering with earth and debris from side ditches, slides or other sources. The Purchaser shall also avoid blading surfacing material off the running surface of the roadway.
- 3108a The Purchaser shall perform logging operations on gravel or bituminous roadways only where the locations have been marked on the ground and/or approved by the Authorized Officer. Upon completion of log haul, the road surface shall be swept clean of debris. Repair of the roads is not considered maintenance and shall be conducted at the Purchaser's expense.
- 3108b Any damage to bituminous roadways, as a result of logging operations, is not considered maintenance and shall be repaired at the Purchaser's expense.
- 3109 The maximum allowable rut depth on aggregate surfaced roads is 2". Roads with ruts exceeding this requirement shall be bladed and brought back into conformance with the typical sections shown in the drawings. Rut depth shall be measured by centering a minimum 3 foot long straightedge across the wheel rut maintaining contact with the aggregate at both ends of the strait edge. The rut depth shall be the distance measured between the bottom of the straight edge and the lowest point of the wheel rut.

## **SEASONAL MAINTENANCE - 3200**

- 3201 The Purchaser shall perform preventative maintenance at the end of Purchaser's hauling each season and during non-hauling periods which occur between other operations on the contract area. This includes requirements specified in Section 3100.
- 3202 The Purchaser shall perform and complete maintenance specified in Sections 3000, 3100, and 3200 on all roads maintained by the Purchaser, prior to October 1 each year, except as specified in Subsection 3203, after initial commencement of construction or logging operations. Thereafter, all roads shall have continuous preventive maintenance and road cleanup until suspension of seasonal operations. This includes all roads used and not used during the proceeding operating seasons.
- 3203 The Purchaser shall complete road cleanup and maintenance, as specified in Section 3100, at the completion of logging operations on any roads located in an area separate from the area where logging activities will resume.
- 3204 The Purchaser shall be responsible for performing post storm inspections and maintenance during the winter season to minimize erosion and potential road or watershed damage.

## FINAL MAINTENANCE - 3300

3301 The Purchaser shall complete final maintenance and/or damage repairs on all roads used under the terms of their contract within thirty 30 calendar days following the completion of hauling or the expiration of the Purchaser's right to cut and remove timber and in accordance with Sec. 16(b) of this contract. This work shall include any maintenance and/or damage repairs specified in Sections 3000, 3100, and 3200 necessary to meet the conditions specified in Subsection 3002 and shall be executed in accordance with Subsection 3302 of this section.

The Authorized Officer may grant acceptance of Purchaser's maintenance responsibility in part where certain individual roads or road segments are no longer of any use to the Purchaser's remaining removal operations, providing that all contract requirements as specified under Sec. 16(b), Special Provisions, Sections 3000, 3100, 3200 and 3300 of the maintenance specifications have been completed and a relinquishment of cutting and removal rights on cutting units tributary to these roads is signed by the Purchaser. Request for partial acceptance must be submitted in writing by the Purchaser.

3302 The Purchaser shall perform final road maintenance only when weather or soil moisture conditions are suitable for normal maintenance equipment operations as determined by the Authorized Officer.

If final maintenance is delayed after the date required in Subsection 3301 of this contract by adverse soil moisture or unsuitable equipment operating conditions, the Purchaser will be notified by the Authorized Officer when soil moisture and equipment operating conditions are suitable. The Purchaser shall then be required to complete final maintenance within 30 days.

## **OTHER MAINTENANCE - 3400**

- 3401 The Purchaser shall repair any damage to road surfaces that was specified under Subsection 3108. This repair includes restoring the roadway to the designed standard and replacement of surfacing with approved surface material. This repair is not limited to use of equipment specified in Subsection 3104.
- 3402 The Purchaser shall be permitted to remove ice and snow from roads authorized for use under this contract only when prior written approval has been secured from the Authorized Officer. The Purchaser shall submit a written request for permission to remove ice and snow in advance of the date operations are to begin.

Upon receiving written authorization for ice or snow removal, the Purchaser will perform the work according to the conditions and equipment requirements set forth in the authorization.

### **DECOMMISSIONING – 3500**

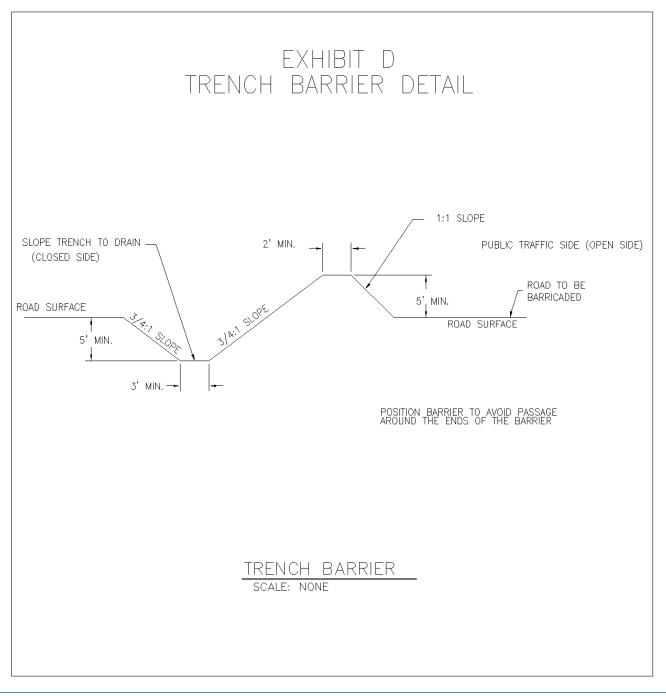
- 3501 Decommissioning shall consist of removing culverts, installing water bars, placement of slash, and blocking road from access by vehicles. This work is required for road acceptance under Section 18 of this contract.
- 3503 Decommissioning shall be performed on existing roads in accordance with these specifications, and as shown on the Exhibit D Trench Barrier and Waterbar Details at the following locations:

Road No	From Sta	To Sta.	Method of Decommissioning
Spur 1	0+00	8+85	Block and waterbar
Spur 2	0+00	2+45	Block and waterbar

- 3506 Stockpiled slash shall be used to protect exposed areas created by the Purchaser's decommissioning operations described in these sections. Slash shall be uniformly spread and placed without bunching. The operation shall produce a dense, uniform mat. Where slash is not available exposed soil areas shall be stabilized in accordance with Section 1800.
- 3508 Protect areas treated with slash placement from damage by Purchaser traffic or construction equipment. Damaged areas shall be repaired by the Purchaser.
- 3509 Access shall be blocked with barricades as shown on the typical detail sheet at locations listed in Section 3503.
- 3511 Water barring shall be done on designated roadways, turnouts, disturbed areas, and landings.
- 3513 Water bars shall be installed across full width of roadway at the spacing shown on the Exhibit D Waterbar Detail sheet.
- 3514 Protection of exposed surfaces shall be accomplished by placement of slash described in Subsection 3506 or placement of soil stabilization material in accordance with Section 1800 on designated roadways landings, cut banks, fill slopes, and other areas disturbed by the purchaser's decommissioning operations in accordance with these specifications and as shown in the plans.

Exhibit D ORR05-TS-2020.0005 Horse Play

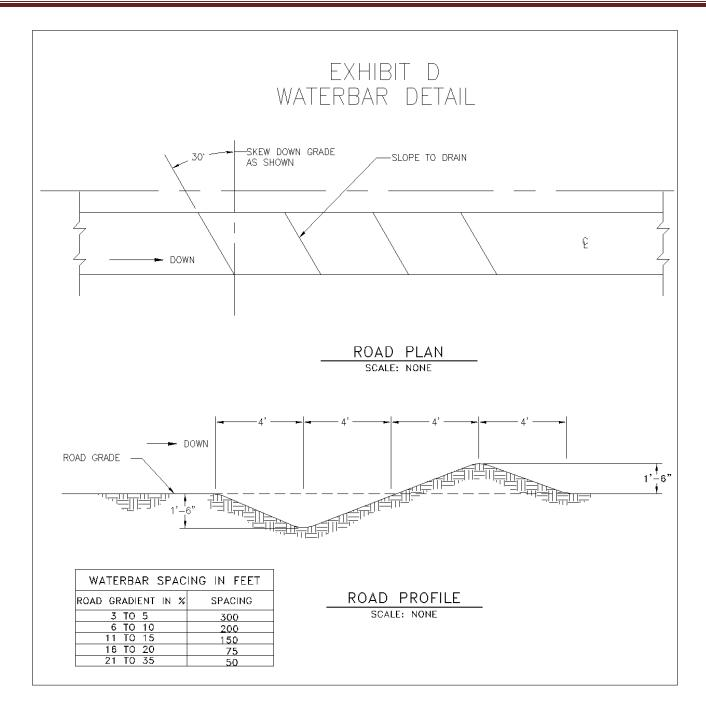
## **ROAD MAINTENANCE SPECIFICATIONS**



Rev 1-2012

Exhibit D ORR05-TS-2020.0005 Horse Play

## **ROAD MAINTENANCE SPECIFICATIONS**





# United States Department of the Interior Bureau of Land Management

**Timber Appraisal** 

Sale Name:Horse PlayBLM District:Roseburg DOContract #:ORR05-TS-2020.0005Sale Type:Advertised

Sale Date:Tuesday, May 19, 2020Unit of Measure:16' MBFContract Term:36 monthsContract Mechanis:5450-3Sale of Timber - Lump Sum

SBA Set-Aside

### Content

Timber Appraisal Summary Stumpage Summary Unit Summary Stump to Truck Transportation Engineering Allowances Other Allowances

Prepared By: Kehoe, Mark C - 2/3/2020 Approved By: Snider, Douglas A - 4/13/2020

## Legal Description of Contract Area

Land Status	County	Township	Range	Section	Subdivision	Meridian
0&C	Douglas	315	6W	25	N1/2, SW1/4, SW1/4SE1/4	Willamette

## **Species Totals**

Species	Net	Gross Merch	Gross	# of Merch Logs	# of Cull Logs	# of Trees
Douglas Fir	9,174.0	10,288.0	10,758.0	107,280	4,810	22,857
Grandfir	138.0	145.0	151.0	1,691	124	447
Incense-cedar	97.0	125.0	127.0	2,058	28	780
Ponderosa Pine	51.0	53.0	61.0	971	287	389
Sugar Pine	17.0	18.0	19.0	92	16	20
Western Hemlock	13.0	14.0	16.0	301	59	131
Totals	9,490.0	10,643.0	11,132.0	112,393	5,324	24,624

## **Cutting Area Acres**

<b>Regeneration Harvest Acres</b>	Partial Cut Acres	Right of Way Acres	Total Acres	Net Volume per Acre
226.0	19.0	2.0	247.0	38.4

#### Comments:

## Logging Costs

Stump to Truck Transportation	\$947,779.34 \$507,984.00
Road Construction	\$621,765.98
Maintenance/Rockwear	\$158,617.95
Road Use	\$18,342.25
Other Allowances	\$25,155.00
Total:	\$2,279,644.52
Total Logging Cost per MBF:	\$240.22

### **Utilization Centers**

Location	Distance	% of Net Volume
Riddle, OR	10.4 miles	7 %
Riddle, OR	10.4 miles	93 %

### Profit & Risk

Profit	10 %
Risk	3 %
Total Profit & Risk	<u> </u>

## **Tract Features**

Quadratic Mean DBH	18.0 in
Average GM Log	95 bf
Average Volume per Acre	38.4 mbf
Recovery	85 %
<u>Net MBF volume:</u>	
Green	9,490.0 mbf
Salvage	0 mbf
Export	0 mbf
Ground Base Logging:	
Percent of Sale Volume	3 %
Average Yarding Slope	15 %
Average Yarding Distance	95 ft
Cable Logging:	
Percent of Sale Volume	97 %
Average Yarding Slope	55 %
Average Yarding Distance	350 ft
<u>Aerial Logging:</u>	
Percent of Sale Volume	0 %
Average Yarding Slope	0 %
Average Yarding Distance	0 ft

### Cruise

Cruise Completed	January 2020
Cruised By	MK, SR, JC, CK, DS
Cruise Method	

3P of Douglas-fir and Incense-cedar. Two Stratas: Strata 1-DF up to 40" @ DBH (un-managed strata). Strata 2-DF & IC up to 32" (managed strata). Strata 3-100% All Minors and Private Volume. Strata 4-3-P of DF up to 42" for extra added acres.

Species	# of Trees	Net Volume	Pond Value	(-) Profit & Risk	(-) Logging Costs	(+) Marginal Log Value	Appraised Price/MBF		Appraised Value
Douglas Fir	22,857	9,174.0	\$453.04	\$58.90	\$240.22	\$0.41	\$154.30		\$1,415,548.20
Grandfir	447	138.0	\$361.16	\$46.95	\$240.22	\$0.00	\$74.00		\$10,212.00
Incense- cedar	780	97.0	\$534.03	\$69.42	\$240.22	\$0.00	\$224.40		\$21,766.80
Ponderosa Pine	389	51.0	\$250.02	\$32.50	\$240.22	\$0.00	\$25.00	*	\$1,275.00
Sugar Pine	20	17.0	\$271.14	\$35.25	\$240.22	\$0.00	\$27.20	*	\$462.40
Western Hemlock	131	13.0	\$336.60	\$43.76	\$240.22	\$0.00	\$52.60		\$683.80
Totals	24,624	9,490.0							\$1,449,948.20

## Stumpage Computation

\* Minimum Stumpage values were used to compute the Appraised Price/MBF (10% of Pond Value)

## Percent of Volume By Log Grade

Species	No. 1 & 2 Peeler	No. 3 Peeler	Special Mill	No. 2 Sawmill	No. 3 Sawmill	No. 4 Sawmill	Camp Run
Douglas Fir		1.0 %	4.0 %	63.0 %	30.0 %	2.0 %	

Species	Peeler	No. 1 Sawmill	Special Mill	No. 2 Sawmill	No. 3 Sawmill	No. 4 Sawmill	Camp Run
Grandfir				66.0 %	30.0 %	4.0 %	

Species	No. 1 Sawmill	No. 2 Sawmill	No. 3 Sawmill	No. 4 Sawmill	No. 5 Sawmill	No. 6 Sawmill	Camp Run
Incense-cedar							100.0 %

Species	No. 1 Sawmill	No. 2 Sawmill	No. 3 Sawmill	No. 4 Sawmill	No. 5 Sawmill	No. 6 Sawmill	Camp Run
Ponderosa Pine				44.0 %	51.0 %	5.0 %	

Species	No. 1 Sawmill	No. 2 Sawmill	No. 3 Sawmill	No. 4 Sawmill	No. 5 Sawmill	No. 6 Sawmill	Camp Run
Sugar Pine				85.0 %	15.0 %		

Species	Peeler	No. 1 Sawmill	Special Mill	No. 2 Sawmill	No. 3 Sawmill	No. 4 Sawmill	Camp Run
Western Hemlock				28.0 %	59.0 %	13.0 %	

## Marginal Log Volume By Grade

Species	Utility Cull	Peeler Cull
Douglas Fir	0	26

## Horse Play

## Unit Summary

# Unit: 1

Species	Net	Gross Merch	Gross	# of Trees
Douglas Fir	6,525.0	7,378.0	7,724.0	14,218
Grandfir	132.0	139.0	144.0	417
Incense-cedar	93.0	120.0	122.0	744
Ponderosa Pine	49.0	51.0	59.0	388
Sugar Pine	11.0	12.0	13.0	14
Western Hemlock	4.0	5.0	6.0	59
Totals:	6,814.0	7,705.0	8,068.0	15,840

## ORR05-TS-2020.0005

## Net Volume/Acre: 38.7 MBF

Regeneration Harvest	156.0
Partial Cut	19.0
Right of Way	1.0
Total Acres:	176.0

## Net Volume/Acre: 26.7 MBF

Regeneration Harvest	11.0
Partial Cut	0.0
Right of Way	0.0
Total Acres:	11.0

## Net Volume/Acre: 39.7 MBF

<b>Regeneration Harvest</b>	59.0
Partial Cut	0.0
Right of Way	1.0
Total Acres:	60.0

## Unit: 2

Species	Net	Gross Merch	Gross	# of Trees
Douglas Fir	292.0	304.0	304.0	1,783
Grandfir	1.0	1.0	1.0	2
Incense-cedar	1.0	1.0	1.0	9
Totals:	294.0	306.0	306.0	1,794

## Unit: 3

Species	Net	Gross Merch	Gross	# of Trees
Douglas Fir	2,357.0	2,606.0	2,730.0	6,856
Western Hemlock	9.0	9.0	10.0	72
Sugar Pine	6.0	6.0	6.0	6
Grandfir	5.0	5.0	6.0	28
Incense-cedar	3.0	4.0	4.0	27
Ponderosa Pine	2.0	2.0	2.0	1
Totals:	2,382.0	2,632.0	2,758.0	6,990

## Comments:

Daylighting Volume added to Unit 1.

## Stump to Truck Costs

Total Stump To Truck	Net Volume	\$/MBF
\$947,779.34	9,490.0	\$99.87

## Stump to Truck: Falling, Bucking, Yarding, & Loading

Yarding System	Unit of Measure	# of Units of Measure	\$/Unit of Measure	Total Cost	Remarks
Cable: Medium Yarder	GM MBF	260.0	\$278.15	\$72,319.00	For Thinning Portion of Unit 1
Wheel Skidder	GM MBF	306.0	\$137.24	\$41,995.44	For Ground Based Portions of Units 2
Track Skidder	GM MBF	90.0	\$108.10	\$9,729.00	For all Road Construction
Shovel	GM MBF	926.0	\$105.95	\$98,109.70	For Shovel Areas of Units 1 and 3
Cable: Medium Yarder	GM MBF	8,940.0	\$78.23	\$699,376.20	For Regen Portions of Units 1 and 3
Subtotal				\$921,529.34	

## Additional Costs

ltem	Unit of Measure	# of Units of Measure	\$/Unit of Measure	Total Cost	Remarks
Intermediate Support	Each	27.0	\$200.00	\$5,400.00	
Lift Tree	Each	149.0	\$100.00	\$14,900.00	
Subtotal				\$20,300.00	

## **Additional Moves**

Equipment	Unit of Measure	# of Units of Measure	\$/Unit of Measure	Total Cost	Remarks
Cable: Medium Yarder	Hour	10.0	\$150.00	\$1,500.00	
Loader	Hour	10.0	\$150.00	\$1,500.00	
Shovel	Hour	5.0	\$150.00	\$750.00	
Track Skidder	Hour	10.0	\$110.00	\$1,100.00	Landing Cat
Track Skidder	Hour	5.0	\$110.00	\$550.00	For Road Construction
Wheel Skidder	Hour	5.0	\$110.00	\$550.00	
Subtotal				\$5,950.00	

## Comments:

Track Skidder: Fuel @ \$3.35/Gallon, 2 cutters @ \$400.00/day, 5 loads/day @ 4.5 MBF/load \$108.10 x 90 MBF (16'GM) = \$9,729.00 For All Road Construction

Wheel Skidder Fuel @ \$3.35/Gallon, cutters @ \$400.00/day, 5 loads/day @ 4.5 MBF/load \$137.24 x 306 MBF (16'GM) = \$41,995.44 For all of Unit 2

Medium Tower: For Thinning Portion of Unit 1 Fuel @ \$3.35/Gallon, cutters @ \$400.00/day, 3 loads/day @ 4.5 MBF/load \$278.15 x 260 MBF (16'GM) = \$72,319.00

Medium Tower (for Regen) Fuel @ \$3.35/Gallon, cutters @ \$400.00/day, 10 loads/day @ 4.5 MBF/load \$78.23 x 8,940 MBF (16'GM) = \$699,376.20 For Cable Regen Portions of Units: 1 & 3

Shovel

Fuel @ \$3.35/Gallon, cutters @ \$400.00/day, no chaser, 5 loads/day @ 4.5 MBF/load \$105.95 x 929 MBF (16'GM) = \$98,109.70 For Portions of Units: 1 & 3

Additional Costs: Lift Trees: Approx. 149 Lift Trees @ \$100.00/tree = \$14,900.00

Intermediate Supports: Approx. 27 Intermediate Supports @ \$200.00/support = \$5,400.00

Additional Moves:

Med. Tower: 10 hrs. move-in/move-out @ \$150.00/hr = \$1,500.00Log Loader: 10 hrs. move-in/move-out @ \$150.00/hr = \$1,500.00Landing Cat: 10 hrs. move-in/move-out @ \$110.00/hr = \$1,100.00Wheel Skidder: 5 hrs. move-in/move-out @ \$110.00/hr = \$\$550.00Track Skidder: 5 hrs. move-in/move-out @ \$110.00/hr = \$550.00Shovel: 5 hrs. move-in/move-out @ \$150.00/hr = \$750.00Additional Moves Total: \$5,950.00 **Horse Play** 

## Transportation

Total	Net Volume	\$/MBF
\$507,984.00	9,490.0	\$53.53

Utilization Center	One Way Mileage	Description	Unit of Measure	# of Units	\$/Unit of Measure	Total Cost	% of Sale Volume
Riddle, OR	10.4	From weighted Midpoint to Utilization Center	Hour	367.2	\$95.00	\$34,884.00	7 %
Riddle, OR	10.4	From Weighted Midpoint to Utilization Center	Hour	4,980.0	\$95.00	\$473,100.00	93 %

### Comments:

Log Haul: Managed Areas: Loads: 687 GM MBF / 4.5 MBF/load = 153 loads RTM: (84 Min/load + 60 min delay)/ 60 min/hr = 2.4 hrs/load 2.4 hrs/load x 153 loads = 367.2 total Hours 367.2 hrs x \$95.00/hour = \$34,884.00

Un-managed timber haul: Loads: 9,956 GM MBF / 4.8 MBF/load = 2,075 loads RTM: (84 Min/load + 60 min delay)/ 60 min/hr = 2.4 hrs/load 2.4 hrs/load x 2,075 loads = 4,980 total Hours 4,980 hrs x \$95.00/hour = \$473,100.00

## **Engineering Allowances**

\$798,726.18 9,490.0 \$84.17	Total	Net Volume	\$/MBF
	\$798,726.18	9,490.0	\$84.17

Cost Item	Total Cost
Road Construction:	\$621,765.98
Road Maintenance/Rockwear:	\$158,617.95
Road Use Fees:	\$18,342.25

Horse P	Play
---------	------

## **Other Allowances**

Total	Net Volume	\$/MBF
\$25,155.00	9,490.0	\$2.65

## **Environmental Protection**

Cost item	Total Cost
Excavator move-in for subsoiling	\$450.00
Subsoiling	\$1,035.00
Equipment Cleaning (Landing Cat)	\$330.00
Equipment Cleaning (Track Skidder, 1 wheeled skidder	\$330.00
Equipment cleaning (1 loader, 1 shovel	\$330.00
Equipment Cleaning (excavator)	\$165.00
Equipment Cleaning (cable yarder and loader)	\$660.00
Subtotal	\$3,300.00

## Slash Disposal & Site Prep

Cost item	Total Cost
Burning Landing Piles	\$2,625.00
Burning Machine Piles	\$605.00
Landing Piling & Covering	\$13,125.00
Machine Piling	\$5,500.00
Subtota	l \$21,855.00

## Comments:

EQUIPMENT CLEANING: Cable Yarding Side: \$990.00 1 yarder, 1 loader @\$165/piece x 2 seasons = \$660.00 1 landing cat @ \$165/piece x 2 seasons = \$330.00

Ground Base Side: \$660.00 1 Track Skidder, 1 Wheel Skidder @ \$165/piece x 1 seasons =\$330.00 1 Loader and 1 shovel @ \$165/piece x 1 seasons = \$330.00

SKID TRAIL SUBSOILING: \$1,650.00 .41 miles of skid trails / .75 miles subsoiled/day = 1 days x 9 hrs/day = 9 hrs x \$115.00/hr = \$1,035.00 Move-in, 1 Move in @ 5 hrs. x \$90.00/hour = \$450.00 Equipment Cleaning, 1 Excavator @ \$165/piece = \$165.00

Slash Disposal: Landing Pile and Cover: \$13,125.00 Landing Machine Pile & Cover: 105 Ground Base & Cable landings @ \$125.00/landing = \$13,125.00 Landing Burning: \$2,625.00 (Buy Out \$ not included) Burning Landing Machine Piles: 105 Ground Base & Cable landings @ \$25.00/landing = \$2,625.00 Machine Pile and Cover: \$5,500.00 Machine Pile & Cover: 11 acres @ \$500.00/acre = \$5,500.00 Burning Machine Piles: \$605.00 (Buy Out \$ not included) Burning Machine Piles: 11 acres @ \$55.00/acre = \$605.00

Burning Buy Out: 21.5% Burning Landing Machine Piles: 105 Ground Base and Cable Landings @ \$25.00/Landing = \$2,625.00 = w/ admin fee: \$3,189.38 Burning Machine Piles: 11 acres @ \$55.00/acre = \$605.00 = w/ admin fee: \$735.08 Buy Out Total: \$3,924.46

#### UNITED STATES DEPARTMENT OF THE INTERIOR BUREAU OF LAND MANAGEMENT

Version: 6.1.0.23
Summary of All Roads and ProjectsUpdated: 11/20/2019T.S. Contract Name: Horse PlayTract No: 2020.0005Sale Date: May 19, 2020Prepared by: AlbinPh:Print Date: 1/15/2020 1:41:51 PMConstruction: 29.80 staSale Date: May 19, 2020
Improve: 0.00 sta Renov: 578.25 sta Decom: 0.00 sta Temp: 0.00 sta
200 Clearing and Grubbing: 4.5 acres
300 Excavation: 7,280 cy \$19,744.68 Haul < 500 ft: 3,860 sta-yds Haul > 500 ft: 0 yd-mi
400 Drainage:
500 Renovation: \$15,471.31 Blading 10.94 mi
700-1200 Surfacing:\$515,537.04 Commercial Quarry Name: All Rock 20,732 LCY
1300 Geotextiles: \$0.00
1400 Slope Protection: \$0.00
1800 Soil Stabilization: 0.0 acres \$0.00
1900 Cattleguards: \$0.00
2100 RoadSide Brushing: \$13,898.00 Mechanical Brushing: 26.7 acres
2300 Engineering: 0.00 sta\$0.00
2400 Minor Concrete: \$0.00
2500 Gabions: \$0.00
8000 Miscellaneous: \$14,483.70
Mobilization: Const. \$6,072.30 Surf. \$2,471.35 \$8,543.65
Quarry Development: \$0.00
Total: 9,490 mbf @ \$65.830/mbf = \$624,725.64
Notes: Quantities shown are estimates only and not pay items. Surfacing Quantities are loose cubic yards.

#### UNITED STATES DEPARTMENT OF THE INTERIOR BUREAU OF LAND MANAGEMENT

#### ROAD CONSTRUCTION SUMMARY

	1/ Const/Impr/Renov/Decom/Temp				2/ yd-miles haul 3/			Lin ft CMP		4/ Lin ft Polypipe			5/ Lin ft Downspout			6/ slide removal cy			
Road Number	Type 1/	Miles	Clear Grubb	Excav -ation	Drain -age	Reno- vation	Surf- acing	Geo- textile	Slope Protect	Soil Stabil	Cattle Guard	Rdside Brush	5	Minor Concrete	Gab- ions	Miscel- laneous	Mobil- ization	Quarry Develop	Sub- Total
30-6-35.0	R	5.88				\$8,365	\$201,131					\$5,821					\$3,125		\$218,442
31-6-24.0 A1	R	0.77	\$270			\$1,095	\$499					\$1,238					\$33		\$3,135
31-6-24.0 A2	R	1.93	\$337	\$398	\$4,122	\$2,746	\$113,781					\$3,061				\$8,080	\$1,850		\$134,375
31-6-25.0	R	0.28				\$398	\$15,207					\$456					\$231		\$16,293
31-6-25.1	R	0.77	\$513	\$568	\$8,474	\$831	\$55,118					\$1,238				\$3,950	\$950		\$71,642
31-6-26.0	R	1.28				\$1,821	\$71,181					\$2,019				\$2,454	\$1,090		\$78,565
31-6-36.0 A	R	0.04			\$3,390	\$214	\$3,088					\$65					\$81		\$6,838
31-6-36.0 B&C	C	0.35	\$11,382	\$13,770	\$1,695		\$32,957										\$741		\$60,544
SPUR 1	C	0.17	\$4,157	\$4,096	\$1,695		\$17,387										\$349		\$27,684
SPUR 2	C	0.05	\$1,012	\$912			\$5,190										\$94		\$7,208

Exhibit C ORR05-TS-2020.0005 Horse Play

## TIMBER SALE ROAD SPECIFICATIONS

## **TABLE OF CONTENTS**

SECTION	DESCRIPTION
100	General
200	Clearing and Grubbing
300	Excavation and Embankment
400	Pipe Culverts
500	Renovation and Improvement of Existing Roads
600	Watering
1000	Aggregate Base Course - Crushed Rock
1200	Aggregate Surface Course - Crushed Rock
1700	Erosion Control
1800	Soil Stabilization
2100	Roadside Brushing

Exhibit C ORR05-TS-2020.0005 Horse Play

## TIMBER SALE ROAD SPECIFICATIONS

## <u>GENERAL – 100</u>

#### 101 - Prework Conference(s):

A prework conference will be held prior to the start of new construction, improvement, renovation, quarry development, surfacing, and mulching operations. The Purchaser shall request the conference at least 48 hours prior to the time it is to be held. The conference will be attended by the Purchaser and/or his representatives, subcontractors and/or his or their representatives and the Authorized Officer and/or his representatives.

The purpose of the prework conference will be to review the required work, exhibits and specifications, and to establish a work schedule and a list of the Purchaser's representatives, and subcontractors.

102 - Definitions:

<u>AASHTO</u> - American Association of State Highway and Transportation Officials. Current editions of tests and specifications.

<u>Abrasion Resistance</u> - The ability of a fabric surface to resist wear by friction.

ACI - American Concrete Institute

<u>Apparent Opening Size (AOS)</u> - Number of the U.S. Bureau of Standard sieve (or its opening size in millimeters or inches) having openings closest in size to the diameter of uniform particles which will allow 5 percent by weight to pass through the geotextile material when shaken in a prescribed manner. This is also referred to as Equivalent Opening Size (EOS).

<u>ASTM</u> - American Society for Testing and Materials.

<u>Base Course</u> - Surfacing structure consisting of crushed gravel or stone, crushed sandstone, pitrun rock, bank or river-run gravels, etc., to provide support and, in the event no surface course is placed, the running surface for traffic load.

BLM - Bureau of Land Management

Borrow - Excavated material required for embankments and other portions of the work.

<u>Burst Strength</u> - The resistance of a geotextile material to rupture from pressure applied at right angles to the plane of the geotextile material under specified conditions, usually expressed as the amount of pressure causing failure. Rupture or burst results from tensile failure of the geotextile material.

<u>Culvert</u> - A pipe, pipe-arch, arch, or box structure constructed of metal, concrete, plastic or wood which provides an opening under the roadway primarily for the conveyance of liquids, pedestrians or livestock.

<u>Curve Widening</u> - Widening required on inside of curves to accommodate long log and equipment hauling trucks.

<u>Embankment</u> - A structure of soil, aggregate, or rock material placed on a prepared ground surface and constructed to subgrade.

<u>End Haul</u> - Excavated material moved, other than by dozer, to an embankment or waste area to prevent sidecasting material outside of the road prism.

<u>Excess Excavation</u> - Material from the roadway in excess of that needed for construction of the designed roadway (waste).

<u>Grab Tensile Strength</u> - A modified tensile strength of a geotextile material. The strength of a specific width of geotextile material together with the additional strength contributed by adjacent areas. Typically, grab strength is determined on a 12-inch-wide strip of geotextile material, with the tensile load applied at the midpoint of the geotextile material width through 1-inch-wide jaw faces.

<u>Grading</u> - Leveling to grade, shaping and smoothing of a road subgrade; the shaping of roadside ditches as to grade and contour. In some instances includes smoothing of the cut bank.

<u>Nonwoven Geotextile Material</u> - A textile structure produced by bonding or interlocking of fibers, or both, accomplished by mechanical or chemical means.

<u>Overhaul</u> - Distance excavated material is transported in excess of the distance included in the cost for excavation.

<u>Penetration Resistance</u> - The geotextile material property determined by the force required to penetrate a geotextile material with a sharp pointed object. Initial penetration is by separating the fibers. Further penetration is essentially a tearing process.

<u>Percent Open Area</u> - The net area of a geotextile material that is not occupied by geotextile material filaments, normally determinable only for woven and nonwoven geotextile material having distinct, visible, and measurable openings that continue directly through the geotextile material.

<u>Permeability</u> - The geotextile material property which permits water to be transmitted in the longitudinal or transverse planes of the geotextile material.

Pioneer Road - Temporary construction access built along the route of the project.

<u>Piping</u> - The process by which soil particles are washed in or through pore spaces in drains and filters or poorly compacted fill/backfill material.

<u>Plans</u> - The approved drawings, or exact reproductions thereof which show the locations, character, dimensions, and details of the work to be done.

<u>Pore Size</u> - The size of an opening between geotextile material filaments; apparent opening size (AOS) is used to quantify this geotextile material property.

<u>Puncture Resistance</u> - The geotextile material property determined by the force required to penetrate a geotextile material with a blunt object. Failure results in a tearing of the geotextile material.

<u>Purchaser</u> - The individual, partnership, joint venture, or corporation contracting with the Government under the terms of a Timber Sale Contract and acting independently or through their, or its agents, employees, or contractors.

<u>Reasonably Close Conformity</u> - Compliance with reasonable and customary manufacturing and construction tolerances where working tolerances are not specified.

<u>Reinforcement</u> - Strengthening of concrete with iron bars or mesh: geotextile with geotextile material inclusion: subgrade with aggregate: etc.

<u>Roadbed</u> - The graded portion of the road within top and side slopes, prepared as a foundation for the pavement structure and shoulders.

Road Centerline - The longitudinal center of a roadbed.

<u>Road Improvement</u> - Work done to an existing road which improves it over its original design standard.

Exhibit C ORR05-TS-2020.0005 Horse Play

## TIMBER SALE ROAD SPECIFICATIONS

Road Renovation - Work done to an existing road which restores it to its original design.

<u>Roadway</u> - The portion of a road within limits of construction. Usually from the toe of the fill slope to a point where the cut slope intersects natural ground line. Synonym - road prism.

<u>Scale</u> - In quarrying, consists of the removal of loose or overhanging rock adhering to the solid face after a shot or a round of shots has been fired.

<u>Scarification</u> - The process of loosening or breaking up of the surface layer of soil or road, usually to a specified depth.

<u>Separation</u> - Function of geotextile material as a partition between adjacent materials to prevent mixing of those materials.

<u>Shoulder</u> - The portion of the roadbed contiguous with the traveled way designed for accommodation of stopped vehicles, safety, and lateral support of base and surface courses.

Slash – All material (brush, limbs, tops, unmerchantable stems, and chunks) severed or knocked over as a result of clearing or brushing opperations.

<u>Slash Mulch</u> – A mulch consisting of clearing, grubbing, or logging debris, commonly used for road decommissioning. If slash mulch is not available, other mulches may be substituted as described in sections 1800 and 3500 of this contract.

Spalls - Flakes or chips of stone.

<u>Specifications</u> - A general term applied to all directions, provisions, and requirements pertaining to performance of the work.

<u>Specific Gravity</u> - The ratio of the density of a material to the density of water obtained by weighing known volumes of both items in air. A specific gravity less than one implies that the material will float.

<u>Structures</u> - Bridges, culverts, catch basins, retaining walls, underdrains, flumes, splash pads, downspouts, and other project features which may be involved in the work and not otherwise classified in these specifications.

<u>Subbase</u> - Reinforcement of the subgrade with large particles of pitrun rock or crushed stone. Usually confined to roads having wet subgrades or subgrades with weak support characteristics.

<u>Surface Course</u> - Top layer of a road structure consisting of finely crushed gravels or asphalt designed to provide a smooth running surface for traffic load.

<u>Subgrade</u> - The top surface of a roadbed upon which the traveled way and shoulders are constructed.

<u>Tensile Strength</u> - The strength shown by a geotextile material subjected to tension as distinct from torsion, compression, or shear.

<u>Tensile Stress - Strain Modulus</u> - A measure of the resistance to elongation under stress. The ratio of the change in tensile stress to the corresponding change in strain.

<u>Tensile Test</u> - A test which subjects geotextile material to tensile forces and measures resultant stresses and strains.

Timber - Standing trees, downed trees, or logs which can be measured in board feet.

<u>Traveled Way</u> - The portion of the roadbed used for the movement of vehicles, exclusive of shoulders.

<u>Typical Cross Sections</u> - Cross-sectional plane of a typical roadway; showing natural ground line and designed roadway in relation to cut and fill, through cut, and through fill.

<u>Turnout</u> - Extra widening of the roadbed at appropriate intervals on single-lane roads for passing purposes.

<u>Ultraviolet (UV) Radiation Stability</u> - The ability of geotextile material to resist deterioration from exposure to sunlight.

<u>Unaged Cloth</u> - Cloth in condition received from the manufacturer or distributor.

<u>Woven Geotextile Material</u> - A textile structure comprising two or more sets of filaments of yarns interlaced in such a way that the elements pass each other at essentially right angles with one set of elements parallel to the geotextile material axis.

102a - Tests Used in These Specifications:

AASHTO T 11 Quantity of rock finer than No. 200 sieve.

### AASHTO T 27

Sieve analysis of fine and coarse aggregate using sieves with square openings; gradation.

### AASHTO T 89

Liquid limit of material passing the No. 40 sieve. Water content at which the soil passes from a plastic to a liquid state.

### AASHTO T 90

Plastic limits and plasticity index of soil.

- a. Plastic limit lowest water content at which the soil remains plastic.
- b. Plasticity index range of water content, within which the material is in a plastic state. Numerical difference between the liquid and plastic limits of the soil.

### AASHTO T 96

Resistance to abrasion of small size coarse aggregate by use of the Los Angeles machine.

### AASHTO T 99

Relationship between soil moisture and density of soil. Method A - 4" mold, soil passing a No. 4 sieve 25 blows/layer & 3 layers. Method C - 4" mold, soil passing a 3/4 inch sieve 25 blows/layer & 3 layers. Method D - 6" mold, soil passing a 3/4 inch sieve. 56 blows/layer & 3 layers.

<u>AASHTO T 119</u>

Slump of hydraulic cement concrete.

<u>AASHTO T 152</u>

Air content of freshly mixed concrete.

### AASHTO T 166

Specific Gravity of compacted Bituminous Mixtures.

## AASHTO T 176

Shows relative portions of fine dust or claylike materials in soil or graded aggregate.

## <u>AASHTO T 180</u>

(OSHD 106-71) moisture density relationship of soil same as AASHTO T 99 proctor but uses a 10-lb rammer & 18-in drop height.

#### <u>AASHTO T 191</u>

Sand Cone. Density of soil in place: For subgrade use 6-inch or 12-inch cone. For rock surfacing for 1-1/2-inch minus to 3-inch minus use 12-inch cone.

#### AASHTO T 205

Rubber balloon. Density of soil in place. Use for compacted or firmly bonded soil.

### AASHTO T 209

Maximum Specific Gravity of Bituminous Paving Mixtures.

AASHTO T 210

Durability of aggregates based on resistance to produce fines.

AASHTO T 224

Correction for coarse particles in the soil.

AASHTO T 238

Density of Soil and Soil-Aggregate in place by nuclear methods.

#### AASHTO T 248

Reducing field samples of aggregate to testing size by mechanical splitter, quartering, or miniature stockpile sampling.

#### <u>ASTM D 4564</u>

Determination of relative density of cohensionless soils.

#### DMSO (dimethyl sulfide)

Determines volume of expanding clays in aggregates. Usually associated with marine basalts.

- 103 Compaction equipment shall meet the following requirements:
- 103a <u>Padded Drum (Tamping) Rollers.</u> The unit shall consist of a drum with pads, be either self propelled or towed by a tractor, and capable of operating at a speed of 6 mph. The drum shall be no less than 48 inches in diameter over the pads and not less than 60 inches in width. The pads shall have a minimum height of 3 inches, and a face area of not less than 14 square inches. The weight at drum shall be no less than 8000 lb.

103b - <u>Sheepfoot (Tamping) rollers.</u> A tamping roller unit shall consist of two watertight metal drums mounted in frames in such manner as to be fully oscillating, together with a tractor having sufficient weight and power under actual working conditions to pull the roller drums at a minimum speed of 2.5 miles per hour. The drums shall be no less than 60 inches in diameter and no less than 54 inches in length, measured at the drum's surface, and shall be studded with tamping feet projecting not less than 7 inches from the face of the drums.

The distance between circumferential rows of tamper feet shall be such that the diagonal distance from any foot to the nearest foot in each adjacent row shall be not more than 12 inches. The cross-sectional area of the face of each tamper foot, measured perpendicular to the axis of the stud, shall be not less than 5-1/2 square inches nor more than 8 square inches.

The weight of the tamping-roller unit shall be such as to exert a minimum pressure of 250 pounds per square inch on the ground area in contact with the tamping feet, and the roller shall be so designed that the weight may be increased to exert a pressure up to 500 pounds per square inch on the ground area in contact with the tamping feet. The ground pressure shall be determined by dividing the total weight of the roller unit, not including the weight of the tractor, by the total cross-sectional area of the tamping feet in one row of tamping feet parallel to the axis of the roller.

- 103c <u>Smooth-wheel power rollers.</u> Smooth-wheel power rollers shall either be of the 3-wheel type, weighing not less than 10 tons, or of the tandem type, 2-wheel or 3-wheel, weighing not less than 8 tons. Smooth-wheel roller shall provide compression of 325 pounds per linear inch of width of rear wheels or drum.
- 103d <u>Pneumatic-tired rollers.</u> Pneumatic-tired rollers shall be of the double-axle type equipped with pneumatic tires each of equal size and type. The spacing between the sidewalls of adjacent tires shall not exceed 5 inches and the rear tires shall be staggered in relation to the front tires. The rolling width of the unit shall be not less than 60 inches, exclusive of the power unit. The roller shall be so constructed that the contact pressure is uniformly distributed on all of the tires, and the tires shall be inflated to maintain the air pressure in the several tires within a total tolerance of 5 pounds per square inch. The roller shall be so constructed that the total weight shall be between 1,000 and 2,000 pounds per tire. The actual operating weight of the rollers shall be as ordered by the Authorized Officer.

Each pneumatic-tired roller shall be drawn by equipment having sufficient power and weight under normal working condition to pull the roller at a minimum speed of 5 miles per hour, or it may be self-propelled to obtain a minimum speed of 5 miles per hour.

- 103e <u>Grid roller.</u> A grid roller shall consist of two or more cylindrical drums independently mounted on a common shaft in a rigid frame. Each drum shall have a minimum outside diameter of 5 feet and a minimum width of 2 feet 6 inches. The overall width of the roller exclusive of frame shall be not less than 5 feet 6 inches of which not more than 6 inches shall be used for center spacing between two roller drums. The face of the drums shall have the appearance of woven open-mesh made by interlacing bars of not less than 1-1/4 inches nor more than 1-3/4 inches diameter space spaced on 4-1/2 inches to 5-1/2 inches center. Net opening between the bars shall be not less than 3 inches nor more than 4 inches. The roller shall be so constructed that counterweights can be used to adjust the gross weight of the roller to not less than 27,000 pounds. The grid roller shall be drawn by a power unit capable of propelling the fully loaded roller through 6 inches of loose embankment material at a speed of at least 4 miles per hour.
- 103f <u>Vibratory roller.</u> The drum diameter shall be not less than 48 inches, the drum width not less than 58 inches, and have a turning radius of 15 feet or less. Vibration frequency shall be regulated in steps to 1400, 1500, and 1600 vibrations per minute (VPM), corresponding to engine speeds of 1575, 1690, and 1800 RPM. The centrifugal force developed shall be 7 tons at 1600 RPM. It shall be activated by a power unit of not less than 25 horsepower. The vibratory roller shall be self-propelled or drawn by a vehicle of sufficient horsepower to enable the unit to travel through a loose layer of material at a speed ranging from 0.9 mile to 1.8 miles per hour, as directed by the Authorized Officer.

The towing vehicle and roller or self-propelled unit meeting the above requirements shall be considered a vibratory roller unit.

- 103g <u>Vibratory compactor</u>. Vibratory compactors shall consist of multiple or gang-type compacting units or pads with a minimum variable width of 2 feet. It shall be self-contained and capable of compacting material as required.
- 103h Drum drive self-propelled vibratory grid roller. The unit shall consist of one cylindrical drum with a drum diameter of not less than 56 inches, nor more than 66 inches and the drum width shall be 84 inches. Vibratory frequency shall be regulated in seeps from 1200 to 1800 vibrations per minute (VPM), and the centrifugal force developed shall be at least 40,000 pounds at 1800 RPM. The

vibratory grid roller shall be self-propelled and have a power unit of not less than 112 horsepower. The "grid" design shall be a herringbone or z-bar pattern around the circumference of the drum. The grid bars shall be 1 inch in height and spaced not more than 8-1/2 inches apart.

103i - <u>Other.</u> Compaction equipment approved by the Authorized Officer.

## **CLEARING AND GRUBBING - 200**

- 201 This work shall consist of clearing, grubbing, removing and disposing of vegetation, debris, surface objects, and protruding obstructions within the clearing limits in accordance with these specifications and conforming to the lines, grades, dimensions and typical cross sections shown on the plans.
- 201a This work shall consist of clearing, grubbing, removing and disposing of vegetation, debris, surface objects, and protruding obstructions from borrow pits, quarries, channel changes, stockpile sites, etc., in accordance with these specifications .
- 202 Where clearing limits have not been staked, established by these specifications or shown on the plans, the limits shall extend 10 feet back of the top of the cut slope and 5 feet out from the toe of the fill slope.
- 202a Where clearing limits for structures have not been staked or shown on the plans, the limits shall extend 10 feet out from the outside edge of the structure.
- 202b Where clearing limits for borrow pits, or quarries, stockpile sites, channel changes, and ditches have not been staked or shown on the plans, the limits shall extend 10 feet back of the top of the cut slope and 5 feet outside of the outside slope lines.
- 203 Clearing shall consist of the removal and disposal of trees, logs, rotten material, brush, and other vegetative materials and surface objects in accordance with these specifications and within the limits established for clearing as specified under Subsections 202, 202a, 202b, and as shown on the plans.
- 203a Brush under 2 feet in height need not be cut within the limits established for clearing.

- 203c Disposal of logs from private timber cleared within the limits established as staked on the ground shall consist of decking at a location designated by the Authorized Officer.
- Grubbing shall consist of the removal and disposal of stumps, roots, and other wood material embedded in the ground and protruding obstacles remaining as a result of the clearing operation in accordance with Subsections 204a, 204b, 204c, and 204d.
- 204a Stumps, including those overhanging cut banks, shall be removed within the required excavation limits.
- Stumps and other protruding objects shall be completely removed within the limits of required embankments having heights of less than 4 feet. When authorized, stumps and other nonperishable objects may be left provided they do not extend more than 6 inches above the existing ground line.
- 204c On excavated areas, roots and embedded wood shall be removed to a depth not less than 6 inches below the subgrade.
- On areas to be occupied by embankments having heights greater than 4 feet, no stump or portion thereof shall remain within 3 feet of embankment subgrades or slope surfaces after grubbing is completed.
- 205 Clearing and grubbing debris shall not be placed or permitted to remain in or under road embankment sections.
- Disposal of clearing and grubbing debris shall be by piling or scattering over government owned lands outside of established clearing limits in a manner acceptable to the Authorized Officer. The areas for such scattering or piling shall have the prior approval of the Authorized Officer. Piled slash may be re-used as mulch during road decommissioning.
- 210a Disposal of clearing and grubbing on non-government property by scattering this material outside of clearing limits will be permitted provided the Purchaser obtains a written permit from the property owner on whose property the disposal is to be made. The Purchaser shall furnish the Authorized Officer a certified copy of the permit and a written release from the property owner absolving the Government from responsibilities in connection with the disposal of debris on said property.

- 212 No grading will be permitted prior to completion and approval by the Authorized Officer of the required clearing and grubbing work, except that stump grubbing may proceed with the excavation of the road prism.
- 213 No clearing or grubbing debris shall be left lodged against standing trees.

## **EXCAVATION AND EMBANKMENT - 300**

- This work shall consist of excavating, overhaul, placement of embankments, backfilling, borrowing, leveling, ditching, grading, insloping, outsloping, crowning and scarification of the subgrade, compaction, disposal of excess and unsuitable materials, and other earth-moving work in accordance with these specifications and conforming to the lines, grades, dimensions, and typical cross sections shown on the plans.
- 302 Excavation shall also consist of the excavation of road and landing cut sections, borrow sites, backfilling, leveling, ditching, grading, compaction, and other earth moving work necessary for the construction of the roadway in accordance with these specifications and conforming to the lines, grades, dimensions, and typical cross sections shown on the plans and as marked on the ground with stakes or metal tags.
- Suitable material removed from the excavation shall be used in the formation of embankment subgrade, shoulders, slopes, bedding, backfill for structures, and for other purposes as shown on the plans.
- 305 Embankment construction shall consist of the placement of excavated and borrowed materials, backfilling, leveling, grading, compaction, and other earthmoving work necessary for the construction of the roadway and landings in accordance with these specifications and conforming to the lines, grades, dimensions, and typical cross sections shown on the plans.
- 305a Material used in the construction of embankment sections shall be free of stumps, cull logs, brush, muck, sod, roots, frozen material, and other deleterious materials and shall be placed and compacted as specified.

- 305b Embankment materials shall be placed in successive parallel layers on areas cleared of stumps, cull logs, brush, sod, and other vegetative and deleterious materials, except as provided under Subsection 204. Roadway embankments of earth material shall be placed in horizontal layers not exceeding 12 inches in depth.
- 305c Embankments formed of material containing less than 25 percent rock not larger than 8 inches in the greatest dimension shall be placed in 12-inch layers. Material containing more than 25 percent rock not larger than 12 inches in the greatest dimension shall be placed in successive layers not exceeding 2 feet in thickness. Individual rocks and boulders greater than 12 inches in diameter may be used to construct 2 foot embankment layers, provided they are carefully distributed, with interstices filled with fine material to form a dense and compact mass.
- Where embankments are constructed predominantly of blasted rock material, depth of layers shall not exceed 4 feet. Rock fragments having dimensions greater than 4 feet will be permitted provided that they have no dimensions greater than 6 feet and that clearance between adjacent fragments is adequate for the placing and compacting of material in horizontal layers as specified, and that no part of the larger fragments comes within 4 feet of subgrade.
- Layers of embankment, selected borrow, final subgrade, and selected roadway excavation material as specified under Subsections 305a, and 305b shall be moistened or dried to a uniform optimum moisture content suitable for maximum density and compacted to full width with compacting equipment conforming to requirements of Subsections 103f and 103i.
- 306a Optimum moisture content shall be determined by hand clump test i.e., where a soil sample forms a firm ball by hand that does not crumble, free moisture is not visible on the surface, and material does not squeeze between fingers.
- 306b Minimum compaction for each layer of embankment, selected borrow, and selected roadway excavation material placed at optimum moisture shall be a minimum of 8 complete passes or until visual displacement ceases.

...

- In the case of rock fills, placement of material in layers is not required and such material may be placed by end-dumping or other methods approved by the Authorized Officer provided that the rock be reasonably prevented from escaping beyond the embankment toe.
- 312 When material, except solid rock, encountered in cuts at subgrade, is suitable for use in forming the finished roadbed, the top 6-inch layer of the subgrade shall be thoroughly scarified for the full width of the roadbed. Roots, sod, and other deleterious material or stones that will not pass a 6-inch square opening shall be removed. The scarified material shall be processed to the optimum moisture content suitable for maximum density and compacted in accordance with Subsection 306.
- In cut areas where solid rock is encountered at, or near subgrade, the rock shall be excavated to a minimum depth of 6 inches below subgrade elevation and the excavated area backfilled with suitable material. The backfill material shall be processed to the optimum moisture content suitable for maximum density and compacted to full width in accordance with the requirements of Subsection 306.
- Ditches shall conform to the slope, grade, dimensions, and shape of the required cross section shown on the plans. Roots, stumps, rocks, and other projections shall be removed to form smooth, even slopes.
- Excess excavated, unsuitable, or slide materials shall not be disposed of on areas where the material will encroach on a stream course or other body of water. Such materials shall be disposed of in accordance with Subsection and 321c. Materials not disposed of in this manner shall be retrieved and disposed of at the Purchaser's expense and at the direction of the Authorized Officer.
- 321b Excess construction material as specified under Subsection 321 shall be loaded, hauled, and disposed of at a designated disposal site or used as embankment for designated roadbeds as shown on the plans.
- 321c End-dumping will be permitted for the placement of excess materials under Subsection 321 in designated disposal areas or within areas approved by the Authorized Officer. Watering, rolling, and placement in layers are not required.

Materials placed shall be sloped, shaped, and otherwise brought to a visible condition acceptable to the Authorized Officer.

- Excavated material shall not be allowed to cover boles of standing trees to a depth in excess of 2 feet on the uphill side.
- 327 The finished grading shall be approved by the Authorized Officer in segments. The Purchaser shall give the Authorized Officer 3 days notice prior to start of surfacing operations.

## PIPE CULVERTS - 400

- This work shall consist of furnishing and installing pipe culverts and other erosion control devices in accordance with these specifications and conforming to the lines, grades, dimensions, and typical cross sections shown on the plans. Individual lengths and locations are approximate; final lengths and locations will be determined by the Authorized Officer upon completion of the roadbed and upon installation of the appurtenance structures. Additional pipe and erosion control devices may be required at the option of the Authorized Officer, in which case a reduction in the total purchase price shall be made to offset the cost of furnishing and installing such items. Costs will be based upon the unit prices set forth in the current BLM Timber Appraisal Production Cost Schedule.
- Grade culverts shall have a gradient of 2 percent to 4 percent greater than the adjacent road grade. Grade culverts shall be skewed down grade 30 degrees as measured from the perpendicular to the centerline unless otherwise specified on the plans.
- 405b Corrugated-aluminum-alloy pipe culverts and pipe-arch culverts shall conform to the requirements of AASHTO M 196.
- 405e Corrugated-polyethylene pipe for culverts 12-inch through 36-inch diameter shall meet the requirements of AASHTO M 294.
- 406 Coupling bands shall conform to the requirements of AASHTO M 36 and AASHTO M 218 or AASHTO M 274 with the exception of band widths and the

Rev 1-2012

"Hugger"-type band which shall conform to the details, dimensions, and typical diagram shown on the plans.

- 406a "Hugger"-type coupling bands shall only be used with annular corrugated pipe and pipe-arch culverts, or helically corrugated pipe and pipe-arch culverts having annular reformed ends. Annular reformed ends shall consist of two annular corrugations.
- Special sections, such as elbows, branch connections, and flared-end sections, shall be of the same gauge as the pipe to which they are joined, and shall conform to the requirements of AASHTO M 36 and AASHTO M 218 or AASHTO M 274.
- Pipe culverts and pipe-arch culverts shall be placed on the bed starting at the downstream end with the inside circumferential laps pointing downstream and with the longitudinal laps at the side or quarter points. Coupling bands of the type required under these specifications shall be installed so as to provide the circumferential and longitudinal strength necessary to preserve the pipe alignment, prevent separation of the pipe sections, and minimize infiltration of fill material.
- 410 Pipe shall be unloaded and handled with reasonable care. If the Authorized Officer determines any structure is damaged to the extent that it is unsuitable for use in the road construction, it shall be replaced at the Purchaser's expense.
- 411 Trenches necessary for the installation of pipe culverts shall conform to the lines, grades, dimensions, and typical diagram shown on the Culvert Installation Detail Sheet.
- Where ledge rock or boulders are encountered, they shall be excavated a minimum of 10 inches below the invert grade for a width of at least 2 feet on each side of the pipe and shall be backfilled with compacted select fill material.
- 412a Where soft or spongy soils are encountered, they shall be excavated a minimum of 2 feet below the invert grade for a width of at least one pipe diameter on each side of the pipe and shall be backfilled with compacted select fill material.

- 413 Pipe culverts shall be bedded on select fill material, having a depth of not less than 6 inches as shown on plans. Foundation material shall be of uniform density throughout the length of the structure and shall be shaped to fit the pipe.
- 416 Select fill material for pipe culverts shall be fine readily compactable soil, or crushed rock material in accordance with Section 1204 gradation C, as shown on the plans.
- 417 For pipe culverts:

Side-fill material conforming to the requirements of Subsection 416 shall be placed and compacted under the haunches of the pipe, and shall be brought up evenly and simultaneously on both sides of the pipe to 1 foot above the pipe, in layers not exceeding 6 inches in depth and 1 pipe diameter/span, or a minimum of 2 feet in width each side of, and adjacent to, the full length of the pipe barrel. Each layer shall be moistened or dried to a uniform moisture content suitable for maximum compaction and immediately compacted by approved hand or pneumatic tampers as specified in Subsection 306.

- 418 Side fills beyond the compaction limits specified under Subsection 417 shall be compacted as specified under Section 300.
- The pipe culvert after being bedded and backfilled as required by these specifications shall be protected by a 1-foot cover of fill before heavy equipment is permitted to cross the drainage structures. Removal of the protection fill shall be as directed by the Authorized Officer.
- 423 Construction of catch basins conforming to lines, grades, dimensions and typical diagrams shown on the plans, shall be required for culverts.
- 424 Construction of splash pads conforming to lines, grades, dimensions and typical diagram shown on the plans, shall be required for grade culverts.
- 427 Record culvert sizes, lengths and location actually installed on a copy of the culvert list. This culvert list shall be furnished to the Authorized Officer.

- 428 Remove and dispose of old culverts in a legal manner, and for any fees required. The Purchaser shall remove the old culverts from the work site prior to road acceptance.
- Keep the excavation site dewatered so that the installation of culverts is completed under dry conditions. Dispose of excess water in a manner that will avoid damage to adjacent property. Diversion streams shall not be returned to the natural channel until all in-stream work has been completed.

### **RENOVATION AND IMPROVEMENT OF EXISTING ROADS - 500**

- 501 This work shall consist of reconditioning and preparing the roadbed and shoulders, installing culverts and splash pads, minor excavation and/or embankment, cleaning and shaping drainage ditches, brushing vegetation from cut and embankment slopes, daylighting, cleaning and repairing drainage structures of existing roads in accordance with these specifications, as shown on the plans, and as marked on the ground with stakes or metal tags.
- 501a This work shall include the removal and disposal of slides in accordance with these specifications.
- 502 The existing road surface shall be bladed and shaped to the lines, grades, dimensions, and typical cross sections shown on the plans and as marked on the ground with stakes or metal tags.
- 502a Rocks larger than 4 inches in maximum dimension shall be removed from the scarified layers of the roadbed. Material so removed will not be permitted to remain on road shoulders or in ditches.
- 502b Drainage ditches shall be bladed and shaped in accordance with the lines, grades, dimensions, and typical cross sections shown on the plans.
- 504 Existing road surface shall be uniformly moistened or dried to the optimum moisture content suitable for maximum density and compacted to full width with equipment conforming to requirements of Subsection103f and 103i.

- 504a Minimum compaction required shall be a minimum of 8 passes over each fullwidth layer, or until visual displacement ceases.
- 506 The inlet end of existing drainage structures shall be cleared of vegetative debris and boulders that are of sufficient size to obstruct normal stream flow. Pipe inverts shall be cleared of sediment and other debris lodged in the barrel of the pipe. The outflow area of pipe structures shall be cleared of rock and vegetative obstructions which will impede the structure's designed outflow configuration. Catch basins shall conform to the lines, grade, dimensions, and typical diagram shown on the plans.
- 509 The finished grading shall be approved by the Authorized Officer 1 day prior to surfacing operations. The Purchaser shall give the Authorized Officer 3 days notice prior to final inspection of the grading operations.
- 510 Unless otherwise shown on the plans, daylighting shall include removing shrubs and trees within 33 feet from the centerline of existing roads, as shown on the plans and marked on the ground, in accordance with Section 200 (Clearing and Grubbing).
- Note: The distance from the road centerline to the clearing limits posted on the ground may vary. Daylighting operations are only required within 33 feet of road centerline or up to the posted clearing limits, whichever is closest to the centerline of the road.
- 510b Unless otherwise shown on the plans, stumps located within 5 feet of the edge of road shall be cut to a maximum height of 4 inches above the ground surface or above obstructions such as rocks.
- 510c Unless otherwise shown on the plans, trees reserved from cutting are marked with orange paint, and shall be limbed to a minimum height of 14 feet above the running surface of the roadway.
- 510d All slash generated during daylighting operations shall be piled and covered with plastic sheeting in accordance with Section 42(F)(1) of the contract.

# WATERING - 600

- 601 This work shall consist of furnishing and applying water required for the compaction of embankments, roadbeds, backfills, base courses, surface courses, finishing and reconditioning of existing roadbeds, laying dust, or for other uses in accordance with these specifications.
- 602 Water, when needed for compaction or laying dust, shall be applied at the locations, in the amounts, and during the hours as directed by the Authorized Officer. Amounts of water to be provided will be the minimum needed to properly execute the compaction requirements in conformance with these specifications, and for laying dust during work periods.
- 603 Water trucks used in this work shall be equipped with a distributing device of ample capacity and of such design as to ensure uniform application of water on the road bed.
- 605 The Purchaser shall secure the necessary water permits and pay all required water fees for use of water sources selected by the Purchaser and approved by the Authorized Officer.

# AGGREGATE BASE COURSE - 1000 CRUSHED ROCK MATERIAL

- 1001 This work shall consist of furnishing, hauling, and placing one or more lifts of crushed rock material on roadbeds and landings approved for placing crushed rock material, in accordance with these specifications and conforming to the dimensions and typical cross sections shown on the plans. Material not conforming to these specifications will be rejected and shall be removed from the road at the purchaser's expense.
- 1002a Crushed rock materials may be obtained from commercial sources selected by the Purchaser at his option and expense providing that the rock materials selected comply with the specifications in this section.

- 1002b In accordance with Subsections 1005, 1006, and 1006a, the following test reports for crushed rock material shall be submitted to, and approved by, the Authorized Officer, prior to delivery and placement of aggregate: AASHTO T96, AASHTO T210, and DMSO. Tests must have been conducted within the last 365 days and be for the same quarry shot that the crushed rock is coming from. New tests must be performed if there is a new shot, or other change in the material being supplied to the crusher.
- 1002c In accordance with Subsection 1004, the following test reports for crushed rock material shall be submitted to and approved by the Authorized Officer, prior to delivery and placement of aggregate: AASHTO T11 and AASHTO T27.
- 1003 Crushed rock material produced from gravel shall have 2 manufactured fractured faces on 65 percent, by weight, of the material retained on the No. 4 sieve.
- 1004 Crushed rock materials shall consist of hard durable rock fragments conforming to the following gradation requirements (as determined by AASHTO T11 & T27):

## TABLE 1004

# AGGREGATE BASE COURSE CRUSHED ROCK MATERIAL Percentage by Weight Passing Square Mesh Sieves (AASHTO T 11 & T 27)

Sieve Designation	А	В	С	D	F	G	н	I
6 -inch	-	-	-	-	-	-	-	100
3-inch	100	-	100	-	100	-	-	45-65
2-inch	90-95	100	-	-	65-95	100	100	-
1 1/2-inch	-	90-95	-	-	-	-	-	-
1-inch	45-75	50-90	-	100	-	50-85	60-90	-
3/4-inch	-	-	-	-	28-70	-	-	-
1/2-inch	-	-	-	0-20	-	27-60	44-70	-

# GRADATION

Rev 1-2012

Exhibit C ORR05-TS-2020.0005 Horse Play

3/8-inch	-	-	-	-	-	-	-	-
No. 4	15-45	15-50	-	0-5	10-35	15-40	28-50	0-10
No. 8	-	-	-	-	-	-	20-41	-
No. 10	-	-	-	-	-	-	-	-
No. 30	-	-	-	-	5-22	8-26	9-26	-
No. 40	5-25	5-25	-	-	-	-	-	-
No. 200	2-15	2-15	-	-	3-10	3-12	3-12	-

### TIMBER SALE ROAD SPECIFICATIONS

- 1004j Gabion rock shall be sound, durable and from a source approved by the Authorized Officer. Rock shall not be less than 4 inches minimum dimension, nor greater than 8 inches maximum dimension. The rock shall be reasonably well graded between the limiting sizes.
- 1005 Crushed rock material retained on the No. 4 sieve shall have a percentage of loss of not more than 35 at 500 revolutions, as determined by AASHTO T 96.
- 1006 Crushed rock material shall show durability value of not less than 35, as determined by AASHTO T 210.
- 1006a The crushed rock material shall show a loss of not more than 20 percent by weight, when submerged in DMSO, dimethyl sulfoxide, for five days, according to Federal Highway Administration Region 10 Accelerated Weathering Test Procedure.
- 1008a Each layer of crushed rock material shall be thoroughly mixed on the roadbed by alternately blading, to full depth, until a uniform mixture has been obtained. The mixture shall then be spread to full width. When completed, the spreading shall produce a surface which is smooth, presents uniform shoulder lines, and conforms to the specified cross section.
- 1009 The roadbed, as shaped and compacted under Sections 300 and 500 of these specifications, shall be approved by the Authorized Officer prior to placement of crushed rock materials. Notification for final inspection prior to rocking shall be 72 hours prior to that inspection.

- 1010 Crushed rock materials shall be placed and processed on the approved roadbed in accordance with these specifications and conforming to the lines, grades, dimensions, and typical cross sections shown on the plans and compacted in layers not to exceed 3 inches in depth. When more than one layer is required, each shall be shaped, processed, compacted, and approved in writing by the Authorized officer before the succeeding layer is placed. Irregularities or depressions that develop during compaction of the top layer shall be corrected by loosening the material at these places and adding or removing crushed rock material until the surface is smooth and uniform.
- 1010a Crushed rock material used to repair or reinforce a soft, muddy, frozen, yielding, or rutted roadbed shall not be construed as surfacing under this specification unless approved as such by the Authorized Officer prior to placement.
- 1012 Each layer of crushed rock material shall be placed, processed, shaped, moistened or dried to a uniform moisture content suitable for maximum compaction, and compacted to full width by compaction equipment conforming to the requirements of Subsection 103f and 103i. Minimum compaction shall be a minimum of 8 passes over each full-width layer, or until visual displacement ceases.

# AGGREGATE SURFACE COURSE - 1200 CRUSHED ROCK MATERIAL

- 1201 This work shall consist of furnishing, hauling, and placing one or more layers of crushed rock material on roadbeds and base courses approved for placing crushed rock material in accordance with these specifications and conforming to the dimensions and typical cross sections shown on the plans. Material not conforming to these specifications will be rejected, and shall be removed from the road at the purchaser's expense.
- 1202a Crushed rock materials used in this work may be obtained from commercial sources selected by the Purchaser at his option and expense, providing the rock materials furnished comply with these specifications.

- 1202b In accordance with Subsections 1205, 1206, and 1206a, the following test reports for crushed rock material shall be submitted to and approved by the Authorized Officer, prior to delivery and placement of aggregate: AASHTO T96, AASHTO T210, and DMSO. Tests must have been conducted within the last 365 days and be for the same quarry shot that the crushed rock is coming from. New tests must be performed if there is a new shot, or other change in the material being supplied to the crusher.
- 1202c In accordance with Subsection 1204, the following test reports for crushed rock material shall be submitted to and approved by the Authorized Officer, prior to delivery and placement of aggregate: AASHTO T11 and AASHTO T27.
- 1203 When crushed rock material is produced from gravel, not less than 65 percent by weight of the particles retained on the No. 4 sieve will have 2 manufactured fractured faces.
- 1204 Crushed rock material shall consist of hard durable rock fragments conforming to the following gradation requirements (as determined by AASHTO T11 & T27):

## TABLE 1204

# AGGREGATE SURFACE COURSE CRUSHED ROCK MATERIAL Percentage by weight passing square mesh sieves AASHTO T 11 & T 27

	_	-				
Sieve Designation	С	C-1	D	D-1	E	E-1
1-1/2-inch	100	100	-	-	-	-
1-inch	-	-	100	100	-	-
3/4-inch	50-90	60-90	-	70-98	100	100
1/2-inch	-	-	-	-	-	70-98
No. 4	25-50	30-55	30-60	36-60	40-75	44-70
No. 8	-	22-43	-	25-47	-	30-54

### GRADATION

Exhibit C ORR05-TS-2020.0005 Horse Play

ſ	No. 30	-	11-27	-	12-31	-	15-34
	No. 40	5-25	-	5-30	-	5-35	-
Ī	No. 200	2-15	3-15	3-15	3-15	2-15	3-15

### TIMBER SALE ROAD SPECIFICATIONS

- 1205 Crushed rock material retained on the No. 4 sieve shall have a percentage of loss of not more than 35 at 500 revolutions, as determined by AASHTO T 96.
- 1206 Crushed rock material shall show a durability value of not less than 35 as determined by AASHTO T210.
- 1206a The crushed rock material shall show a loss of not more than 20 percent by weight, when submerged in DMSO, dimethyl sulfoxide, for five days, according to Federal Highway Administration Region 10 Accelerated Weathering Test Procedure.
- 1208a Each layer of crushed rock material shall be thoroughly mixed on the roadbed by alternately blading, to full depth, until a uniform mixture has been obtained. The mixture shall then be spread to full width. When completed, the spreading shall produce a surface which is smooth, presents uniform shoulder lines, and conforms to the specified cross section.
- Shaping and compacting of roadbed base course shall be completed and approved by the Authorized Officer, prior to placing crushed rock material, in accordance to the requirements of Subsections 300 and 500. Notification for final inspection prior to rocking shall be 72 hours prior to the inspection.
- 1210 Crushed rock material conforming to the requirements of these specifications shall be placed on the approved roadbed and base course in accordance with these specifications and conforming to the lines, grades, dimensions, and typical cross sections shown on the plans. Compacted layers shall not exceed 3 inches in depth. When more than one layer is required, each shall be shaped, processed, compacted, and approved by the Authorized Officer before the succeeding layer is placed. Irregularities or depressions that develop during

compaction of the top layer shall be corrected by loosening the material at these places and then adding or removing crushed rock material until the surface is smooth and uniform.

- 1210a Crushed rock material used to repair or reinforce soft, muddy, frozen, yielding, or rutted roadbed shall not be construed as surfacing required by this specification unless approved by the Authorized Officer.
- 1212 Each layer of crushed rock material placed, processed, and shaped as specified shall be moistened or dried to a uniform moisture content suitable for maximum compaction and compacted to full width by compacting equipment conforming to the requirements of Subsections 103f 103i. Minimum compaction shall be 8 passes over each full-width layer, or until visual displacement ceases.

# **EROSION CONTROL - 1700**

- 1701 This work shall consist of measures to control soil erosion or water pollution during the construction operation through the use of berms, dikes, dams, sediment basins, fiber mats, netting, gravel, mulches, grasses, slope drains, geofabric rolls, and other erosion control devices or methods in accordance with these specifications and conforming to the lines, grades, dimensions and typical cross sections shown on the plans.
- 1703 This work shall consist of furnishing and installing silt fences, straw bales, geofabric rolls, or similar erosion control devices in accordance with these specifications and in reasonably close conformity with the lines and grades as directed by the Authorized Officer.
- 1703a Additional erosion control work consisting of furnishing and installing silt fences, straw bales, geofabric rolls, or similar erosion control devices, may be required at the option of the Authorized Officer. Providing that the additional erosion control is not due to Purchaser negligence as specified in Sec. 12 of the contract, a reduction in the total purchased price shall be made to offset the cost of furnishing and installing such additional erosion control devices. Costs shall be based upon the unit price set forth in the current BLM Timber Appraisal Production Cost Schedule.

- 1704 The erosion control provisions specified under this Subsection shall be coordinated with the Soil Stabilization requirements of Section 1800.
- 1708a Road segments not completed during dry weather periods shall be winterized, by providing a well-drained roadway using water bars, maintaining drainage, and performing additional measures necessary to minimize erosion and other damage to the roadway, as directed by the Authorized Officer. Portions of roads not having surface rock in place will be blocked or barricaded to prevent vehicular traffic.

# SOIL STABILIZATION - 1800

- This work shall consist of seeding and mulching on designated cut, fill, borrow, disposal, and special areas in accordance with these specifications and as shown on the plans. This work is required for road acceptance under Section 18 of this contract.
- 1802a Soil stabilization work consisting of seeding and mulching shall be performed on new road construction, road renovation, improvements, landings, and disturbed areas in accordance with these specifications and as shown on the plans.
- 1803 Soil stabilization work as specified under Subsection 1802a shall be performed during the following seasonal periods:

From: September 1 <sup>st</sup>	To: October 15 <sup>th</sup>

If soil stabilization of disturbed areas is not completed by the specified fall date, the Purchaser shall treat disturbed areas in accordance with Section 1700. The Authorized Officer may modify the above seasonal dates to conform to existing weather conditions and changes in the construction schedule.

- 1803a The Purchaser shall begin soil stabilization work within 10 days of the starting work date when notified by the Authorized Officer.
- 1804 The BLM shall provide native grass/forb seed for this project.

- 1806a Additional soil stabilization work consisting of seeding, and mulching, may be required at the option of the Authorized Officer. Providing the additional stabilization is not due to Purchaser negligence as specified in Sec. 12 of the contract, a reduction in the total purchased price shall be made to offset the cost of furnishing and applying such additional stabilization material. Cost shall be based upon the unit price set forth in the current BLM Timber Appraisal Production Cost Schedule.
- 1808 Mulch materials conforming to the requirements of Subsection 1808a shall be furnished by the Purchaser in the amounts specified under Subsection 1811 and applied in accordance with Subsection 1812.
- 1808a Straw mulch shall be certified weed free from commercial grain fields and native grass fields. Straw mulch shall be from oats, wheat, rye, or other approved grain crops and shall be free from, mold, or other objectionable material. Straw mulch shall be in an air-dry condition and suitable for placement.
- 1809 Mulch material shall be delivered to the work area in a dry state. Material found to be wet will not be accepted. Material to be used in the mulching operation may be stockpiled along the road designated for treatment provided that it is maintained in a dry state and has the approval of the Authorized Officer.
- 1810 Bulk mulching material required under these specifications shall be delivered to the work area bound either by twine, string or hemp rope. Wire binding will not be permitted.
- 1811 The Purchaser shall furnish and apply to approximately 0.5 acres designated for treatment as shown on the plans and as specified under Subsections 1802a and 1806a, a mixture of grass seed and mulch material at the following rate of application:

Grass Seed	25 lbs./acre
Mulch	2000 lbs./acre

The above proportion and application rate are subject to adjustment by the Authorized Officer during the application operation.

1812 - The Purchaser shall furnish and apply to the area designated for treatment as shown on the plans and as specified under Subsections 1802a and 1806a, a mixture of grass seed and mulch material, at the application rate to be determined by the Authorized Officer based on visual observation of trial applications.

Mulches shall be spread/placed in treatment areas to a depth of 2 inches to allow seed germination or as directed by the Authorized Officer. Treatment area will be covered evenly and completely. Mulch can be broadcast onto the soil surface by hand or with hand/mechanical operated spreaders.

- 1814 The Purchaser may reduce the application rate on partially covered slopes and refrain from application on areas already well stocked with grass or on rock surfaces as determined by the Authorized Officer.
- 1815 The seed and mulch materials shall be placed by the dry method in accordance with the requirements set forth in Subsection 1815b.
- 1815b Dry Method Blowers, mechanical seeders, seed drills, landscape seeders, cultipaker seeders, fertilizer spreaders, or other approved mechanical seeding equipment may be used when seed and fertilizer are to be applied in dry form.
- 1819 The Purchaser shall notify the Authorized Officer at least 3 days in advance of date he intends to commence the specified soil stabilization work.
- 1820 When sprayed, the mix must overlap on the ground uniformly so that there will be no voids in the treated areas.
- 1821 Mulch that collects at the end of culverts or accumulates to excessive depths on the slopes shall be evenly spread by hand methods, as directed by the Authorized Officer.

- 1822 No materials shall be applied when wind velocities would prevent a uniform application of the mix or when winds would drift the mix outside of the designated treatment area.
- 1824 Twine, rope, sacks, and other debris resulting from the soil-stabilization operation shall be picked up and disposed of to the satisfaction of the Authorized Officer.

# **ROADSIDE BRUSHING - 2100**

- This work shall consist of the removal of vegetation from the road prism variable distance, and inside curves in accordance with these specifications and conforming to the lines, grades, dimensions, and typical cross sections shown on the Roadside Brushing Detail Sheet of this exhibit, at designated locations as shown in the plans.
- 2102 Roadside brushing maybe performed mechanically with self powered, selfpropelled equipment and/or manually with hand tools, including chain saws.
- 2103 Vegetation cut manually and/or mechanically less than 6 inches in diameter when measured 6 inches above the ground shall be cut to a maximum height of 2 inches above the ground surface or above obstructions such as rocks or stumps on cut and fill slopes and all limbs below the 2 inch area will be severed from the trunk.
- 2103a Vegetation shall be cut and removed from the road bed between the outside shoulders and the ditch centerline and such vegetation shall be cut to a maximum height of 2 inches above the ground and running surface. Limbs below the 2 inch area will be severed from the trunk. Sharp pointed ends will not be permitted. Cuts shall be parallel to the ground line or running surface.
- Trees in excess of 6 inches in diameter when measured 6 inches above the ground line shall be limbed, so that no limbs extend into the treated area or over the roadbed to a height of 14 feet above the running surface of the roadway on cut and fill slopes, within the road prism-variable distance. Limbs shall be cut to

within 1 inch of the trunk to produce a smooth vertical face. Removal of trees larger than 6 inches in diameter for sight distance or safety may be directed by the Authorized Officer.

- 2105 Vegetation that is outside of the road prism-variable distance that protrudes into the road prism and within 14 feet in elevation above the running surface shall be cut, to within 1 inch of the trunk to produce a smooth vertical face.
- 2106 Vegetative growth capable of growing 1 foot in height or higher shall be cut, within the road prism-variable distance or as directed by the Authorized Officer.
- Inside curves shall be brushed out for a sight distance of 200 feet chord distance or a distance of 15 feet from edge of subgrade, whichever is achieved first.
   Overhanging limbs and vegetation in excess of 1 foot in height, shall be cut within these areas.
- 2108 Self propelled equipment shall not be permitted on cut and fill slopes or in ditches.
- Debris resulting from this operation shall be scattered downslope from the roadway. Debris shall not be allowed to accumulate in concentrations. Debris in excess of 1 foot in length and 2 inches in diameter shall not be allowed to remain on cut slopes, ditches, roadways or water courses, or as directed by the Authorized Officer.
- 2115 Mechanical brush cutters shall not be operated when there are people and occupied vehicles within 400 feet of the immediate operating area.
- 2116 Traffic warning signs shall be required at each end of the work area. Signs shall meet the requirements of the Manual on Uniform Traffic Devices.

# UNITED STATES DEPARTMENT OF THE INTERIOR BUREAU OF LAND MANAGEMENT ROSEBURG DISTRICT

CONTRACT NAME: HORSE PLAY CONTRACT NO: ORR05-TS-2020.0005

TIMBER SALE EXHIBIT C

ROAD NUMBER	STA/MP TO STA/MP	CONST.	RENOV.	DECOM.	EXISITING SURFACE	PROPOSED BASE COURSE		PROPOS	SED SURFACE OURSE	ROAD	DIMENS	SIONS	TYP. ROAD	SHEET
				DECOM	TYPE	DEPTH	TYPE	DEPTH	TYPE	A	В	С	SECTION	NO.
31-6-24.0 A1	0+00 - 40+50		х		ROCK					16'			4	5
31-6-24.0 A2	0+00 - 102+00		х		ROCK			6"	1004A		16'	14'	4	5
31-6-25.0	0+00 - 15+00		х		ROCK			6"	1204C		16'	14'	4	5
31-6-25.1	0+00 - 40+80		Х		ROCK			6"	1004A		16'	14'	4	5,6
31-6-26.0	0+00 - 67+50		Х		ROCK			6"	1204C		16'	14'	4	6
31-6-35.0	0+00 - 310+50		Х		ROCK			4"	1204C		16'	14'	4	6
31-6-36.0 A	0+00 - 1+95		Х		ROCK	9"	1004A			16'	14'		4	8
31-6-36.0 B AND C	0+00 - 18+50	Х			N/A	9"	1004A			16'	14'		4	8,9
SPUR 1	0+00 - 8+85	X		Х	N/A	9"	1004A			16'	14'		4	7
SPUR 2	0+00 - 2+45	x		x	N/A	9"	1004A			16'	14'		4	8,9

NOTES:

1. SEE EXHIBIT D

2. PLACE ROCK COURSES AND SPOT ROCK ONLY AT LOCATIONS SPECIFIED IN RENOVATION NOTES. SEE RENOVATION NOTES FOR DIMENSIONS OR QUANTITIES.

	INDEX OF SHEETS
SHEET	DESCRIPTION
1	ROAD SUMMARY
2	SUMMARY OF QUANTITIES
3	TYPICAL SECTIONS
4	VICINITY MAP
5	RENOVATION NOTES
6	RENOVATION NOTES
7	CONSTRUCTION NOTES
8	CONSTRUCTION NOTES
9	CONSTRUCTION NOTES
10	CULVERT SUMMARY
11	CULVERT INSTALLATION
12	BRUSHING



CONTRACT NAME:

HORSE PLAY

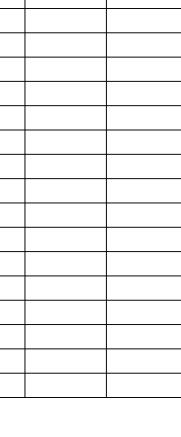
CONTRACT NO:

ORR05-TS-2020.0005

# UNITED STATES DEPARTMENT OF THE INTERIOR BUREAU OF LAND MANAGEMENT ROSEBURG DISTRICT

TIMBER SALE EXHIBIT C

ROAD NUMBER	LENGTH	CLEARING AND GRUBBING	ROADSIDE BRUSHING	CLEANING CULVERTS	1004A 3" MINUS	SURFACING 1004H 3" OPEN	1204C 1 <sup>1</sup> / <sub>2</sub> " MINUS	BLADING	PULLING DITCHES	COMPACTION	CULVERT INSTALLATION (18") <sup>2</sup>	CULVERT INSTALLATION (24") <sup>2</sup>	EXCAVATION	EMBANKMENT
	STA/MI	ACRES	ACRES	STA/MI	L.C.Y.	L.C.Y.	L.C.Y.	STA/MI	STA/MI	STA/MI	LINEAR FEET	LINEAR FEET	C.Y. (IN-PLACE)	C.Y. (IN-PLACE)
31-6-24.0 A1	40+50	0.1	1.9	40+50			20	40+50	40+50	40+50				
31-6-24.0 A2	102+00	0.1	4.7	102+00	4460		100	102+00	102+00	102+00	40	40	10	
31-6-25.0	15+00		0.7	15+00			610	15+00	15+00	15+00				
31-6-25.1	40+80	0.2	1.9		2,130			40+80	40+80	40+80	200		200	200
31-6-26.0	67+50		3.1	67+50			2750	67+50	67+50	67+50				
31-6-35.0	310+50		14.3	310+50			8410	310+50	310+50	310+50				
31-6-36.0 A	1+95		0.1		120			1+95	1+95	1+95	80			
31-6-36.0 B AND C	18+50	2.6			1,270			18+50	18+50	18+50	40		5100	2500
SPUR 1	8+85	1.2			670			8+85	8+85	8+85	40		1620	540
SPUR 2	2+45	0.3			200			2+45	2+45	2+45			350	120



SEED AND

MULCH

ACRES

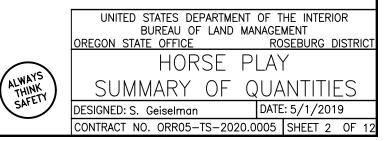
ROADSIDE

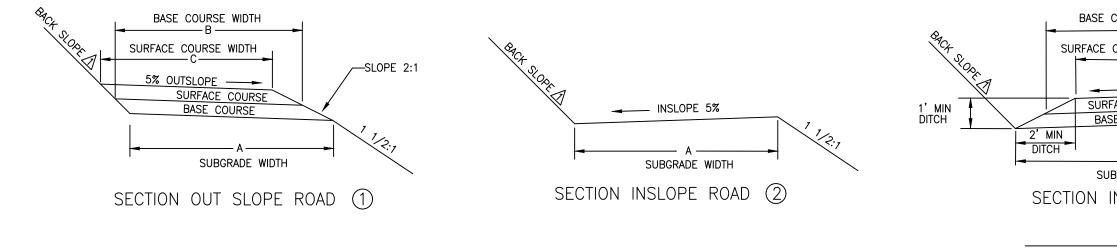
CLEARING

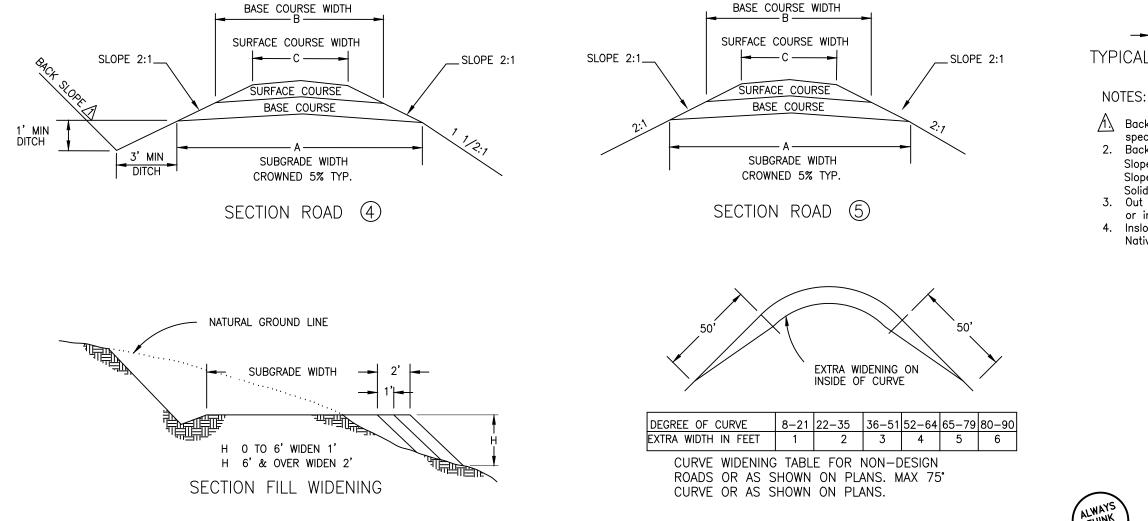
STA

20+70 34+50

19+50 20+70

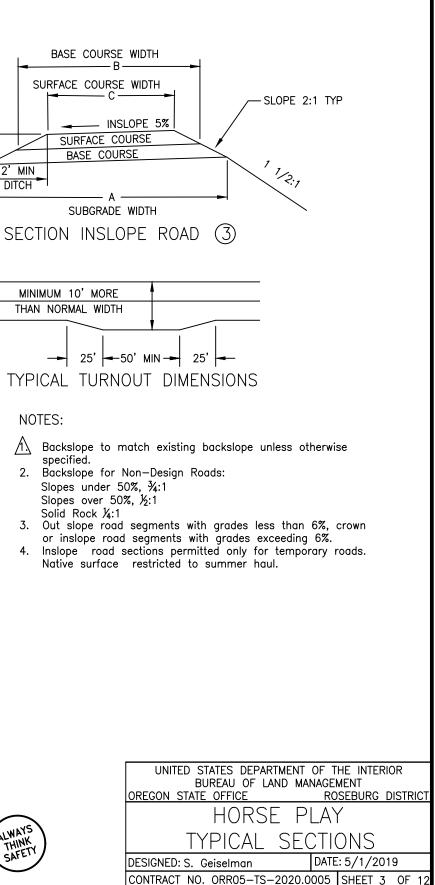


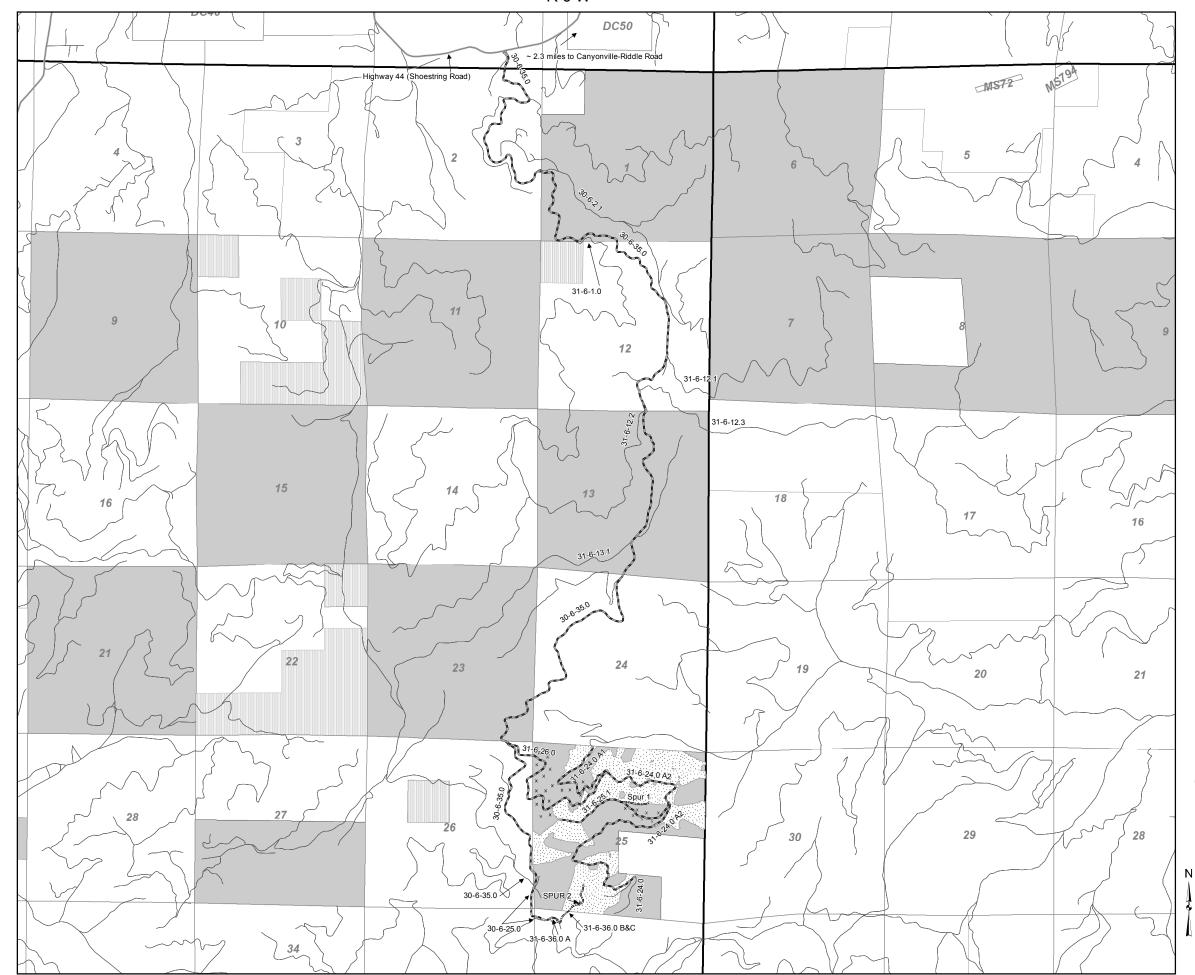




THINK

F





T 31 S

R 6 W

	Exhibit C							
	VICINITY MAP							
	HORSE PLAY							
	w - Фре s T 31 S, R 6 W							
	Willamette Meridian, Douglas Co., OR							
	Legend							
	× Trees Marked For Cutting							
	—— Existing Roads							
	Road Construction							
	Road Renovation							
	County Road							
	Harvest Area							
	Private							
	BLM PUBLIC DOMAIN							
	BLM O&C							
	Date: 1/15/2020							
	Roseburg District Bureau of Land Management 777 NW Garden Valley Blvd. Roseburg, Oregon 97471							
t	No warranty is made by the Bureau of Land Management as to the accuracy, reliability, or completeness of these data for individual or aggregate use with other data. Original data were compiled from various sources and may be updated without notification.							
	Universal Transverse Mercator Projection Zone 10 North NAD 1983							
0	0.2 0.4 0.8 1.2 1.6							
E	Miles							
	UNITED STATES DEPARTMENT OF THE INTERIOR							
V	BUREAU OF LAND MANAGEMENT OREGON STATE OFFICE ROSEBURG DISTRICT							
	HORSE PLAY							
L)	DESIGNED: B. ALBIN DATE: 5/1/2019							

CONTRACT NO. ORR05-TS-2020.0005

DATE: 5/1/2019

SHEET 4 OF 12

#### Notes:

# ROAD RENOVATION

MILE POST

- 1. All roads shall be renovated in accordance with attached specifications and the work items listed below. Renovation may include roadside brushing, installing culverts and splash pads, blading, shaping, cleaning ditches, removing slide material, and cleaning existing drainage structures. Features to construct are so noted. Existing features are noted at approximate station in the notes below. The Purchaser shall dispose of all culvert pipe removed as a part of the work described in this contract at a legal site off of BLM land.
- 2. All renovation and construction shall be done and approved prior to any hauling activity.
- 3. Existing turnouts, on roads to be renovated, shall be surfaced to the same standard as the adjacent roadway.
- 4. Back slopes shall be cut to match existing unless otherwise specified.
- 5. All work shall be performed according to OSHA safety requirements.

#### MILE POST DESCRIPTION

# 31-6-24.0 A1

- 0+00 BEGIN RENOVATION AT JUNCTION OF 31-6-26.0. 31-6-24.0 A1 AND A2 BEGIN BLADING, COMPACTING, PULLING DITCHES, AND CLEANING CULVERTS BEGIN CLEARING AND GRUBBING 20 FEET TO RIGHT OF ROAD SURFACE JUNCTION WITH 20 CUBIC YARDS OF SPOT ROCK 12" MINUS (SPEC. NO. 1204C) NOTE: ROAD NOT INTENDED FOR WINTER HAUL 1+00 END CLEARING AND GRUBBING AND BEGIN BRUSHING
- LEAVE HARVEST UNIT AREA 2+50
- 4+80 BEGIN CLEARING OF ALL BLUE PAINTED TREES. DECK MERCH. AND SCATTER/PILE NON-MERCH. GRUB STUMPS IN DITCHLINE AND SHOULDERS.
- 25+50 END CLEARING OF ALL BLUE PAINTED TREES ENTER HARVEST UNIT AREA
- 40+25 RENOVATE EXISTING TRUCK TURN AROUND
- END RENOVATION AT PROPERTY LINE LOCATED ON SOUTH LINE OF SECTION 24 40+50 LEAVE HARVEST UNIT BOUNDARY

#### 31-6-24.0 A2

- 0+00 BEGIN RENOVATION AT JUNCTION OF 31-6-26.0, 31-6-24.0 A1 AND A2 BEGIN BRUSHING, BLADING, COMPACTING PULLING DITCHES, AND CLEANING CULVERTS BEGIN SURFACING WITH A 6" LIFT OF 3" MINUS (SPEC NO. 1004A)
- 26+80 RENOVATE EXISTING TRUCK TURNOUT SURFACE TURN AROUND WITH A 9" LIFT OF 3" MINUS (SPEC NO. 1004A)
- 31+50 JUNCTION 31-6-25.1 RIGHT INSTALL 18"X40' CULVERT & SPLASH PAD. BACKFILL CULVERT WITH CRUSHED ROCK
- RENOVATE EXISTING TRUCK TURNOUT 36+00 SURFACE TURNOUT WITH A 9" LIFT OF 3" MINUS (SPEC NO. 1004A)
- 37 + 50LEAVE HARVEST AREA BEGIN CLEARING OF ALL TREES WITHIN THE CLEARING LIMITS, DECK MERCH. AND SCATTER/PILE NON-MERCH. GRUB STUMPS IN DITCHLINE AND SHOULDERS.
- 64+00 END CLEARING OF ALL TREES WITHIN THE CLEARING LIMITS ENTER HARVEST AREA

	31-6-24.0 A2 CONTINUED
67+00	LEAVE HARVEST AREA
	BEGIN CLEARING OF ALL TREES WITHIN THE ( NON-MERCH. GRUB STUMPS IN DITCHLINE AN
75+00	END CLEARING OF ALL TREES WITHIN THE CL

- ENTER HARVEST UNIT AREA 83+70 RENOVATE EXISTING TRUCK TURNOUT
- SURFACE TURNOUT WITH A 9" LIFT OF 3" MINUS (SPEC NO. 1004A)
- 90 + 50REPLACE EXISTING 24" X 40' CULVERT BACKFILL WITH CRUSHED ROCK
- 102+00 SURFACE TRUCK TURNAROUND WITH A 9" LIFT OF 3" MINUS (SPEC NO. 1004A) END RENOVATION NEAR PROPERTY LINE SW  $\frac{1}{4}$  SE  $\frac{1}{4}$  OF SECTION 25

#### 31-6-25.0

DESCRIPTION

- BEGIN RENOVATION AT JUNCTION OF 30-6-35.0 AND 31-6-25.0 0 + 00BEGIN SURFACING WITH A 6" LIFT OF 12" MINUS (SPEC. NO. 1204C)
- END RENOVATION AT JUNCTION OF 31-6-25.0 AND 31-6-36.0  $15 \pm 00$

#### 31-6-25.1

2 + 80

- BEGIN RENOVATION AT JUNCTION OF 31-6-24.0A2 AND 31-6-25.1  $0 \pm 00$ BEGIN BRUSHING, BLADING, COMPACTING AND ESTABLISHING DITCH LINE GRUB STUMPS IN DITCHLINE AND SHOULDERS. BEGIN SURFACING WITH A 6" LIFT OF 3" MINUS (SPEC NO. 1004A)
  - INSTALL 18"X40' CULVERT & SPLASH PAD
- 6+00 INSTALL 18"X40' CULVERT & SPLASH PAD
- 9+65 INSTALL 18"X40' CULVERT & SPLASH PAD
- 13+70 INSTALL 18"X40' CULVERT & SPLASH PAD

CONTINUED ON SHEET 6

CLEARING LIMITS, DECK MERCH. AND SCATTER/PILE ND SHOULDERS. LEARING LIMITS EXCAVATE EXISTING HOLE IN ROADBED BACKFILL WITH CRUSHED ROCK RENOVATE (CLEARING, GRUBBING, BLADING, AND COMPACTING) EXISTING 50' TRUCK TURNAROUND BEGIN BRUSHING, BLADING, COMPACTING, PULLING DITCHES, AND CLEANING CULVERTS BEGIN CLEARING OF ALL BLUE PAINTED TREES, DECK MERCH, AND SCATTER/PILE NON-MERCH. UNITED STATES DEPARTMENT OF THE INTERIOR BUREAU OF LAND MANAGEMENT OREGON STATE OFFICE ROSEBURG DISTRICT HORSE PLAY RENOVATION NOTES ALWAYS DATE: 5/1/2019 DESIGNED: S. Geiselman SAFETY CONTRACT NO. ORR05-TS-2020.0005 SHEET 5 OF 12

# ROAD RENOVATION

MILE POST	DESCRIPTION	MILE POST	DESCRIPTION
	31-6-25.1 CONTINUED		31-6-26.0 CONTINUED
18+60	CONSTRUCT TURNOUT LEFT, WITH BARROW FILL FROM CUT BANK ON RIGHT SIDE OF ROAD	31+15	PROPERTY LINE BEGIN CLEARING OF ALL BLUE PAINTED TREES, DE GRUB STUMPS IN DITCHLINE AND SHOULDERS.
19+50	END CLEARING OF ALL BLUE PAINTED TREES BEGIN HARVEST AREA RIGHT	41+35	END CLEARING OF ALL BLUE PAINTED TREES
	JUNCTION SPUR 1 RIGHT INSTALL 18"X40' CULVERT & SPLASH PAD	53+35	ENTER HARVEST UNIT AREA
20+35	CONSTRUCT DITCHOUT LEFT	67+50	END RENOVATION AT JUNCTION WITH 31-6-24.0
21+60	RENOVATE (CLEARING, GRUBBING, BLADING, AND COMPACTING) EXISTING 50' TRUCK TURNAROUND		30-6-35.0
21+90	SURFACE WITH A 9" LIFT OF 3" MINUS (SPEC NO. 1004A) HARVEST AREA BOUNDARY	0+00	BEGIN RENOVATION AT JUNCTION OF ROAD NO. 30 BEGIN BRUSHING, BLADING, COMPACTING, PULLING BEGIN SURFACING WITH A 4" LIFT OF $1\frac{1}{2}$ " MINUS
23+20	CONSTRUCT DITCHOUT LEFT AND RIGHT	74+00	JUNCTION WITH ROAD NO. 31–6–2.1 ON LEFT
24+00	CONSTRUCT 50' TURNOUT ON RIGHT SURFACE WITH A 9" LIFT OF 3" MINUS (SPEC NO. 1004A)	76+00	PROPERTY LINE
27+35	CONSTRUCT DITCHOUT LEFT AND RIGHT	108+00	JUNCTION WITH ROAD NO. 31-6-1.0 ON RIGHT
31+20	CONSTRUCT DITCHOUT LEFT AND RIGHT	188+50	JUNCTION WITH ROAD NO. 31-6-12.2 ON RIGHT
	CONSTRUCT 50' TURNOUT LEFT SURFACE WITH A 9" LIFT OF 3" MINUS (SPEC NO. 1004A)	192+00	PROPERTY LINE
36+15	EXISTING FILL FAILURE. REPAIR WITH 50 C.Y. OF 3" MINUS (SPEC NO. 1004A)	238+50	JUNCTION WITH 30-6-13.1
38+60	CONSTRUCT 30' X 50' STEP LANDING ON RIGHT	250+00	PROPERTY LINE
50+00	SURFACE WITH A 9" LIFT OF 3" MINUS (SPEC NO. 1004A)	237+50	JUNCTION WITH ROAD NO. 31–6–26.0 ON LEFT
40+80	RENOVATE EXISTING 40' X 50' LANDING	279+50	PROPERTY LINE
	SURFACE WITH A 9" LIFT OF 3" MINUS (SPEC NO. 1004A) END RENOVATION	300+00	ENTER HARVEST UNIT AREA RIGHT
	31-6-26.0	303+50	LEAVE HARVEST UNIT AREA RIGHT
0+00	BEGIN RENOVATION AT JUNCTION OF $30-6-35.0$ AND $31-6-26.0$ BEGIN BRUSHING, BLADING, COMPACTING, PULLING DITCHES, AND CLEANING CULVERTS BEGIN SURFACING WITH A 6" LIFT OF $1\frac{1}{2}$ " MINUS (SPEC. NO. 1204C)	310+50	END RENOVATION AT JUNCTION WITH ROAD NO. 31
10+50	PROPERTY LINE		
10+30	BEGIN CLEARING OF ALL BLUE PAINTED TREES, DECK MERCH. AND SCATTER/PILE NON-MERCH. GRUB STUMPS IN DITCHLINE AND SHOULDERS.		
21+00	PROPERTY LINE END CLEARING OF ALL BLUE PAINTED TREES		ALWA THIN SAFE

DECK MERCH. AND SCATTER/PILE NON-MERCH.

30–6–35.0 AND HWY 44 (SHOE STRING ROAD) NG DITCHES AND CLEANING CULVERTS IS (SPEC. NO. 1204C)

31-6-25.0



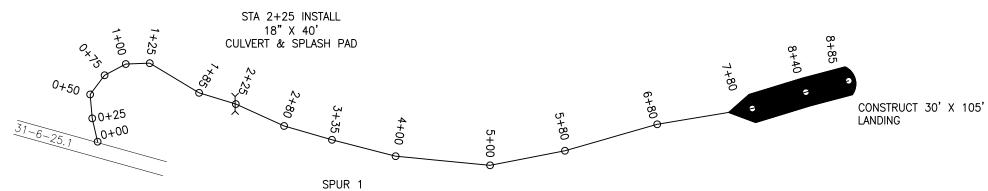
SPUR 1											
STA	DISTANCE FT	BEARING	% GRADE								
0+00	25	N13W	2								
0+25	25	N5W	2								
0+50	25	N37E	2								
0+75	25	N62E	1								
1+00	25	N88E	1								
1+25	60	S59E	4								
1+85	40	S73E	6								
2+25	55	S66E	12								
2+80	55	S74E	11								
3+35	65	S76E	14								
4+00	100	S84E	12								
5+00	80	N79E	12								
5+80	100	N74E	-1								
6+80	100	N81E	-9								
7+80	60	N73E	-5								
8+40	45	N75E	-5								
8+85											

LEGEND	<u>LE</u>	GEND	
--------	-----------	------	--

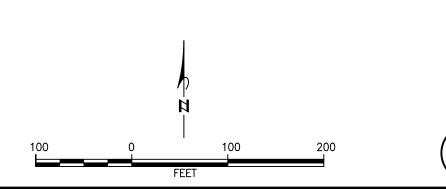
← CONSTRUCTION CENTER LINE EXISTING ROAD

→ CULVERT TO BE INSTALLED

NOTES:



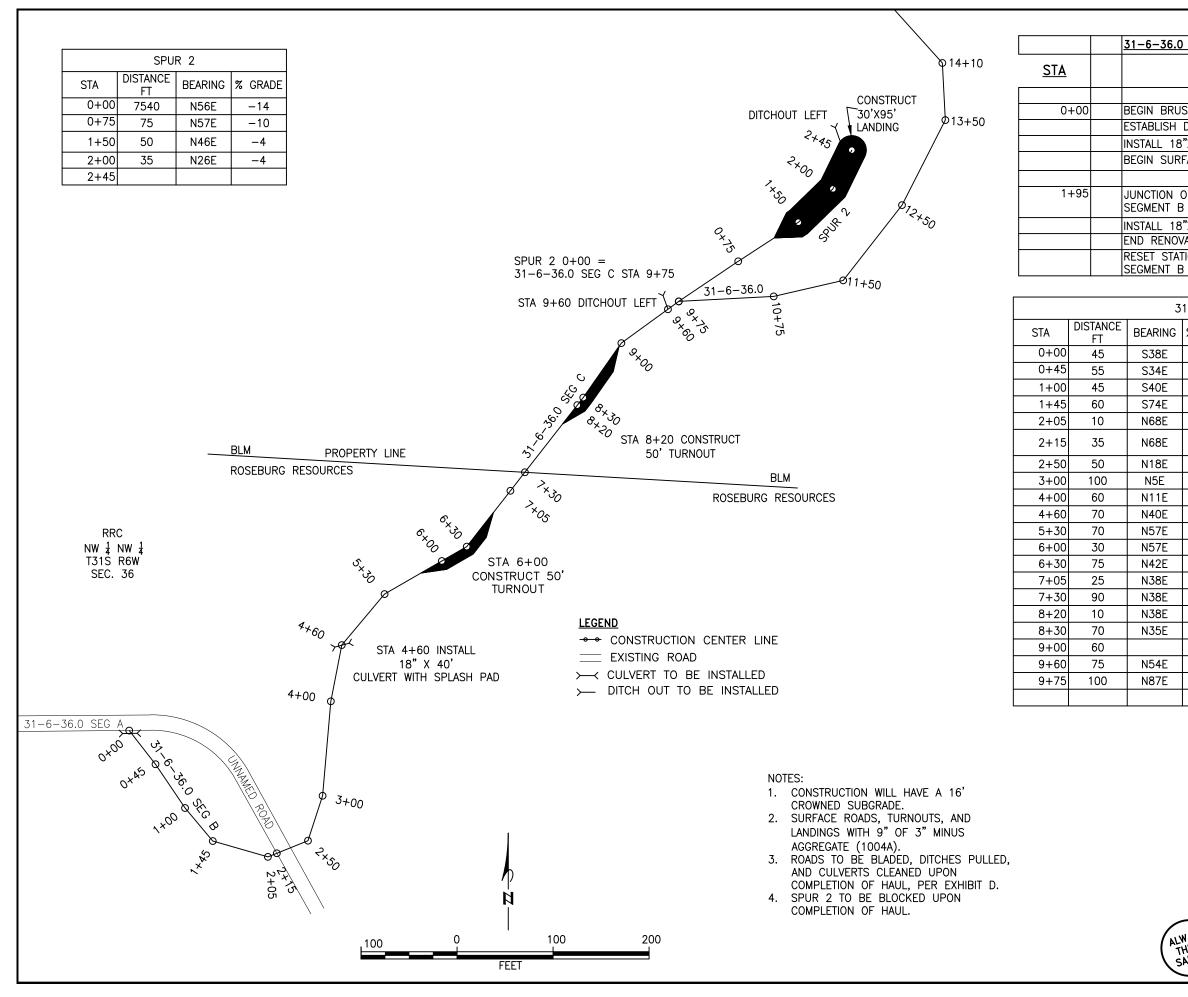
0&C SW 1 NE 1 T31S R6W SEC. 25





UNITED STATES DEPARTMENT	OF T	HE INTER	RIOR		
BUREAU OF LAND MAI	NAGEI	MENT			
OREGON STATE OFFICE	RO	SEBURG	DIST	rric	)T
HORSE P	LA`	(			
CONSTRUCTION	V F	PLAN	S		
DESIGNED: S. Geiselman	DATE	:5/1/20	)19		
CONTRACT NO. ORR05-TS-2020.0	005	SHEET	7 0	F 1	2

1. CONSTRUCTION WILL HAVE A 16' CROWNED SUBGRADE. SURFACE ROADS AND LANDINGS WITH 9" OF 3" MINUS AGGREGATE (1004A).
 ROADS TO BE BLADED, DITCHES PULLED, AND CULVERTS CLEANED UPON COMPLETION OF HAUL, PER EXHIBIT D. 4. SPUR 1 TO BE WATERBARRED AND BLOCKED UPON COMPLETION OF HAUL



### 31-6-36.0 SEGMENT A RENOVATION NOTES

BEGIN BRUSHING, BLADING AND COMPACTING ESTABLISH DITCH LINE ON RIGHT AND LEFT SIDES OF ROAD INSTALL 18"X40' CULVERT AT START OF ROAD ON 31-6-25.0B BEGIN SURFACING WITH A 9" LIFT OF 3" MINUS (SPEC NO. 1004A)

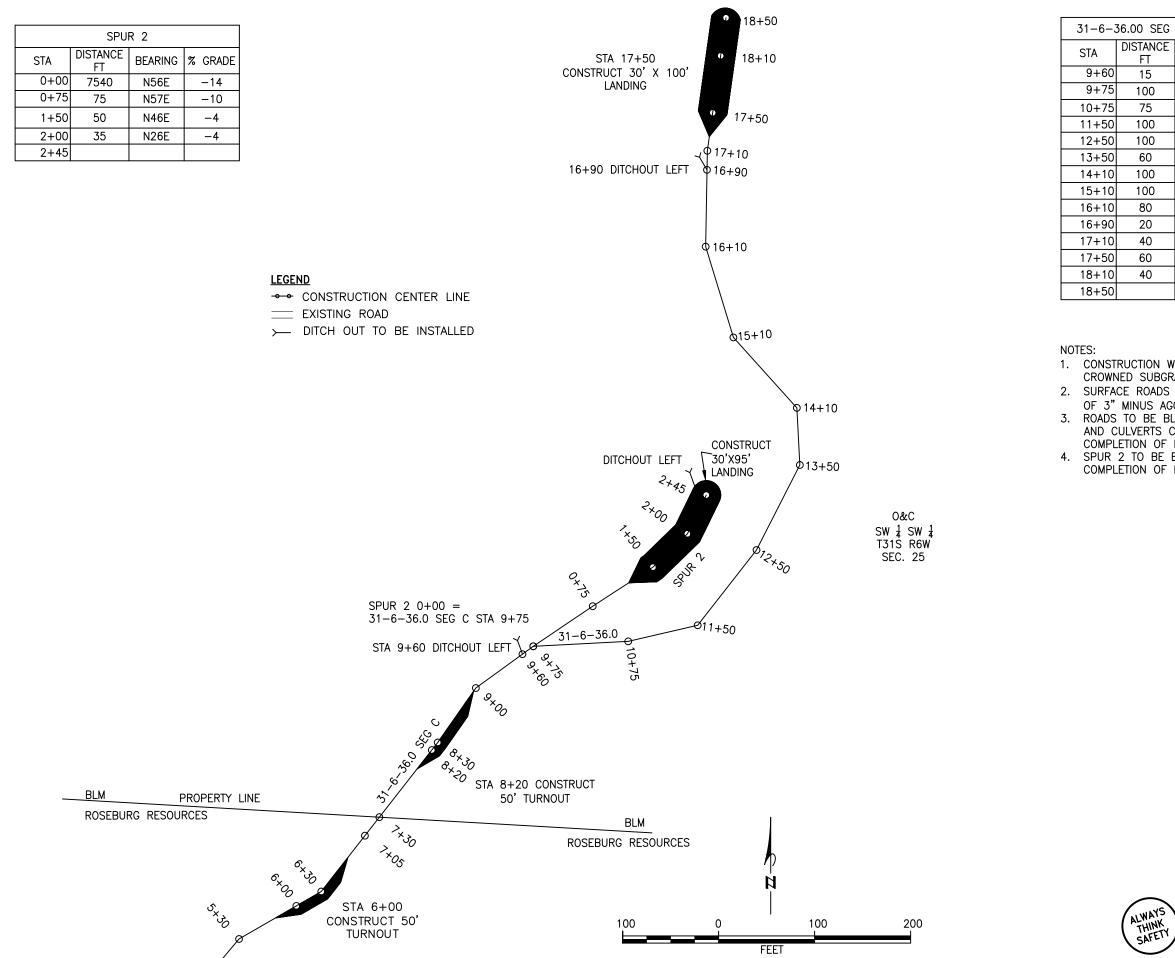
JUNCTION OF UNNAMED ROAD (STRAIGHT) AND NEW CONSTRUCT SEGMENT B

INSTALL 18"X40' CULVERT

END RENOVATION BEGIN CONSTRUCTION OF 31-6-36.0 SEG B&C RESET STATIONING TO 0+00 FOR CONSTRUCTION OF 31-6-36.0 SEGMENT B

3	1-6-36.0	SEG B AND C PART 1
IG	% GRADE	NOTES
	12	
-	3	
	3	
	3	
	-6	
• • • • • • • •	-6	AT STA 2+15 ROAD CROSSES UNNUMBERED ROAD, PRESERVE EXISTING GRADE IF POSSIBLE
	-15	
	-15	
	-15	
	-15	INSTALL 18"X40' CULVERT WITH SPLASH PAD
	-15	
-	-15	CONSTRUCT 50' TURNOUT
-	-15	
-	-15	
	-15	
	-15	CONSTRUCT 50' TURNOUT
-	-13	
	-15	
	-15	CONSTRUCT DITCHOUT LEFT
-	-15	JCT SPUR 2 LEFT
		CONTINUED ON PAGE 9





.00 SEG	B AND C	PART 2		
ISTANCE FT	BEARING	% GRADE		
15	N54E	-15		
100	N87E	-15		
75	N77E	-15		
100	N38E	-10		
100	N27E	-10		
60	N3W	-15		
100	N42W	-15		
100	N17W	-15		
80	N1E	-9		
20	N1E	-9		
40	N8E	-3		
60	N8E	-3		
40	N20E	-3		

 CONSTRUCTION WILL HAVE A 16' CROWNED SUBGRADE.
 SURFACE ROADS AND LANDINGS WITH 9" OF 3" MINUS AGGREGATE (1004A).
 ROADS TO BE BLADED, DITCHES PULLED, AND CULVERTS CLEANED UPON COMPLETION OF HAUL, PER EXHIBIT D.
 SPUR 2 TO BE BLOCKED UPON COMPLETION OF HAUL.



CULVERT LIST														
CULVERT LOCATIONS							DOWNSPOUT (NOTE 4)							
	DESIG	NED (NOTE	E 2)			AS	S BUILT							
ROAD NO. STATION OR M.P.	MATERIAL (NOTE 7)	SIZE (IN)	LENGTH (FT)	SKEW ANGLE	INSTALL TYPE (NOTE 3)	ROAD NO. STATION OR M.P.	SIZE	LENGTH	MATERIAL	ТҮРЕ	SIZE (IN)	LENGTH (FT)	ELBOW TYPE (NOTE 5)	REMARKS <sup>(NOTE 6)</sup>
31-6-24.0 A2														
31+50	*	18	40	30°										
90+50	*	24	40	EXISTING										
31-6-25.1														
2+80	*	18	40	30°										
6+00	*	18	40	30°										
9+65	*	18	40	30°										
13+70	*	18	40	30°										
19+50	*	18	40	30°										
31-6-36.0 A														
0+00	*	18	40	30°										
1+95	*	18	40	30°										
31-6-36.0 B AND C														
4+60	*	18	40	30°										
SPUR 1														
2+25	*	18	40	30°										

	ΝΟΤ	ES:							
	<ol> <li>DESIGNED CULVERT LENGTHS AND LOCATIONS ARE APPROXIMATE.</li> </ol>								
	2.	ALL CULVE 1/2" CORR OTHERWISE	UGATION	S UNLESS	x				
	<ol> <li>SEE CULVERT INSTALLATION SHEET.</li> </ol>								
	4. a. b. c.	DOWN SPO FULL HALF FLUME	UT TYPE	S:					
	5. ELBOW TYPES: a. CONVENTIONAL OR FABRICATED b. TURNER TYPE c. SLIP JOINT								
	<ol> <li>INCLUDE SPECIAL SECTIONS, STRUCTURES, HEADWALLS, FOOTINGS, AND OTHER DATA.</li> </ol>								
	7.		HIGH—DE /LENE ORRUGA	NSITY TED METAL ALUMINUM)					
 Γ		HALF ROUN	ND CUL	VERT					
	М	ATERIAL	SIZE	LENGTH					
_				400					
				40					
		ROUND PI	PE CUL	VERT					
	MATERIAL SIZE LENGTH								
 -	* 24" 40' * 18" 400'								
	JNITE	D STATES DE	PARTMEN	T OF THE IN	NTERIOR				



 OREGON STATE OFFICE
 ROSEBURG DISTRICT

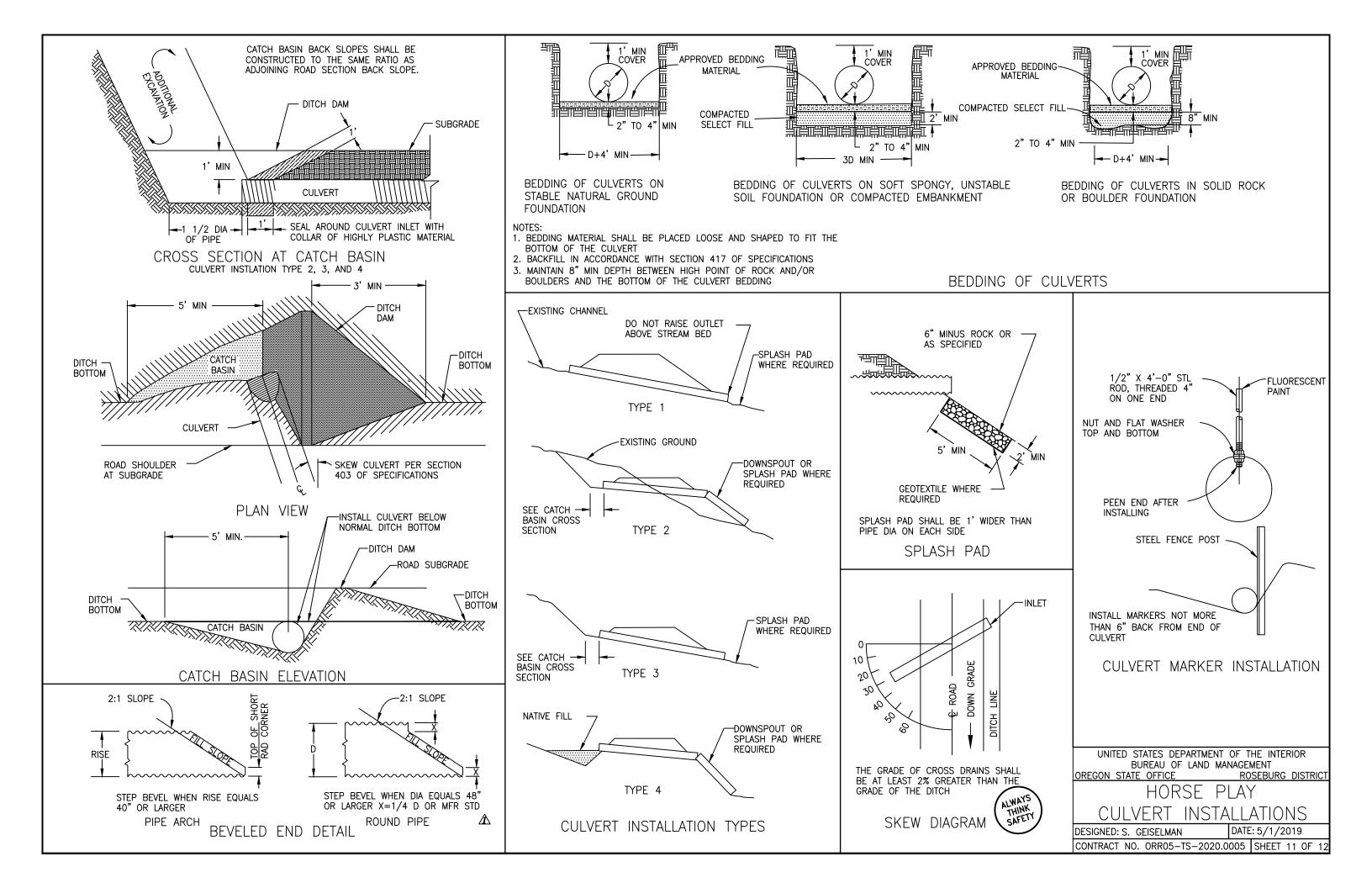
 OREGON STATE OFFICE
 ROSEBURG DISTRICT

 HORSE
 PLAY

 CULVERT
 SUMMARY

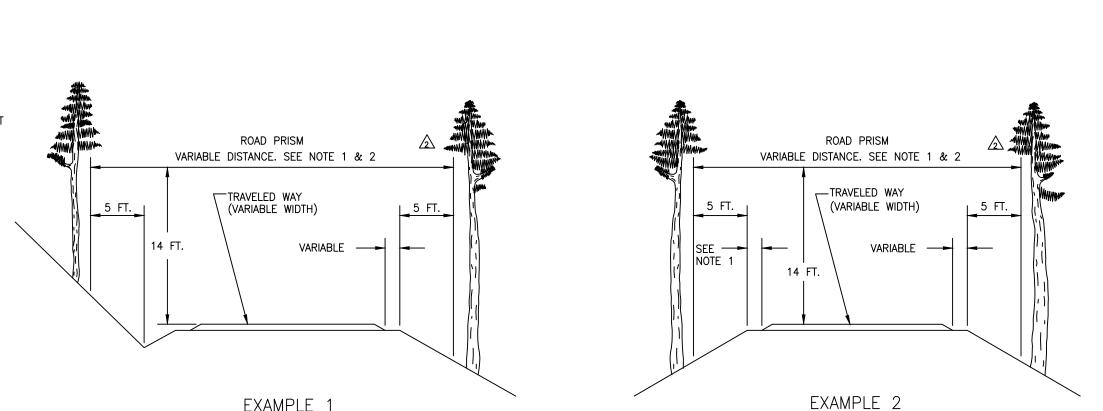
 DESIGNED: S. Geiselman
 DATE: 5/1/2019

 CONTRACT NO. ORR05-TS-2020.0005
 SHEET 10 OF 12

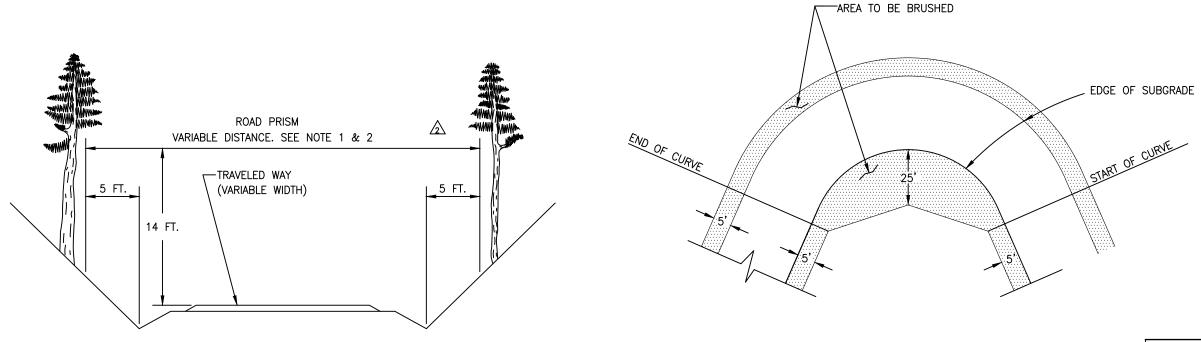




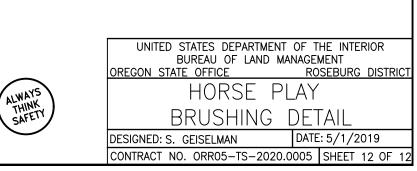
- 1. ALL AREAS WITHIN THE VARIABLE DISTANCE SHALL BE CLEARED OF VEGETATION.
- 2. ALL AREAS WITHIN THE VARIABLE DISTANCE SHALL BE FREE OF ALL OVERHANGING LIMBS AND BRANCHES WITHIN 14 FEET ELEVATION ABOVE RUNNING SURFACE.



EXAMPLE 1



CURVE



EDGE OF SUBGRADE OR TOP OF FILL