Table of Contents

CHAPTER I – RECREATION PLANNING WITHIN THE BLM'S LAND USE PLANNING PROCESS
A. Recreation and the Public Land Manager
B. Purpose of the Handbook
C. Recreation Planning Overview
D. Recreation Planning Framework
E. Outcomes-Focused Management
F. Recreation Planning
G. Recreation Planning Process H. Data and Data Collection
I. Recreation Setting Characteristics
J. Mapping Recreation Setting Characteristics
K. Evaluating Potential Recreation Management Areas
K. Evaluating I otential Recreation Management Areas
CHAPTER II – RECREATION AND VISITOR SERVICES PLANNING
DECISIONS
A. Goals and Objectives
B. Identifying the Desired Recreation Setting Characteristics
C. Interdisciplinary Land Use Plan-Level Management Actions and Allowable Use
Decisions
D. Making Land Use Plan and Implementation Decisions in the Same Planning
Effort
CHAPTER III – LAND USE PLANNING PROCESS
A. Public Laws and Presidential Proclamations
B. Creating a Range of Alternatives
C. Alternative Development
D. Alternatives Considered but Eliminated from Detailed Analysis
E. Affected Environment Description
F. Effects Analysis
G. Defining Environmental Effects
H. Analyzing Environmental Effects
I. Direct, Indirect, and Cumulative Effects Analyses
J. Qualitative and Quantitative Analysis
L. Specific Effects Analysis Considerations for Recreation and Visitor Services M. Development of the Preferred Alternative
N. Publish the Draft Resource Management Plan/Environmental Impact Statement
and Provide a Public Comment Period
O. Responding to Comments
O. Responding to Comments

	P. Prepare and Analyze a Proposed Land Use Plan/Final Environmental Impact Statement
	Q. Publish the Notice of Availability for the Proposed Land Use Plan, Provide a 30-Day Protest Period, and Resolve Protests
	R. Record of Decision/Approved Land Use Plan
C	HAPTER IV – LAND USE PLAN IMPLEMENTATION
	A. Land Use Plan Implementation
	B. Types of Recreation Actions
	C. Recreation Management
	D. Recreation Administration
	E. Information and Education
	F. Monitoring
	Glossary of Terms and Acronyms
	Illustration 1 – Example of a Small Group Discussion Script
	Illustration 2 – Example of a Questionnaire
	Illustration 3 – Recreation Management Area Comparison Table
	Illustration 4 – Actions to Maintain or Enhance Recreation Setting Characteristics
	Illustration 5 – Examples of Effects Analysis
	Illustration 6 – Examples of Monitoring Forms for Social Recreation Setting Characteristics
	Illustration 7 – Example of a Basic Monitoring Strategy for a Recreation Management Area/ Recreation Management Zone
	Appendix 1 – Land Use Planning Checklist for Recreation and Visitor Services
	Appendix 2 – Experience and Benefit Checklist
	Appendix 3 – Recreation Setting Characteristics Matrix
	Appendix 4 – Special Recreation Management Area Template
	Appendix 5 – Extensive Recreation Management Area Template
	Appendix 5 Extensive Recreation intanagement Area Template
	Bibliography

CHAPTER I - RECREATION PLANNING WITHIN THE BLM'S LAND USE PLANNING PROCESS

A. Recreation and the Public Land Manager.

Over the years, many definitions of recreation have differed in their particular emphasis but have shared a common core. The common concept in these definitions is that recreation is a behavior that individuals choose to engage in for the purpose of realizing experiences and personal benefits, such as renewal or refreshment. The visitor attains experiences and benefits by participating in preferred recreation activities in preferred recreation settings.

Visitors to public lands seek satisfying recreation experiences. The goal of the public land manager is to provide opportunities for visitors to obtain desired experiences. The manager accomplishes this goal by planning for and managing the physical, social, and operational settings and the activities that occur within them.

B. Purpose of the Handbook.

The purpose of this handbook is to assist in the planning and management of recreation and visitor services (R&VS) on public lands and adjacent waters. This handbook provides planning guidance at the land use plan (LUP) and implementation level. This handbook also supports the policies in BLM Manual 8320, "Planning for Recreation and Visitor Services," and related program guidance in BLM Handbook H-1601-1, "Land Use Planning."

C. Recreation Planning Overview.

Recreation resources and uses are allocated through the land use planning process. Land use planning includes consideration of various management scenarios for all resources that are present within a geographic area to achieve management goals and objectives. Some form of recreation use and associated recreation resources are typically present on the lands and waters managed by Bureau of Land Management (BLM) field offices. As such, the need for recreation planning emerges.

D. Recreation Planning Framework.

- 1. Three significant changes in managing recreation and leisure services are:
 - a. A growing recognition of how much recreation contributes to the quality of life.
 - b. Changing public values and expectations of land management agencies.
 - c. Advances in recreation management knowledge.
- Advances in recreation knowledge and practices have been responsible for the evolution from activity-based management to experience-based management and, recently, benefitsbased management. Each transition built on the management framework of the previous. Within the BLM, benefits-based management has further transitioned to outcomesfocused management.

E. Outcomes-Focused Management.

Outcomes-focused management is defined as an approach to park and recreation management that focuses on the positive outcomes gained from engaging in recreational experiences.

- 1. **Experiences and Benefits.** Positive recreation outcomes consist of experiences and benefits and are defined by the BLM as:
 - a. **Experiences.** Immediate states of mind resulting from participation in recreation activities that result in benefits.
 - b. **Benefits.** The results of a satisfying recreation experience that improve or maintain a desired condition. These accrue from recreation participation, are both short and long term, and are realized onsite and offsite. Benefits are identified in one of four categories and are described as:
 - (1) **Personal/Individual Benefits.** Accrued when recreation and leisure activities contribute to personal well-being and human development, as well as improved physical fitness and mental health, for individuals.
 - (2) **Social/Community Benefits.** Accrued when recreation activities contribute to the quality of life within communities by encouraging positive lifestyle choices, building social skills, reducing crime, and fostering a sense of community pride and involvement.
 - (3) **Economic Benefits.** Accrued when investments in recreation represent an investment to diversify economies by attracting new businesses and by generating employment opportunities.
 - (4) **Environmental Benefits.** Accrued when participation in recreation and outdoor education programs can help protect the quality of the environment through improved understanding and stewardship of natural, cultural, and historic resources.
- 2. Onsite and Offsite Benefits of Outcomes-Focused Management. The fundamental concept of outcomes-focused management is that benefits endure beyond the onsite recreation experience attained by individuals. Those experiences and onsite benefits stay with the individual when they leave the recreation area and cumulatively lead to offsite beneficial outcomes to communities, economies, and the environment. This linkage between experiences and outcomes can be viewed as a chain as illustrated in Figure 1.

Figure 1 – Linkage Between Experiences and Onsite and Offsite Benefits



3. **Outcomes-Focused Management Framework.** An individual's ability to obtain specific recreational outcomes is highly dependent on the presence of the physical, social, and operational recreation setting characteristics (RSCs) that support those outcomes. In order to incorporate outcomes-focused management into recreation planning, it is critical to understand the relationship between outcomes, recreation settings, actions, and decisions.

Understanding this relationship as a production process provides a useful framework for recreation planning. This framework establishes a basis for determining the allowable uses and management actions required to produce desired RSCs. Figure 2 illustrates the framework by showing how actions and decisions interact with physical, social, and operational settings to provide recreational opportunities and ultimately facilitate the attainment of targeted outcomes.

Figure 2 – Outcomes-Focused Management Framework



- 4. How Outcomes-Focused Management Helps the BLM's Recreation Program. The outcomes-focused management framework helps the BLM understand and meet the public's expectations, allowing recreation managers to explicitly plan and manage recreation settings and better provide visitor services. Outcomes-focused management helps provide direction for recreation planning, budgeting, organization, staffing, and training, leading to a more efficient, cost-effective, and accountable recreation program.
- 5. How Outcomes-Focused Management Helps BLM Visitors. Recreationists are aware of which characteristics contribute to a quality experience. Outcomes-focused management defines and describes these characteristics so that the public is able to understand which experiences will be emphasized, where on the landscape they will be provided, and how they will be protected over time. Planning with outcomes in mind helps recreation managers create and sustain the quality recreational opportunities most desired by our visitors.
- 6. How Outcomes-Focused Management Facilitates Working with Partners. The BLM is not a sole-source provider of recreation opportunities. Therefore, the BLM must collaboratively engage stakeholders, industry, tribes, and other governmental agencies as partners in order to offer recreation opportunities. Outcomes-focused management provides a framework to engage collaborating partners and stakeholders to better and more effectively manage BLM lands. Outdoor recreation should be planned in a regional context and involve recreation providers at all levels. Partners and stakeholders are a primary source of information to determine which recreation opportunities to offer and which outcomes to target. In addition, some recreation opportunities are offered only with the help of partners. Managing for outcomes opens the door to building and strengthening community-based partnerships.
- 7. How Outcomes-Focused Management Improves Implementing, Monitoring, and Evaluating the Performance of the Recreation and Visitor Services Program. The BLM must monitor recreation activities, recreation settings, and outcomes to deliver a quality recreation opportunity while protecting resources. Outcomes-focused management provides standards and indicators to monitor performance in terms of the positive outcomes achieved. Monitoring allows the BLM to evaluate and assess management strategies and implementation actions for effectiveness. Monitoring also provides the basis for determining which management changes, if any, are necessary to achieve the outcome objectives.

F. Recreation Planning.

The LUP establishes allocations for all resources and resource uses that are present, including recreation, and must ensure all program goals and allocations are complementary. The BLM plans for R&VS to address issues, concerns, and potential recreational opportunities identified by BLM staff, other agencies, organizations, or the general public. Decisions on the allocation of resources to reach recreation management goals and objectives are documented in LUPs or LUP amendments.

- 1. Land Use Plan Decisions. The two decision levels of planning are land use and implementation. Land use planning decisions are usually made on a broad scale and customarily guide subsequent site-specific implementation decisions. LUP decisions are made in conjunction with an environmental review pursuant to National Environmental Policy Act (NEPA) procedural requirements. The environmental review helps identify and disclose potential impacts associated with proposed LUP decisions. The environmental review follows a process that includes public participation. Process requirements are described in both BLM Handbook H-1601-1, "Land Use Planning," and BLM Handbook H-1790-1, "National Environmental Policy Act."
 - a. Land use planning decisions for public lands fall into two categories: *desired outcomes* (goals and objectives); and *allowable uses and actions* (including restricted or prohibited uses and actions) anticipated to achieve desired outcomes.
 - b. The required LUP decisions for R&VS are to:
 - (1) Designate recreation management areas (RMAs).
 - (2) Establish R&VS objectives for each RMA.
 - (3) Identify LUP-level supporting management actions and allowable uses for each RMA.
 - c. Recreation Management Area Designation. The BLM designates RMAs for managing R&VS, and the areas are classified as either a SRMA or an ERMA. Both types of areas are recognized as producing quality recreation opportunities and offering beneficial outcomes for recreation participants, recreation-tourism partners, visitor service providers, and communities. R&VS objectives in RMAs are recognized as a primary resource management consideration, and specific management is required to protect the recreation opportunities. The RMA designation is based on recreation demands and issues, RSCs, resolving use/user conflicts, compatibility with other resource uses, and resource protection needs. There is no requirement to designate all lands as RMAs.

RMAs identify where the BLM generally prioritizes the expenditure of funding. However, in undesignated areas, addressing visitor health and safety, resource protection, and use and user conflicts may be of equal or greater importance.

- d. **Special Recreation Management Areas.** A SRMA is an administrative unit where existing or proposed recreation opportunities and RSCs are recognized for their unique value, importance, and/or distinctiveness, especially as compared to other areas used for recreation.
 - (1) Management Focus. A SRMA is managed to protect and enhance a targeted set

of activities, experiences, benefits, and desired RSCs. The LUP may subdivide a SRMA into recreation management zones (RMZs) to further delineate specific recreation opportunities. Within a SRMA, R&VS management is recognized as the predominant LUP focus, where specific recreation opportunities and RSCs are managed and protected on a long-term basis.

(2) Requirements.

- (a) Establish measurable, outcome-focused objectives for SRMAs/RMZs. These objectives must define specific recreation opportunities (i.e., activities, experiences, and benefits derived from those experiences) that will become the focus of R&VS management.
- (b) Identify LUP management actions and allowable use decisions for SRMAs/RMZs.
- (c) Identify necessary management actions and allowable use decisions for R&VS and other programs to achieve SRMA/RMZ objectives.
- (d) Within the R&VS program, identify supporting management actions and allowable use decisions to accomplish the following:
- Sustain or enhance recreation objectives.
- Maintain or enhance the desired physical, social, and operational RSCs.
- Constrain uses, including noncompatible recreation activities that are detrimental to meeting recreation objectives.
- Address visitor health and safety, resource protection, and use and user conflicts (e.g., areas closed to target shooting, camping limitations).
- Address the type(s), activities, and locations where special recreation permits (SRPs) will and will not be issued.
- (3) Within other resource programs, establish terms, conditions, or special considerations necessary to achieve SRMA/RMZ objective(s) (e.g., stipulations on mineral or other development, designations for all types and modes of travel, areas available for livestock grazing, or visual resource management classes). All actions must conform to applicable program policy, regulations, and valid existing rights.
- e. **Extensive Recreation Management Areas.** An ERMA is an administrative unit that requires specific management consideration in order to address recreation use, demand, or R&VS program investments.
 - (1) Management Focus. An ERMA is managed to support and sustain principal

recreation activities and associated qualities and conditions. Management of ERMAs is commensurate with the management of other resources and resource uses. While generally unnecessary, ERMAs may be subdivided into RMZs to ensure R&VS are managed commensurate with other resources and resource uses.

(2) Requirements.

- (a) Establish measurable objectives for ERMAs. These objectives must define the recreation activities and associated qualities and conditions that will become the focus of R&VS management.
- (b) Identify LUP management actions and allowable use decisions for ERMAs.
- (c) Identify management actions and allowable use decisions for R&VS and other programs to achieve ERMA objectives. Ensure all decisions are compatible with other resource objectives. Supporting management actions and allowable use decisions must facilitate the visitor's ability to participate in outdoor recreation activities and protect associated qualities and conditions of specific targeted RSC attributes. For example, specific attributes within the physical RSC component under the visitor facility category might include maintained and marked trails, simple trailhead developments, and basic toilets.
- (d) Within the R&VS program, identify supporting management actions and allowable use decisions to accomplish the following:
- Facilitate visitor participation in the identified outdoor recreation activities.
- Maintain particular RSCs.
- Restrict or constrain uses, including incompatible recreation activities that are detrimental to achieve interdisciplinary objectives.
- Address visitor health and safety, resource protection, and use and user conflicts (e.g., areas closed to target shooting, camping limitations).
- Address the type(s), activities, and locations where SRPs will or will not be issued.
- (3) Within other resource programs, establish terms, conditions, or special considerations necessary to achieve ERMA objectives (e.g., stipulations on mineral or other development, designations for all types and modes of travel, areas available for livestock grazing, or visual resource management classes). All actions must conform to applicable program policy, regulations, and valid existing rights.

f. Public Lands Not Established as Recreation Management Areas.

(1) Management Focus. Public lands that are not designated as RMAs are managed

to meet basic R&VS and resource stewardship needs. Recreation is not emphasized on these lands; however, recreation activities may occur, except on those lands closed to public use. The R&VS are managed to allow recreation uses that are not in conflict with the primary uses of these lands.

- (2) **Requirements.** Management actions and allowable use decisions may still be necessary to address basic R&VS and resource stewardship needs, such as:
 - (a) Visitor health and safety.
 - (b) Use and user conflicts.
 - (c) The type(s), activities, and locations where SRPs will or will not be issued.
 - (d) Mitigation of recreation impacts on cultural and natural resources.
- 2. **Implementation Decisions.** Implementation decisions allow site-specific actions to achieve LUP decisions (see BLM Handbook H-1601-1, "Land Use Planning," Chapter IV, Implementation). If implementation-level decisions are included in the land use planning document to achieve R&VS program objectives, they must have site-specific NEPA analysis (see BLM Handbook H-1601-1, "Land Use Planning," Chapter IV, Implementation; and BLM Handbook H-1790-1, "National Environmental Policy Act," Chapter 6.8) and be clearly distinguished as implementation decisions that are appealable to the Interior Board of Land Appeals. For example, a planning decision to establish designated areas for camping is protestable. Implementation decisions addressing specific site locations, sizes, and amenities are appealable. Making implementation decisions as part of the planning process does not change the administrative remedies or the timing of those remedies.
 - a. Implementation decisions include these four categories:
 - (1) **Management.** Includes recreation management actions, such as commitment of resources, services to be offered to visitors, and the development and provision of facilities (e.g., recreation sites, roads and trails, and concessions).
 - (2) **Administration.** Includes regulatory actions, such as the implementation of allocation systems, permits, fees, use restrictions, and partnership agreements, as well as business plans or fiscal accountability systems and data management protocols.
 - (3) **Information and Education.** Includes information and education actions, such as providing maps, brochures, websites, outreach efforts, events, interpretation, environmental education, signs, and other visitor information delivery services.
 - (4) **Monitoring.** Includes monitoring recreation resources and human use, such as

visitor use and use patterns; recreation-caused resource effects or impacts; visitor satisfaction; and effectiveness or attainment of outcomes-focused management objectives, RSCs, standards, and indicators.

- b. Implementation actions are used to achieve LUP decisions and generally require additional NEPA analysis. Implementation actions may be proposed and approved through:
 - (1) A LUP.
 - (2) An interdisciplinary plan.
 - (3) A recreation area management plan (RAMP).
 - (4) A project plan.
 - (5) A case-by-case basis (e.g., a proposed action in an environmental analysis).
- 3. **Implementation Plans.** Implementation plans for recreation areas are completed as necessary to implement the decisions in the LUP. Subsequent specific recreation planning includes:
 - a. **Recreation Area Management Plan**. Complex R&VS issues may require an implementation-level RAMP, which provides specific direction for on-the-ground implementation of the LUP over a discrete management unit. RAMPs may precede project plans and must address the four implementation categories: management, administration, information and education, and monitoring.
 - b. **Project Plan.** Project plans identify the site and facility design requirements for construction.

G. Recreation Planning Process.

1. Outdoor Recreation Planner's Role.

- a. A successful recreation program requires a firm foundation. This foundation is obtained through the recreation decisions made in the LUP and the other LUP program decisions affecting the recreation opportunities and setting characteristics. Quality LUP decisions can only occur if the recreation planner is engaged in the process and fully understands the process, their role in the process, and the ramifications of other program decisions. For recreation preplan requirements, refer to Appendix 1 Land Use Planning Checklist for Recreation and Visitor Services.
- b. When time is invested to develop clearly defined and specific goals, objectives,

management actions, and allowable uses in a LUP, then these decisions direct subsequent implementation actions. After the LUP is completed, the BLM outdoor recreation planner implements the planning decisions. Thoroughly addressing the recreation program in the LUP will help focus implementation actions.

c. Recreation planning begins with the end in mind, and application of the outcomesfocused management framework provides a logical pathway to develop critical
decisions associated with a LUP (see Figure 3). First, work with interested public land
stakeholders to decide which outcomes and recreation opportunities are to be targeted
(recreation objectives). Then, determine how best to produce those outcomes and
recreation opportunities by identifying (1) desired recreation settings and (2)
supporting management actions and allowable use decisions.

Figure 3 – Application of the Outcomes-Focused Management Framework to Recreation Planning



2. Overview of the Land Use Planning Process for Recreation and Visitor Services.

- a. The application of outcomes-focused management requires recreation planners to consider and address all components of producing recreation opportunities, such as:
 - (1) Experiences and outcomes.
 - (2) Recreation activities.
 - (3) RSCs.
 - (4) LUP-level management actions and allowable uses.
 - (5) Implementation actions.
- b. Therefore, planning for recreation requires:
 - (1) Planning with greater specificity.

- (2) Responding to customer demand.
- (3) Working collaboratively with partners.
- (4) Participating proactively during the planning process by (1) being aware of and engaging in interdisciplinary issues and (2) understanding how recreation decisions affect other resources and conversely how other resource decisions affect recreation.
- c. In order to plan with greater specificity and respond to customer demand, BLM recreation planners must:
 - (1) Determine both the supply of existing physical, social, and operational RSCs and the demand for activities, experiences, and benefits.
 - (2) Identify RMAs based on recreation demand, available recreation settings, and the ability to manage recreation resources.
 - (3) Write objectives for SRMAs that define the specific recreation opportunities (i.e., activities, experiences, and benefits derived from those experiences) which become the focus of R&VS management; and write objectives for ERMAs that define the recreation activities and the associated qualities and conditions which become the focus for R&VS management.
 - (4) Write objectives for all BLM lands within the planning area that address resource or use/user conflicts and visitor health and safety, and mitigate recreation impacts on cultural and natural resources.
 - (5) Identify/implement management actions and allowable use decisions necessary to achieve objectives and RSCs for the R&VS program and other programs.
 - (6) Monitor/evaluate the success of management actions, allowable use decisions, and site-specific implementation actions to achieve R&VS program objectives and maintain RSCs.
- 3. The Planning Cycle and Adaptive Management. The land use planning process is cyclic, allowing for adaptions if monitoring and evaluation indicates that goals and objectives are not being achieved (see Figure 4). Adaptations encompass (1) changing recreation implementation actions or practices, (2) revising supporting recreation management actions and allowable use decisions, or (3) fine tuning the desired RSCs. Over the long term, recreation planning within an adaptive management framework means staying committed to achieving the recreation objectives established in the LUP but being flexible enough in the management approach to achieve those objectives.



Figure 4 – Adaptive Management

For a detailed description of the BLM's land use planning process, refer to BLM Handbook H-1601-1, "Land Use Planning," and/or BLM Handbook H-1790-1, "National Environmental Policy Act." For information on adaptive management, refer to "Adaptive Management: The U.S. Department of the Interior Technical Guide."

H. Data and Data Collection.

Collecting and analyzing data is essential to recreation planning, implementation, monitoring, and evaluation. Data provides a necessary foundation to yield quality recreation opportunities. Anecdotal information is an inadequate substitute. Just as a professional wildlife biologist needs data on habitat condition, species requirements, and populations, the recreation planner requires data on RSCs, outcomes, and use levels.

The BLM's recreation customers know what contributes to a quality recreation experience. The BLM needs to understand stakeholder concerns about protecting the quality of the recreation settings and the resulting outcomes that are realized. R&VS data regarding what contributes to a quality recreation opportunity must be obtained from visitors, communities, and other recreation providers. Collecting and analyzing data begins the process to allow managers to create the quality recreational opportunities most desired by stakeholders and visitors.

Assessments, inventories, monitoring records, and other forms of data collection are used to understand recreation uses and resources in the planning area. These data may include information on the use of and/or demand for public land recreation opportunities and existing and desired RSCs.

Data assembled to support all planning phases must be sufficient to address the nature and complexity of existing and potential issues or concerns. It is generally unnecessary to collect recreation-related data for the entire planning area. Site-specific data should only be collected in areas that are currently designated or have the potential to be designated as RMAs, areas that have high use, or where use/user issues exist.

This area/site-specific information will then be used when identifying alternatives, management actions, allowable uses, and their associated impacts. These data help to establish alternatives and objectives, as well as to analyze and focus implementation actions.

1. Data Collection and the Land Use Planning Process.

- a. Data should be collected and used during the following steps of the LUP process:
 - (1) Issue Identification.
 - (2) Planning Criteria Development.
 - (3) Data Collection and Inventory.
 - (4) Analysis of the Management Situation.
 - (5) Alternative Formulation.
 - (6) Impact Analysis.
- b. Data are also used in implementation of the LUP. Specifically, data are used to monitor and evaluate recreation objectives, goals, and the effectiveness of management actions. During development and implementation of the LUP, data specifically help to:
 - (1) Provide baseline information.
 - (2) Describe the existing situation.
 - (3) Establish objectives, analyze alternatives, and support planning decisions.
 - (4) Determine progress in achieving goals and objectives.
 - (5) Determine if objectives are being met over the life of the plan.
 - (6) Determine if management approaches should be adapted to better achieve planning objectives.

- 2. Considerations Related to the Collection and Protection of Data. Federal statutes and regulations have established requirements about collecting data. Of particular note are the restrictions under the Federal Advisory Committee Act, the Paperwork Reduction Act, and the Privacy Act. The use of data collection techniques must be in compliance with these statutes and the Office of Management and Budget information collection guidelines.
 - a. **Federal Advisory Committee Act.** As a federal agency, the BLM must adhere to the Federal Advisory Committee Act and all associated guidelines. Collecting qualitative data regarding recreation use may require many face-to-face encounters with stakeholders. Persons collecting these data must be aware of and adhere to Federal Advisory Committee Act rules and guidelines to ensure the legality of the data collection effort. In doing so, the BLM may:
 - Meet with a number of persons collectively to obtain their individual views.
 - Listen to and record individuals' opinions and their sharing of information.
 - Obtain advice from representatives of various existing organizations where each representative individually provides advice on behalf of their organization.
 - Return the discussion to the original format of the meeting (i.e., individual advice) when it appears that the audience is moving toward consensus or a common point of view.

The BLM may not:

- Solicit consensus or a common point of view from the assemblage of individuals.
- Receive advice or recommendations from the assemblage "as a group."
- b. **Paperwork Reduction Act.** The Paperwork Reduction Act of 1995 requires agencies to obtain approval from the Office of Management and Budget before requesting most types of information from the public. "Information collections" include forms, interviews, and recordkeeping requirements. The approval process has specific requirements that often take a year to complete. Planners should consult managers if they anticipate using any of the techniques covered under this law.
- c. **Privacy Act.** As a general rule, avoid collecting any information that can be associated with a particular individual, as this information must be protected and kept confidential. The Privacy Act of 1974 protects records that can be retrieved by personal identifiers such as a name, social security number, or other identifying numbers and symbols. An individual is entitled to access his or her records and to request correction of these records if applicable.
- 3. **Opportunities for Assistance in Data Collection.** When collecting data for planning purposes, it is important to document how and where the data were collected. This information becomes part of the administrative record.

- a. **Federal Advisory Committee Act-Chartered Committees.** Consistent with the Federal Advisory Committee Act, consider using Resource Advisory Committees or other committees chartered by the Federal Advisory Committee Act as a source of information and to assist with data gathering. The act provides specifically chartered committees with the authority to provide recommendations to the BLM. Guidelines for working with advisory committees can be found in 43 CFR 1784.
- b. **Assistance from Partners.** Work with colleges, universities, recreation districts, or other institutions that already routinely collect recreation, travel, and tourism data as part of their ongoing research. These entities can often provide relevant data to complement and enhance the data collected by the BLM.
- c. Assistance from Cooperating Agencies. Cooperating agency status provides a formal framework for governmental units—local, state, tribal, or federal—to engage in active collaboration with the BLM to implement the requirements of NEPA. The cooperating agency relationship is distinctive, moving beyond consultation to engage officials and staff of other agencies in a working partnership. Cooperating agencies can often share skills and resources to help shape BLM LUPs to better reflect the policies, needs, and conditions of their jurisdictions and the citizens they represent.
- 4. **Understanding Qualitative Versus Quantitative Data.** Data are classified as either qualitative or quantitative. Both types of data are useful to understand social situations and interaction, as well as people's values, perceptions, motivations, and reactions. Gathering data is a form of social science research that is critical to the management of recreation resources.

a. Qualitative Data.

- (1) Data that deals with descriptions, values, and interests.
- (2) Qualitative data are presented in narrative form and are rich in detail and describe people's attitudes and opinions.
- (3) These data can be observed, not measured.
- (4) These data are subjective.

b. Quantitative Data.

- (1) Data that can be measured.
- (2) Deals with numbers.
- (3) Presented in numerical form including quantities, percentages, and statistics.

- (4) These data are less subjective.
- 5. **Supply and Demand.** Data are collected to understand recreation supply and visitor demand. Understanding the relationship between supply and demand through the visitor's perspective is critical. There is a direct relationship between an individual's ability to obtain specific experiences/benefits (i.e., demand) and the setting characteristics associated with the experiences/benefits (i.e., supply). In the past, recreation planners were diligent in collecting data about visitor use levels and recreation activities, and while this is useful, it is incomplete. To offer quality recreation opportunities, we must understand why people choose to recreate in a particular location.
 - a. **Assessing Demand.** Demand information includes people's desired activities, experiences, benefits, and settings. Identifying demand requires the collection of data to determine which recreation activities and accompanying experiences and benefits are desired by the visitor. It is also necessary to identify the RSCs required to produce those experiences and benefits. Collect this information geographically in order to tie visitor preferences for recreation opportunities to the landscape.
 - b. Identifying Recreation Trends. Trend data demonstrate national, regional, and/or local changes in demand for certain recreation activities and outcomes. Trend data are used to determine changes in the type and degree of recreation activities occurring in specific areas. Awareness of these changes helps determine future demand for recreation opportunities. Information sources include:
 - RMA monitoring data.
 - BLM field office staff professional knowledge.
 - Recreation Management Information System data.
 - U.S. Forest Service National Visitor Use Monitoring data.
 - National Survey on Recreation and the Environment.
 - Concessionaire and outfitter and guide data.
 - State fish and game agency data on hunting, fishing, and wildlife viewing.
 - State comprehensive outdoor recreation plan.
 - Neighboring jurisdiction information.
 - Survey data.
 - U.S. Census Bureau data.
 - Private sector data (e.g., Outdoor Industry Association).
 - Economic Profile System (Headwaters Institute/BLM planning tool).
 - State, regional, and local tourism agencies.
 - State, regional, and local recreation businesses.
 - State, regional, and local chambers of commerce.
- 6. Collecting Qualitative Data Concerning Activities, Experiences, and Benefits.

 Qualitative data documents the experiences and benefits associated with a quality recreation opportunity. These data help the BLM understand the who, what, when, where,

and why people recreate in specific areas (outcomes) and what influences these outcomes (setting characteristics). The experience and outcome data allow the BLM to better plan for, offer, and measure what visitors consider quality recreation opportunities.

Collecting these data requires a dialogue between the BLM and existing and potential visitors, residents, partners, community leaders, and other stakeholders to determine:

- What activities are preferred?
- What experiences are realized when participating in these preferred activities?
- What individual, social, economic, and/or environmental benefits are attained onsite?
- What benefits stay with the individual when they leave the recreation area, and what benefits cumulatively lead to offsite beneficial outcomes to communities, economies, and the environment?
- What RSCs support the desired experiences and benefits?

Various techniques can be used to ask these questions and document responses. These are discussed later in this section.

When collecting qualitative data, use the Experience and Benefit Checklist found in Appendix 2 as a foundation to facilitate data collection. This checklist is used as a tool to help the planner understand and describe the outcomes (i.e., experiences and benefits) that recreationists realize from participating in specific activities. When collecting data for an existing or proposed RMA, the relationship between an identified location and the activity, experiences, and benefits must be retained. These data do not have to be collected for the entire planning area but must be collected for existing RMAs that are proposed for retention and for potential new RMAs.

- 7. **Communication Methodologies.** The following techniques are used to gather information from stakeholders. Regardless of which technique is used, when collecting data for an existing or proposed RMA, the relationship between an identified location and the activity, experiences, and benefits must be retained.
 - a. **Reframing.** Reframing is changing the way a question is asked to determine the stakeholder's interests. The objective is to communicate with stakeholders to understand their issues by discovering what is important to them. How does the issue interfere with what they value? In this case, interest is interpreted as which activities, settings, experiences, and outcomes our stakeholders are interested in and where they recreate.
 - b. **Appreciative Inquiry.** Ask positive questions to learn what an individual values in a place, activity, or experience. By asking our stakeholders positive questions, the BLM engages them in the process and fosters positive relationships.
 - c. Facilitation. When formally meeting with the public and stakeholders, it is

recommended to use a facilitator to ensure that the discussion flows in a constructive direction and manner. Facilitators introduce ground rules and use various other techniques to assist facilitating the group discussion. Proper facilitation does not lead the group to certain conclusions or consensus but rather ensures that a variety of opinions are expressed and documented. When choosing a facilitator, it is important that their skills and training are equivalent to the complexity of the issues to be discussed. A recorder should also be present to accurately capture and document the discussion. In some cases, the facilitator may also have to serve as the recorder.

d. **Informal Discussions.** Document these discussions when used during a planning effort. This information may supplement survey and/or small group discussion results. The information is also valuable when developing a small group discussion script or survey questions.

Figure 5 provides examples of how to frame questions during informal conversations with onsite visitors, local service providers, or small groups. Expand the discussion beyond a dialogue about activity participation to obtain outcome and recreation setting information. Document the discussions immediately after talking with the person or group. Always remember to "think like a visitor."

Figure 5 – Sample Questions for Obtaining Outcome and Recreation Setting Information

Geographic Location	Where do you usually recreate, and how did you find out about this area?			
Activities	What kind of activities do you participate in while in the area?			
Recreation Experiences and Benefits	Why do you recreate here? What kinds of experiences or benefits do you or the local community receive through recreating here? (Be familiar with the Experience and Benefit Checklist found in Appendix 2 to help understand the types of experiences and outcomes expressed.)			
Recreation Setting Characteristics	Are the qualities and conditions of the recreation area correct, or do changes need to be made to: (1) the landscape, (2) the way people use the area, (3) the numbers of visitors, (4) the level of management, or (5) the level of visitor services?			
Land Use Plan or Implementation Actions	If you were the boss, what kinds of management actions would you do to improve qualities and conditions of the recreation area?			

8. Techniques for Gathering Data.

a. **Small Group Discussions.** These discussions involve a small group of people (usually 6 to 10) who are interviewed at the same time to collect qualitative and quantitative data. A skilled facilitator guides participants through a "script" that encourages participants to express their values and opinions relating to specific preferences for activities, experiences, benefits, settings, and desired visitor services. See Illustration 1 for an example of a small group discussion script.

Group members must share a common interest, which encourages open and free communication and creates an environment to share distinct values, attitudes, and perceptions. These common interests include individual activities (e.g., hiking), groupings of activities (e.g., nonmotorized uses), or a place (e.g., Bennett Hills). Consensus building is not a goal of the small group discussion technique.

- b. **Scoping Meetings.** Scoping meetings are a form of public involvement and are commonly used in preparing LUPs. The R&VS program should take advantage of these meetings by posing recreation-related questions to those who attend. Providing participants with a map allows them to associate their responses with specific areas. Typical questions may include: where do you recreate, what activities do you participate in, and why is the area important? Responses provide specific information that helps the BLM understand public interests.
- c. **Questionnaires and Surveys.** Questionnaires and surveys can range from very simple to quite complex. The terms questionnaire and survey are often used interchangeably. A questionnaire is a list of questions people answer. See Illustration 2 for an example of a questionnaire. A survey is the process used to gather data and may include questionnaires and face-to-face and telephone interviews. Some additional factors to consider when using questionnaires and surveys include:
 - (1) Any survey instrument and methodology done by or for the BLM must be approved in advance through an information collection request to the Office of Management and Budget.
 - (2) The BLM can work in conjunction with universities and other agencies that may need or want similar data.
 - (3) More indepth studies are sometimes desired for heavily visited or high-profile recreation attractions.
 - (4) Onsite visitor surveys provide an opportunity to collect nonresident data.
 - (5) Surveys and questionnaires must be properly designed, administered, and

analyzed if they are to provide valid information. Surveys and questionnaires should be focused to better understand land use planning issues and desired outcomes.

- (6) Data collected in small group discussions should be used to determine the need for a subsequent visitor survey. If a visitor survey is desired, use the data collected in small group discussions to design the questionnaire.
- (7) Depending on the specialist's knowledge of the area and activities, informal discussions and professional knowledge may be used to help prepare questionnaires.
- (8) When preparing survey questions, use the Experience and Benefit Checklist (see Appendix 2).
- 9. Collecting Data Concerning Desired Recreation Setting Characteristics. Collect data to identify which recreation settings best enhance the preferred activities, experiences, and benefits respondents desire in a particular location. Ask questions about which components of the recreation setting (physical, social, and operational) are highly valued. If, for example, the naturalness characteristic is highly valued, ascertain the visitor preference for (1) making the area more naturally appearing, (2) leaving the area as is, or (3) allowing more manmade landscape alterations.

Answers to these questions will help the recreation planner determine existing and desired RSCs and understand which RSCs should be supported by interdisciplinary management actions and/or allowable uses. Identifying and discussing RSCs is important to the land use planning process because they:

- Provide information that can be used to relate and display characteristics that comprise the recreation setting.
- Move recreation management/planning beyond thinking only about activities.
- Provide baseline information about existing recreation settings (supply) and the desired recreation settings (demand).
- Offer a credible, systematic approach to analyze the consequences of resource decisions on recreation opportunities.
- Help identify management actions and allowable use decisions that are necessary to address the protection of recreation settings in RMAs.

I. Recreation Setting Characteristics.

Visitors seek a diverse range of setting-dependent outdoor recreation opportunities. They choose to recreate in different areas based on the qualities and conditions of the area and because they desire to have distinct recreation experiences. For example, primitive camping in a backcountry valley by a remote lake offers a different set of outcomes than camping in a highly developed campground adjacent to a rural reservoir. Engaging in the same activity in different settings can produce different recreation outcomes.

By combining various RSCs, the BLM can produce different recreation opportunities. Since it can be challenging to determine and manage the appropriate outdoor recreation settings that produce desired recreation outcomes, the BLM has a tool to meet this challenge, the Recreation Opportunity Spectrum (ROS).

1. **Recreation Opportunity Spectrum.** The ROS was developed to provide a guide for recreation inventory, evaluation, management, planning, and decisionmaking. The framework describes the mix of possible outdoor recreation settings that produce recreation experiences. To make the ROS easy to use, the spectrum was subdivided into ROS classes ranging from primitive to urban (see Figure 6 – Recreation Opportunity Class Spectrum). The classes are named only to help describe a recreation setting spectrum for recreation management. For example, the "primitive" class is not exclusive to wilderness, wilderness study areas, or lands with wilderness characteristics and may be used elsewhere.

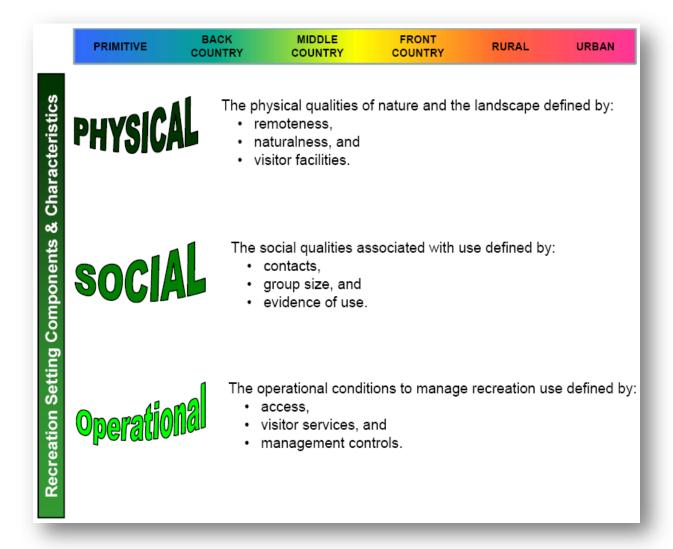
Figure 6 – Recreation Opportunity Class Spectrum

PRIMITIVE BACK MIDDLE FRONT COUNTRY COUNTRY COUNTRY COUNTRY



The continuum of classes can be characterized by three components—physical, social, and operational qualities and conditions of the recreation area. The BLM refers to these components as RSCs (see Figure 7 – Components and Characteristics of a Recreation Setting). Each component is further defined by characteristics such as remoteness, group size, and management controls. This provides a way to describe a geographical location's recreational qualities and conditions.

Figure 7 – Components and Characteristics of a Recreation Setting



- 2. **Recreation Setting Characteristics.** Traditionally, the ROS process mapped the physical, social, and operational RSCs separately and then combined all maps into one final composite map. This often resulted in inconsistencies between the physical, social, and operational recreation settings. The conflicts were resolved by emphasizing the physical character of the landscape or averaging the differences. Unfortunately, this often resulted in a misrepresentation of the social and operational qualities of the recreation area, making the ROS difficult to understand and implement. In response, the BLM has modified the application of the ROS by not requiring the integration of the physical, social, and operational RSCs into one final composite map. Modifying ROS allows the existing and desired recreation setting components and characteristics to be displayed and described individually.
 - a. Considering recreation setting components and characteristics separately:

- (1) Eliminates the need to resolve inconsistencies between classes.
- (2) Accurately depicts the current recreation settings.
- (3) Displays the complexity of the recreation setting.
- (4) Provides clear implementation direction.
- (5) Creates adaptive and useful planning products.
- b. To describe the recreation setting of a particular place or area, the classes, components, and characteristics can be:
 - (1) Described through a narrative.
 - (2) Illustrated in matrix form (see Appendix 3 Recreation Setting Characteristics Matrix).
 - (3) Illustrated on maps.
- c. These formats are used to:
 - (1) Delineate and classify existing RSCs.
 - (2) Identify the desired RSCs for recreation areas.
- d. As with the ROS, this concept can be customized to meet the following planning needs:
 - (1) Classes can be added, split, or merged.
 - (2) Characteristics can be added or deleted.
 - (3) Class names can be changed.
 - (4) Class descriptions can be modified.
 - (5) However, the concept of a spectrum must remain intact.
- 3. **Inventorying and Describing Recreation Setting Characteristics.** Recreation supply consists of RSCs. The RSCs are used to: (1) inventory recreational resources, (2) describe a recreation setting for a geographic location, (3) match settings and experiences recreationists desire with available recreation opportunities within the planning area, (4) estimate the consequences of proposed management decisions on recreational

opportunities, and (5) provide the basis for considering recreation values in the land use planning process.

Collecting detailed recreation setting data for the entire planning area is generally unnecessary. Such data should be collected where recreation may be considered a primary resource management consideration. However, inventorying RSCs outside existing or potential RMAs can offer useful data to support other LUP decisions. At a minimum, the existing physical, social, and operational RSCs should be described in a narrative format, based on the descriptions in the RSC matrix (see Appendix 3) for existing or potential RMAs. RSCs can also be described in a matrix or map format.

a. Narrative Format. The narrative format (see Figure 8 for an example) may be the most useful format to succinctly describe the existing settings in documents that are addressing numerous and complex RMAs. The narrative should describe the existing physical, social, and operational RSCs for existing and potential RMAs. This information is based primarily on field staff observations, monitoring data, and existing management plans and amendments.

Figure 8 – Narrative Format Example Describing Existing RSCs

Existing Physical RSCs for Black Mountain SRMA

Remoteness: Almost all BLM lands are within ½ mile of primitive roads and motorized trails.

Naturalness: The existing natural landscape has been retained. The few landscape modifications are not visually obvious or evident. The recreational developments are within the existing character of the landscape.

<u>Visitor Facilities:</u> Simple/basic recreation developments at trailheads, along with maintained/marked trails are found onsite.

Existing Social RSCs for Black Mountain SRMA

<u>Contacts (avg.):</u> During the high season (May – Oct), participants encounter a season average of up to 6 encounters per day away from trailheads. During the low season, participants encounter a season average of up to 3 encounters per day away from trailheads.

<u>Group Size (avg.):</u> Participants encounter a season average of up to 6 people per group.

<u>Evidence of Use:</u> A few small localized areas of vegetation alteration and compacted/bare soils. Surface vegetation is showing some wear and bare soils. Sounds of people occasionally heard along routes.

Existing Operational RSCs for Black Mountain SRMA

<u>Access (types of travel):</u> Public recreational access is by mountain bike on the mesa tops and by off-highway vehicle in the canyon bottoms. The area is not accessible by low-clearance vehicles.

<u>Visitor Services/Info:</u> No brochure/map is available. General information is available on the field office website. Minimum directional signs are installed on routes. BLM staff is rarely present to provide onsite visitor assistance.

<u>Management Controls:</u> A moderate degree of visitor and land use controls are exercised through camping and travel management restrictions. Basic user regulations posted at trailheads.

27

b. **Matrix Format.** The advantage of using the matrix format is that it provides a description of existing RSCs and is a visual tool to display existing RSCs for documents and public/staff discussions. This complements RSC narratives by displaying the range of classes that exist in the RMA. The matrix format is useful since some RSCs are difficult to map (e.g., group size, evidence of use, visitor services, and management controls). The classes for each RSC can be highlighted to graphically show the supply of existing recreation settings (see Figure 9 for an example).

Figure 9 – Matrix Format Example Depicting Existing RSCs for a SRMA/RMZ

Existing RSCs

PHYSICAL COMPONENT - Qualities of the Landscape

	Primitive Classification	Back Country Classification	Middle Country Classification	Front Country Classification	Rural Classification	Urban Classification
Remoteness (approx. distance from routes)	More than ½ mile from either mechanized or motorized trails/routes.	Within ½ mile of mechanized trails/routes.	Within 14 mile of four-wheel drive vehicle, ATV, and motorcycles routes. (BLM-identified "Primitive Roads" and "Motorized Trails").	Within 15 mile of low-clearance or passenger vehicle routes (BLM- identified "Roads", includes unpaved county roads and private land routes).	Within 16 mile of peved/primary roads and highways.	Within It mile of streets and roads within municipalities and along highways.
Naturalness (landscape texture, form, line, color)	Undisturbed natural landscape.	Natural landscape with modifications in harmony with surroundings and not visually obvious (e.g., stock ponds, habitat treatments, historic structures).	Character of the natural landscape retained. A few modifications contrast with character of the landscape (e.g., fences, diliches).	Character of the natural landscape partially modified but none overpower natural landscape (e.g., structures, utilities).	Character of the natural landscape considerably modified (e.g., agriculture, residential, airstaps, or industrial alterations).	Urbanized developments dominate landscape.
Visitor Facilities	No structures. Foothorse and water trails only.	Developed trails made mostly of native materials such as log bridges. Structures are rare and isolated.	Maintained and marked traits, simple traithead developments, and basic toilets.	Rustic facilities such as campsites, restrooms, trailheads, and interpretive displays.	Modem facilities such as campgrounds, group shelters, boat launches, and occasional exhibits.	Elaborate full-service facilities such as laundry, restaurants, and groceries.

SOCIAL COMPONENT - Qualities Associated with Use

	Primitive Classification	Back Country Classification	Middle Country Classification	Front Country Classification	Rural Classification	Urban Classification
Contacts (avg. # of other groups)	Fewer than 3 encountersiday at camp sites and fewer than 6 encountersiday on travel routes.	3-6 encounters/day off travel routes (e.g., campsites) and 7-15 encounters/day on travel routes.	7-14 encountersiday off travel routes (e.g., staging areas) and 15-29 encountersiday on travel routes.	15-29 encountersiday off travel routes (e.g., campgrounds) and 30 or more encountersiday on travel routes.	People seem to be generally everywhere.	Busy place with other people constantly in view.
Group Size (average)	Fewer than or equal to 3 people per group.	4-6 people per group.	7-12 people per group.	13-25 people per group.	26-50 people per group.	Greater than 50 people per group.
Evidence of Use	No alteration of the natural terrain. Footprints only observed. Sounds of people rare.	Areas of alteration uncommon. Little surface vegetation wear observed. Sounds of people infrequent.	Small areas of alteration. Surface vegetation showing wear with some bare soils. Sounds of people occasionally heard.	Small areas of alteration prevalent. Surface vegetation gone with compacted soils observed. Sounds of people regularly heard.	A few large areas of alteration. Surface vegetation absent with hardened soils. Sounds of people frequently heard.	Large areas of alteration prevalent. Some erosion. Constantly hear people.

OPERATIONAL COMPONENT - Conditions Created by Management and Controls over Recreation Use

	Primitive Classification	Back Country Classification	Middle Country Classification	Front Country Classification	Rural Classification	Urban Classification
Public Access (types of public travel allowed)	Foot, horse, and nonmotorized float boat travel.	Mountain bikes and perhaps other mechanized use, but all is nonmotorized.	Four-wheel drive vehicles, ATVs, dist bikes, or snowmobiles, in addition to nonmotorized, mechanized use.	Two-wheel drive vehicles predominant, but also four-wheel drives and nonmolorized, mechanized use.	Ordinary highway auto and truck traffic is characteristic.	Wide variety of street vehicles and highway baffic is ever present.
Visitor Services (and information)	No maps or brochures available onsite. Staff rerely present to provide onsite assistance.	Basic maps, staff infrequently present (e.g., seasonally, high- use periods) to provide onsite assistance.	Area brochures and maps, staff occasionally (e.g., most weekends) present to provide onsite assistance.	Information materials describe recreation areas and activities, staff periodically present (e.g., weekdays and weekends).	Information materials, plus experience and benefit descriptions.Staff regularly present (e.g., almost daily).	Information materials, plus regularly scheduled onsite outdoor demonstrations and dinics.
Management Controls (regulations)	No onsite posting/signing of visitor regulations, interpretive information, or ethics. Few use restrictions.	Basic user regulations at key access points. Minimum use restrictions.	Some regulatory and ethics signing. Moderate use restrictions (e.g., camping, human waste).	Rules, regulations, and ethics clearly posted. Use restrictions, limitations, and/or closures.	Regulations strict and ethics prominent. Use may be limited by permit, reservation, etc.	Enforcement in addition to rules to reduce conflicts, hazards, and resource damage.

NOTE: This matrix can be customized to meet particular planning needs: 1) classes can be added, split, or merged; 2) characteristics can be added or deleted; 3) class names can be changed; and 4) the text can be modified. However, the concept of the spectrum must remain intact.

c. Map Format. Mapping is an optional format for displaying RSCs in a LUP. Maps depict the: (1) qualities of the landscape (physical), (2) qualities associated with use (social), and (3) conditions created by management (operational) (see Figures 10, 11, and 12). Mapping allows for quantitative analysis, which is used for statistical or numerical comparison of alternatives. RSC maps may be developed for existing and potential SRMAs, all RMAs, or the entire planning area. Mapping the entire planning area offers useful data to support other LUP decisions, such as identifying non-wilderness study area lands with wilderness characteristics, travel management areas, and route designations. Use the RSC narrative and/or the RSC matrix to help construct physical, social, and operational maps.

Figure 10 – Map Format Example Displaying Existing Physical RSCs

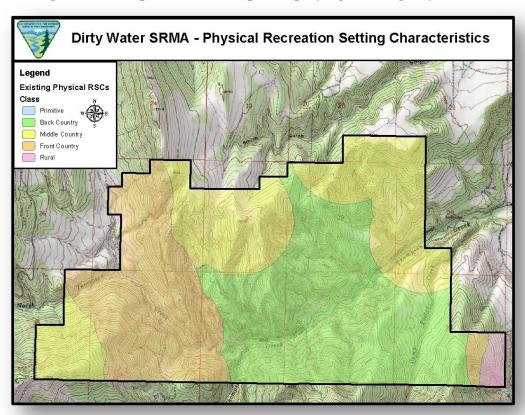


Figure 11 – Map Format Example Displaying Existing Social RSCs

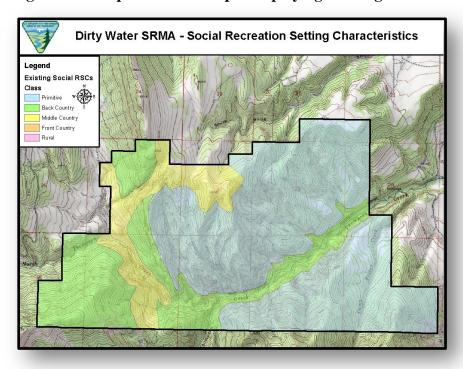
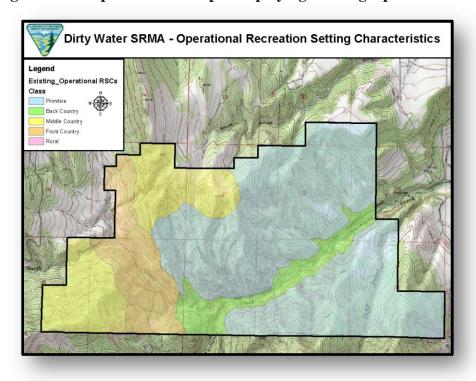


Figure 12 – Map Format Example Displaying Existing Operational RSCs



J. Mapping Recreation Setting Characteristics.

This section explains how to map the physical, social, and operational setting components of existing RSCs. The social and operational components often receive less attention; however, the social and operational recreation setting strongly impacts a visitor's recreation experience. Building physical, social, and operational RSC maps is a geographic information system (GIS) exercise that requires the location of the following types of information:

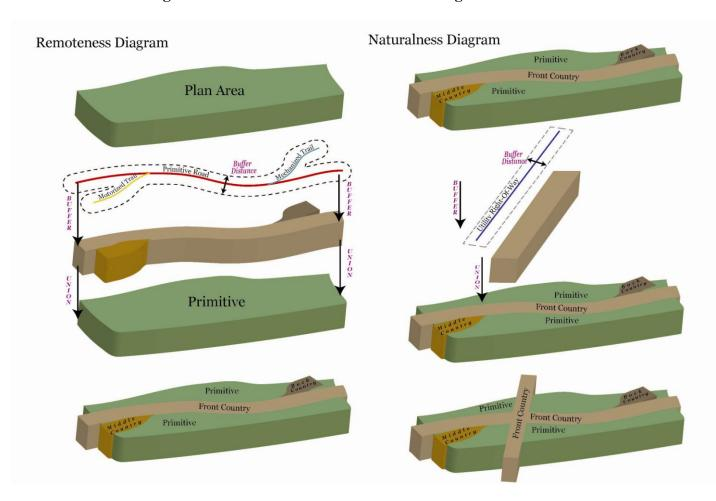
- Roads, primitive roads, and trails.
- Airstrips.
- Infrastructure or developments (i.e., power lines, fences, stock ponds, pipelines, communication sites, and canals).
- Navigable lakes, rivers, and waterways.
- Travel designations.
- Visitor density/contacts.
- Operational restrictions on modes of travel.

The following are additional considerations for mapping RSCs:

- When mapping RSCs, involve other BLM staff, interdisciplinary team members, and the public who have local knowledge of the planning area.
- Map the RSCs that have been identified as determinative (i.e., having the most influence on the desired recreation opportunities).
- Map the RSCs without regard to land ownership. Mapping all lands is critical because RSCs on adjacent federal, state, local government, tribal, and private lands influence settings on public lands. Display the RSCs only on public lands to avoid conveying any perception that the BLM will be making decisions for lands not under its jurisdiction.
- The planner and the GIS specialist must coordinate when creating maps. The GIS specialist is best able to determine which GIS tools to use. The planner is best able explain the RSC matrix and to describe which data should be displayed.
- Document all assumptions in the metadata, and consistently use these assumptions through all phases of planning.
- Label maps by listing the incorporated attributes. For example, a physical RSC map includes remoteness, naturalness, and visitor facilities attributes, and a physical RSC map includes a remoteness attribute.
- If physical, social, or operational characteristics change by season, it may be necessary to make maps based on the season of use (i.e., summer, hunting season, and winter).
- 1. **Creating the Physical Recreation Setting Map.** Mapping the physical recreation setting displays the attributes of remoteness, naturalness, and visitor facilities.
 - a. **Remoteness Characteristic.** Mapping the remoteness characteristic displays the

remoteness from human modifications associated with roads or trails. The resulting map is considered the base physical map. Creating the physical map requires travel management data on trails, primitive roads, roads (e.g., BLM, county, state, federal, and possibly private), and route designations. Creating the map also involves delineating class boundaries (e.g., primitive to urban) using distance criteria from routes in the RSC matrix (i.e., backcountry - within ½ mile of mechanized routes). See Figure 13 for an example of a remoteness diagram. For the RSC matrix, see Appendix 3. The distance criteria can be adjusted based on topography or vegetation. For example, if the area is forested or mountainous, the distances can be reduced to better display existing conditions. This may require manually digitizing class boundaries using topographical data or aerial photos. Refine the base physical map as additional route data become available or as route systems are revised during the planning process. The physical recreation setting map may be completed for the entire planning area or just for RMAs based on planning and analysis needs.

Figure 13 – Remoteness and Naturalness Diagrams



- b. Naturalness Characteristic. The naturalness of an area considers human modifications that were not captured when mapping the remoteness characteristic. By including naturalness attributes in the physical recreation setting map, the base physical map is more inclusive of all human modifications and not just the impacts of modifications associated with routes. Human modifications can include areas of industrial development, utilities, rights-of-way, livestock structures, fences, habitat treatments, or private land developments. Although the final product more accurately depicts the physical recreation setting, it requires more time and more resource information. Also, consider whether some nonnatural features (e.g., water guzzlers or stock ponds) or landscape alterations (e.g., wildlife habitat treatment) may or may not affect the visitor's experience. The decision to refine the base physical map is a matter of professional judgment and the extent of issues that are being addressed in the LUP. See Figure 13 for an example of a naturalness diagram.
- c. **Visitor Facilities Characteristic.** The physical attributes of visitor facilities (e.g., recreation developments) can also be considered to refine physical class boundaries. As with the naturalness component, refinements of the physical map should reflect the area where the visitor's experience is influenced by the facility.
- Creating the Social Recreation Setting Map. Mapping the social recreation setting displays the social attributes of a recreation area, including visitor density and visitor impacts.
 - a. Contacts Characteristic. Develop the base social map by using the contacts characteristics in the RSC matrix (see Appendix 3). The number of other groups contacted can give an indication of visitor density and crowding, which strongly affect the visitor's experience. This information is essential when considering recreation carrying capacities in an attempt to create quality recreation experiences. The numbers of contacts are usually estimated using professional knowledge when visitor use data are not available. This represents the base social map.
 - b. **Group Size and Evidence of Use Characteristics.** Average group sizes and evidence of use characteristics can also be considered to refine social class boundaries. Use the class descriptions in the RSC matrix (see Appendix 3).
 - Social data is important, but it is often overlooked. Overall visitor use estimates are not sufficient to create RSC maps or make accurate decisions concerning how to manage social recreation settings. A specific effort should be made to begin collecting social contact data 1-2 years in advance of the planning process. When this is not possible, make estimates from the best available data. Sources include:
 - (1) Basic observation/professional knowledge.
 - (2) Small group discussions.

- (3) Surveys.
- (4) Monitoring (vehicle counters, fee envelopes, sign-in sheets, BLM patrol logs).
- (5) User groups and commercial outfitters.
- 3. **Creating the Operational Recreation Setting Map.** Mapping the operational setting displays the managerial attributes for an area encompassing public access, visitor services, and management controls/regulations. Creating the operational RSC map requires route designation data and any additional route/access restrictions.
 - a. **Access Characteristic.** Develop the base operational map by mapping the types of public access allowed, as described in the RSC matrix (see Appendix 3). The public access characteristic displays the type of public access allowed on routes, not the physical type of route on the ground as used in the remoteness characteristic. This creates the base operational map.

The resulting operational recreation setting map may be similar to the physical recreation setting map when using the same class distance criteria for both maps. The contrast between the physical and operational maps emerges when the type of routes on the ground are different than the type of public access permitted to use those routes. For example, motorized two-track routes may physically exist on the ground because of administrative access provided to a right-of-way holder, but that same route is only operationally open to public foot travel.

b. **Visitor Services and Management Controls Characteristics.** Visitor service characteristics and management control characteristics can be utilized to refine operational class boundaries. Use the class descriptions in the RSC matrix (see Appendix 3).

K. Evaluating Potential Recreation Management Areas.

Consider an area's eligibility and manageability before proposing it for designation. This process considers specific factors.

- 1. **Step 1 Consider Eligibility Factors.** The first step assesses to what extent the RMA eligibility factors are met in a geographically defined area. If the RMA eligibility factors are not met, the area is not eligible to be designated as an RMA and further assessment is not required. The following eligibility factors should be considered:
 - a. Demand for recreation opportunities.
 - b. Existing recreation use.
 - c. Demand for new recreation opportunities.

- d. Supply of RSCs.
- e. The unique value, importance, and/or distinctiveness of RSCs, especially compared to other areas used for recreation.
- f. Current or needed R&VS program investments and infrastructure.
- 2. **Step 2 Manageability Considerations.** If RMA eligibility factors are met, the area is next assessed to determine its manageability as an RMA. Address manageability considerations when formulating proposed RMA alternatives through the planning process. Not all manageability considerations must be met since each RMA proposal is unique. The following manageability considerations should be assessed:
 - a. Capability to manage recreation resources and uses.
 - b. The amount of certainty that proposed or competing land uses or other resource values do not preclude providing the desired recreation opportunities or protecting the RSCs.
 - c. Ability to establish interdisciplinary management actions and allowable uses to support desired recreation opportunities.
 - d. Necessary recreation management actions and allowable uses that will be needed to:
 - (1) Support and facilitate targeted recreation activities.
 - (2) Maintain or enhance RSCs.
 - (3) Mitigate recreation impacts to cultural and natural resources.
 - (4) Address use and user conflicts.
 - (5) Gain public support for managing specific recreation opportunities.
 - (6) Gain existing and/or potential partners/volunteers that demonstrate a commitment and capacity to help the BLM manage specific recreation opportunities and setting characteristics on a sustained long-term basis.
- 3. **Step 3 Determine the Recreation Management Area Type.** The differences between SRMAs and ERMAs must be considered when developing alternatives in a LUP. See Illustration 3 to compare and contrast the differences between SRMAs, ERMAs, and undesignated lands.
 - a. SRMAs are managed:
 - (1) For their unique value, importance, and/or distinctiveness, especially as compared

to other areas used for recreation.

- (2) To protect and enhance a targeted set of activities, experiences, benefits, and desired RSCs.
- (3) As the predominant LUP focus.
- (4) To protect specific recreation opportunities and RSCs on a long-term basis.
- b. ERMAs are managed:
 - (1) To address recreation use, demand, or existing R&VS program investments.
 - (2) To support and sustain the principal recreation activities and the associated qualities and conditions.
 - (3) Commensurate with the management of other resources and resource uses.
- 4. Identifying Recreation Management Zones within SRMAs/ERMAs. A SRMA may be subdivided into RMZs to further delineate specific recreation opportunities. These zones provide an optional management tool to manage recreation resources. Field offices can manage for a range of recreation opportunities within a SRMA, but in complex situations where many recreation opportunities are provided, the SRMA can be divided into RMZs. When this division is made, each RMZ has a discrete objective and provides for specific recreation opportunities. Where RMZs are established, identify the necessary management action and allowable use decisions needed to achieve the RMZ objectives. Establishing RMZs and associated objectives are LUP decisions. While generally unnecessary, ERMAs may be subdivided into RMZs to ensure R&VS are managed commensurate with the management of other resources and resource uses.

An example of a SRMA subdivided into RMZs may be an area that offers two different types of recreation opportunities, such as land based and water based. The Chena Lake SRMA is popular for both hiking and fishing, yet both activities share the same parking/trailhead. Therefore, the Chena Lake hiking RMZ objective would address the hiking opportunities within the area, and the Chena Lake fishing RMZ objective would address the fishing opportunities associated with the lake.

5. Overlapping Land Use Plan Designations. The rationale for recreation designations (and lands not designated for recreation) must be based in planning guidance and the need to achieve R&VS LUP decisions. Overlapping designations can be problematic because objectives for other special designations (i.e., wilderness areas, wilderness study areas, areas of critical environmental concern, wild and scenic rivers, etc.) may be inconsistent with RMA designations. Therefore, LUPs should not universally overlap special designations with RMA designations.

H-8320-1 – RECREATION AND VISITOR SERVICES PLANNING DRAFT – FOR REVIEW PURPOSES ONLY

37

Overlapping RMA designation with other designations may be appropriate if determined necessary to facilitate the visitor's ability to participate in outdoor recreation activities and protect the associated qualities and conditions of the area. For example, if a popular river corridor flows through a wilderness area and has management considerations (e.g., recreation facilities upstream and downstream in the wilderness area, hiking trails along the river corridor) it may be appropriate to designate the river corridor as an RMA but not necessarily the entire wilderness area. RMA designations should be applied rationally, thoughtfully, and predictably within the interdisciplinary basis of which the BLM plans and manages.

CHAPTER II – RECREATION AND VISITOR SERVICES PLANNING DECISIONS

A. Goals and Objectives.

1. Land Use Plan Goals. Goals are broad qualitative statements of desired outcomes for the planning area. Goals are developed during the land use planning process and not during implementation planning. Sources may include departmental recreation goals, strategic plans, LUP planning themes, and LUP alternative themes. Depending on the structure of the LUP or amendment, goals may be interdisciplinary (e.g., maintain ecosystem health and productivity, promote community stability, ensure sustainable development) or recreation specific.

The terms goal and objective are often used interchangeably. However, a goal ideally is made up of many shorter-term objectives. Goals are broad statements of desired outcomes, and objectives describe specific desired outcomes for resources. See Figure 14 for the differences of goals and objectives. By understanding the differences between goals and objectives, the R&VS program can achieve better results.

Figure 14 - Comparison between Goals and Objectives*

	GOAL	OBJECTIVE
Meaning:	Broad statements of desired outcomes	Specific description of desired outcomes
	intended to be attained.	to be achieved for resources/resource
		uses.
Principle:	Broad-based, general, and qualitative.	Focused, precise, specific, and
		quantitative.
Measure:	May not be measurable.	Must have measurable results.
Time frame:	Generally longer term, not always with	Short to long term, with established
	established timeframes.	timeframes.

^{*} This figure is based on BLM Handbook H-1601-1, "Land Use Planning."

- a. Writing Land Use Plan-Level Goals for Recreation and Visitor Services. Link recreation goals to the BLM's mission statement and strategic program goals. Avoid focusing on the desired management activities of the recreation program and staff. To keep the process simple, write a goal to answer the following question: Over the life of the LUP, what will be the general results or accomplishments of the recreation program? An example of an answer to this question might be: The recreation program will produce a diversity of quality recreational opportunities that add to the recreation participant's quality of life while contributing to local economies.
- 2. Land Use Plan Objectives. Objectives are quantifiable statements that are developed during the LUP process. They establish management direction for the RMA. Objectives play a critical role in identifying LUP management actions and allowable uses and set the stage for subsequent implementation planning. They should be practical and geared toward achieving a benefit for the visitor or the resource. All objectives must use SMART

objective principles: specific, measurable, achievable, results oriented, and time bound.

- a. Writing SRMA Objectives. Outcome-focused recreation objectives for a SRMA and for RMZs within a SRMA identify the specific outcomes (experiences and benefits) to be produced or realized and recreation activities to be emphasized. Objectives portray the link between activities, experiences, and benefits. Determine the targeted activities, experiences, and benefits by using recreation data collected earlier in the planning process (see Chapter 1H) or by involving stakeholder groups. See Figure 15 for an example of a SRMA objective. When developing SRMA objectives, use the Special Recreation Management Area Template (see Appendix 4).
 - (1) Activities. When determining activities, consider:
 - Their compatibility and sustainability over the life of the plan, while recognizing resource, social, and political constraints.
 - Their compatibility with other activities. Activities that are not compatible with the targeted activities may need to be constrained or eliminated.
 - (2) **Experiences.** Once the activities are determined, the land use planning process focuses on identifying and retaining the links between activities, experiences, and benefits. Participation in targeted activities leads to multiple experiences. When identifying the experiences:
 - Target the most important experiences.
 - Use the Experience and Benefit Checklist (Appendix 2) as a guide to consistently describe comparable experiences.
 - Use language that denotes the desirability or satisfying nature of the experience (e.g., enjoying, learning).
 - (3) **Benefits.** Experiences lead to multiple personal, social, environmental, and economic benefits. When identifying the benefits:
 - Ensure the targeted experiences can produce the targeted benefits.
 - Distinguish between onsite and offsite benefits.
 - Use active verbs (e.g., reduce, improve, restore) to describe the beneficial condition to be maintained or improved.

Figure 15 – Example of a SRMA Objective

Within the Black Mountain SRMA, by the year 2015 and thereafter, participants in recreation assessments will report an average 4.0 realization of the targeted experiences and benefits (4.0 on a probability scale, where 1.0 equals not realized and 5 equals totally realized).

probability s	scale, where 1.0 equals not realize	d and 5 equals totally realized).
Activities	Experiences	Benefits
		Personal:
 Mountain 	 Releasing or reducing mental 	 Improved physical fitness/better health
Biking	tension	maintenance
 Camping 	 Enjoying frequent access to 	 Restored mind from stress/tension/anxiety
	outdoor physical activity	 Improved outdoor recreation skills
	 Developing skills and abilities 	Living a more outdoor-oriented lifestyle
	 For the challenge or sport 	 Improved balance of work and play
		Community/Social:
		Lifestyle improvement or maintenance
		Environmental:
		 Preserve the special landscape character of this
		place
		Economic:
		 Greater value-added local services
		 Increased desirability as a place to live or retire

(4) After writing the objective, put yourself in the position of the participant and ask whether or not you could personally receive the determined benefits from recreating in the area. Well-written objectives require an affirmative answer to this question. If uncertain, verify the links between the identified activities, experiences, and benefits with individual users and stakeholders.

One benefit of writing objectives in this format is that the activities, experiences, and benefits are used to monitor the realization of the outcomes and achievement of the SRMA objective. The monitoring process is described in detail in Chapter 4 of this handbook.

b. Writing ERMA Objectives. Objectives for an ERMA and for RMZs within an ERMA define the recreation activities and associated qualities and conditions that will become the management focus for R&VS. ERMA objectives portray the link between the principal recreation activities and particular RSCs. Use recreation data collected earlier in the planning process (see Chapter 1H) to assist in the determination of desired recreation activities and the particular RSCs that are important to maintain. Because R&VS are managed commensurate with other resources and resource uses, managers must recognize the constraints imposed by other management priorities. See Figure 16 for examples of ERMA objectives. When developing ERMA objectives, use the Extensive Recreation Management Area Template in Appendix 5.

Figure 16 – Examples of ERMA Objectives

Example 1. Through the life of the land use plan, the Swampy Lake ERMA offers visitors the opportunity to participate in primitive and unconfined recreation activities where the existing natural and physical character of the landscape is modified only by primitive trail developments.

Example 2. The Cedar Mountain ERMA offers mountain bikers the opportunity to participate in challenging, close-to-home, single-track trail riding in a partially modified physical recreation setting with predominantly nonmotorized public use.

c. Writing Objectives for Undesignated Lands. Recreation is not emphasized outside RMAs. However, recreation activities occurring outside designated RMAs may require management direction to address basic R&VS and resource stewardship needs. In these situations, R&VS objectives are focused on resource protection, human health and safety, and use/user conflicts. These types of objectives can also be applied to all BLM lands within the planning area. See Figure 17 for examples of objectives outside RMAs.

Figure 17 – Examples of Objectives for Resource Protection, Visitor Health and Safety, and Use/User Conflict for Areas Outside a Recreation Management Area

Resource Protection Objective: Increase awareness, understanding, and a sense of stewardship in recreation participants so their conduct safeguards cultural and natural resources as defined by Standards for Public Land Health in Colorado or area-specific (e.g., areas of critical environmental concern, wild and scenic rivers, etc.) objectives.

Visitor Health and Safety Objective: Ensure that visitors are not exposed to unhealthy or unsafe human-created conditions (defined by a repeat incident in the same year, of the same type, in the same location, due to the same cause).

Use/User Conflict Objective: Manage the recreation and visitor services program to achieve a minimum level of conflict to: 1) allow other resources/programs to achieve their resource management plan objectives, 2) curb illegal trespass and property damage, and 3) maintain a diversity of recreation activity participation.

B. Identifying the Desired Recreation Setting Characteristics.

After creating an RMA objective, identify and describe the desired RSCs, which are the desired conditions of the recreation settings that are expected to result if objectives are achieved and LUP and implementation decisions are executed. Desired RSCs are used to help determine the

H-8320-1 – RECREATION AND VISITOR SERVICES PLANNING DRAFT – FOR REVIEW PURPOSES ONLY

42

LUP-level management actions and allowable use decisions necessary to support the recreation objective.

Determine the RSCs that portray the conditions necessary to achieve the RMA objective. The relationship between objectives and RSCs may be simple and direct or complex and indirect. Use the existing RSC inventory (see Figure 9) to determine what setting changes need to be made to achieve the RMA objective. The RSCs must be logically related (e.g., cause and effect) to attain the targeted recreation opportunities. Determining the logical connections between RSCs and activities and outcomes requires understanding visitor preferences for the RMA as previously discussed in Chapter 1H.

Some activities and outcomes depend on the physical, social, and operational RSCs in different ways. Therefore, it is important to consider the physical, social, and operational components and their characteristics individually because the existing RSCs may be different than the desired RSCs. Some activities and outcomes depend on the maintenance of physical RSCs, such as the remoteness of the area, the naturalness of the area, or the type/amount of recreation facilities. Other activities and outcomes depend more on the social RSCs, such as the amount of encounters with others, the group size, or the evidence of other users. Still other activities and outcomes are dependent on the operational characteristics, including the presence or absence of access (types of travel allowed), the level of visitor and information services, or management controls.

1. **Describing Desired Recreation Setting Characteristics in a Narrative.** At a minimum, the LUP must describe the desired physical, social, and operational RSCs for RMAs in a narrative format (see Figure 18 for an example). The desired conditions must be realistic, achievable, sustainable, and, at a minimum, qualitatively measureable.

H-8320-1 – RECREATION AND VISITOR SERVICES PLANNING DRAFT – FOR REVIEW PURPOSES ONLY

Figure 18 -Narrative Format Example Describing Desired RSCs for a SRMA

Desired Physical RSCs for Pine Ridge SRMA

Remoteness: Retain current remoteness along main motorized travel corridors, but create areas specifically for mountain biking use only on the east and west sides of the SRMA.

Naturalness: The existing natural landscape is mostly retained. New, nonrecreational modifications (e.g., rights-of-way, fences, ponds) are consistent with the landscape character in the particular portion of the SRMA.

Visitor Facilities: Simple/basic recreation developments (e.g., parking lot, kiosk, and restroom) are at access points along County Road 836. Well-maintained and marked trails are within the SRMA.

Desired Social RSCs for Pine Ridge SRMA

Contacts (avg.): Participants encounter a seasonal average of up to 15 encounters per day along mountain bike trails and encounter higher levels of visitor contact in motorized travel areas and along County Road 836 on the south side of the SRMA.

Group Size (avg.): Participants encounter a seasonal average of up to 12 people per group in foot/horse areas.

Evidence of Use: Sounds of other people are occasionally heard outside the trailhead area. A few small localized areas of vegetation alteration and compacted/bare soils are acceptable near the trailhead and at campsites. Impacts from inappropriate recreation use are rehabilitated.

Desired Operational RSCs for Pine Ridge SRMA

Access: Motorized public recreational access is reduced, creating areas specifically for mountain bike use. However, administrative use is permitted throughout the SRMA on designated routes.

Visitor Services/Information: Area brochures/maps assist visitors. Directional signs are installed on routes. Staff are present on weekends to offer onsite visitor assistance mainly at trailheads.

Management Controls: Rules, regulations, and ethics are clearly posted at trailheads. A moderate degree of visitor and land use controls are exercised.

2. **Illustrating Desired Recreation Setting Characteristics in a Matrix.** The existing and desired RSCs can be illustrated within documents using an RSC matrix, which is useful in public and staff discussions. The RSC matrix complements the RSC narrative for each RMA. The matrix format is useful since some RSCs are difficult to map (e.g., group size, evidence of use, visitor services, and management controls) and since it portrays relationships between existing and desired RSCs. See Figure 19 for an example of a matrix format showing existing and desired RSCs.

H-8320-1 – RECREATION AND VISITOR SERVICES PLANNING DRAFT - FOR REVIEW PURPOSES ONLY

Figure 19 – Matrix Format Example Depicting Existing and Desired RSCs for a SRMA

PINE RIDGE SRMA EXISTING AND DESIRED RECREATION SETTING CHARACTERISTICS MAT			MATRIX	EXIST	ING RSCs DESIR	ED RSCs
PHYSICAL (OMPONENT - Qualitic	es of the Landscape				
	Primitive	Back Country	Middle Country	Front Country	Rural	Urban
Remoteness (approx. distan from routes)	More than ½ mile from either mechanized or motorized brails/routes.	Within 14 mile of mechanized bails/routes.	Within It mile of four-wheel drive vehicle, ATV, and motorcycle route (BLM-identified "Primitive Roads" and "Motorized Trails").	 passenger vehicle routes (DL) 	M- wed Within 16 mile of paved/prin	within ½ mile of streets and roads within municipalities and along highways.
Naturalness (landscape textu form, line, colo	Undisturbed natural landscape.	Natural landscape with modifications in harmony with surroundings and not visually obvious (e.g., stock ponds, habitat treatments, historic structures).	Character of the natural landscap retained. A few modifications contrast with character of the landscape (e.g., fences, ditches).	Character of the natural landso partially modified but none overpower natural landscape (o structures, utilities).	considerably modified (e.	 Urbanized development
Visitor Faciliti	No structures. Foothorse and water trails only.	Developed trails made mostly of native materials such as log bridges. Structures are rare and isolated.	Maintained and marked trails, simp trailhead developments, and basi toilets.		ites, Modern facilities such as campgrounds, group shelters launches, and occasional ext	boat facilities such as laundry,
SOCIAL CO	OMPONENT - Qualit	ies Associated with Use				
	Primitive Classification	Back Country Classification	Middle Country Classification	Front Country Classification	Rural Classification	Urban Classification
Contacts (avg. # of other groups)	Fewer than 3 encountersiday of campsites and fewer than 6 encountersiday on travel route	routes (e.g., campsites) and 7-15	7-14 encountersiday off travel routes (e.g., staging areas) and 15-29 encountersiday on travel routes.	15-29 encountersiday off travel routes (e.g., campgrounds) and 30 or more encountersiday on travel routes.	People seem to be generally everywhere.	Busy place with other people constantly in view.
Group Size (average)	Fewer than or equal to 3 peop per group.	le 4-6 people per group.	7-12 people per group.	13-25 people per group.	26-50 people per group.	Greater than 50 people per group.
Evidence of Use	No alteration of the natural term Footprints only observed. Soun of people rare.		Small areas of alteration. Surface vegetation showing wear with some bare soils. Sounds of people occasionally heard.	Small areas of attention prevalent. Surface vegetation gone with compacted soils observed. Sounds of people regularly heard.	A few large areas of alteration. Surface vegetation absent with hardened soils. Sounds of people frequently heard.	Large areas of alteration prevalent. Some erosion. Constantly hear people.
OPERATIONAL COMPONENT - Conditions Created by Management and Controls over Recreation Use						
	Primitive Classification		Middle Country Classification	Front Country Classification	Rural Classification	Urban Classification
Public Access (types of public travel allowed)	Foot, horse, and nonmotorize float boat travel.	Mountain bikes and perhaps other mechanized use, but all is nonmotorized.	Four-wheel drive vehicles, ATVs, did bikes, or snowmobiles, in addition to nonmotorized, mechanized use.	Two-wheel drive vehicles predominant, but also four-wheel drives and nonmotorized, mechanized use.	Ordinary highway auto and truck traffic is characteristic.	Wide variety of street vehicles and highway traffic is ever present.
Visitor Services (and	No maps or brochures availat onsite. Staff rarely present to provide onsite assistance.		Area brochures and maps, staff occasionally (e.g., most weekends) present to provide	Information materials describe recreation areas and activities, staff periodically present (e.g.,	Information materials, plus experience and benefit descriptions. Staff regularly	Information materials, plus regularly scheduled onsite outdoor demonstrations and clinics.

onsite assistance.

Some regulatory and ethics

signing. Moderate use restrictions

(e.g., camping, human waste).

Basic user regulations at key

access points. Minimum use

visitor regulations, interpretive

mation, or ethics. Few use

weekdays and weekends).

Rules, regulations, and ethics

clearly posted. Use restrictions,

limitations, and/or closures.

present (e.g., almost daily

Regulations strict and ethics

prominent. Use may be limited by

permit, reservation, etc.

reduce conflicts, hazards, and

3. **Illustrating Desired Recreation Setting Characteristics on Maps.** Maps can portray both the desired and existing RSCs, and they can graphically support both the narrative and matrix format along with supporting quantitative analysis. Maps for documents can also illustrate where changes from the existing RSCs to the desired RSCs will occur based on proposed and/or final management actions and allowable use decisions. See Figure 20 for an example of a map displaying desired RSCs.

Pine Ridge SRMA
Desired Social Recreation Setting Characteristics

Legend
Front Country
Middle Country changing to Back Country

Middle Country changing to Back Country

GR 836

Figure 20 – Map Format Example Displaying Desired Social RSCs

4. **Monitoring Desired Recreation Setting Characteristics.** Subsequently, the individual RSCs can be used as recreation setting monitoring indicators. The desired classifications become the recreation setting monitoring standards that describe the acceptable or appropriate qualities and/or conditions within the RMA. Recreation setting indicators and standards are not objectives but are desired qualities or conditions of the RMA used to guide LUP-level decisions and implementation-level actions. See Figure 21, which

H-8320-1 – RECREATION AND VISITOR SERVICES PLANNING DRAFT – FOR REVIEW PURPOSES ONLY

highlights indicators (headings) and standards (descriptions). Also, see Chapter 4F, Monitoring.

Figure 21 – Recreation Setting Monitoring Indicators and Standards

Remoteness: Within ½ mile of four-wheel drive vehicle, all-terrain vehicle, and motorcycle routes (middle country classification).

Group Size (avg.): Year round average of 7-12 people per group (middle country classification).

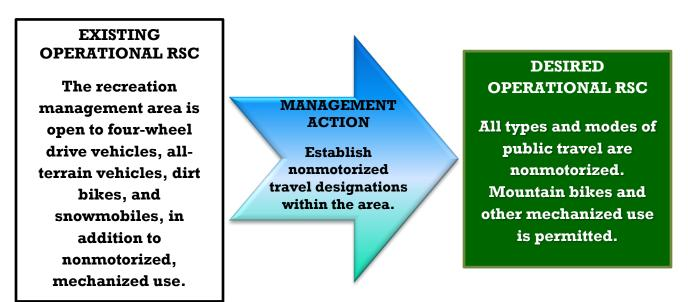
Access: Mountain bikes and perhaps other mechanized use, but all use is nonmotorized (back country classification).

C. Interdisciplinary Land Use Plan-Level Management Actions and Allowable Use Decisions.

After establishing objectives and identifying desired RSCs, identify management actions and allowable uses for each alternative needed to achieve recreation goals and objectives. Management actions and allowable use decisions are generally described as LUP-level decisions needed to achieve program objectives or constrain noncompatible activities. Within the R&VS program and other programs, supporting management actions and allowable uses are selected in terms of their ability to help achieve the recreation objectives, maintain or enhance the recreation settings, or guide recreation implementation.

For example, it may be necessary to limit access by uses (types and modes of travel) that have the potential to impact the targeted recreation opportunity. Therefore, if the targeted activity is mountain biking and the desired recreation setting is nonmotorized, then the travel designations need to be revised accordingly to create the desired recreation setting. See Figure 22 for a more detailed example.

Figure 22 – Example of a Management Action Prescribed to Achieve the Desired Operational Setting



- 1. Land Use Plan-Level Management Actions and Allowable Use Decisions for SRMAs. Within SRMAs, R&VS management is recognized as the predominant LUP focus, where specific recreation opportunities and RSCs are managed and protected on a long-term basis. Therefore, it is necessary to establish a framework of management actions and allowable use decisions to:
 - a. Facilitate the targeted recreation opportunities.
 - b. Maintain or enhance the desired physical, social, and operational RSCs.
 - c. Address visitor health and safety, resource protection, and use and user conflicts.
 - d. Address the type(s), activities, and locations where SRPs will or will not be issued.
 - e. Limit noncompatible recreation activities that are detrimental to meeting recreation or other critical resource objectives.
 - f. Identify the terms, conditions, or special considerations for other resource programs necessary to achieve SRMA objective(s).
- 2. Land Use Plan-Level Management Actions and Allowable Use Decisions for ERMAs. ERMAs are managed to support and sustain the principal recreation activities and the associated qualities and conditions. Since management of ERMAs is commensurate with the management of other resources and resource uses, all R&VS decisions must be compatible with other resource objectives. Therefore, it is necessary to establish a framework of management actions and allowable use decisions to:

- a. Facilitate visitor participation in the principal outdoor recreation activities.
- b. Maintain particular RSCs.
- c. Address visitor health and safety, resource protection, and use and user conflicts.
- d. Address the type(s), activities, and locations where SRPs will or will not be issued.
- e. Identify the terms, conditions, or special considerations for other resource programs necessary to achieve ERMA objective(s).
- 3. List of Management Action Decisions, Allowable Use Decisions, and Best Management Practices to Maintain or Enhance RSCs. Illustration 4 lists possible LUP-level management action decisions, LUP-level allowable use decisions, and best management practices that can be proposed and implemented to help achieve recreation objectives through maintaining or enhancing the desired physical, social, and operational RSCs of the RMA.

D. Making Land Use Plan and Implementation Decisions in the Same Planning Effort.

- 1. The focal point of the land use planning process is making interdisciplinary LUP-level decisions. However, it may also be advantageous to resolve implementation-level R&VS issues through the land use planning process. Including implementation decisions in the LUP may be an efficient approach for LUPs covering relatively small geographic areas or where a number of activity-level (implementation) projects are being addressed simultaneously.
 - a. **Level of Analysis.** When a single NEPA process is being used to make both LUP and implementation decisions, implementation decisions must have site-specific NEPA analysis that is more detailed than the NEPA analysis used for LUP-level decisions. This is because the LUP represents the BLM's final approval and decision to proceed with the implementation action. Any changes to the decision would require subsequent NEPA analysis.
 - b. **Administrative Remedies.** Making implementation decisions part of the land use planning process and analyzing them concurrently with LUP decisions does not change their administrative remedies or the timing of those remedies. Implementation decisions that are part of the land use planning process should be clearly distinguished as implementation decisions that are not protestable but subject to the appeals process (i.e., appealable to the Interior Board of Land Appeals under 43 CFR 4.410) or other administrative review as prescribed by the specific resource program regulations.
- 2. Best Management Practices. Best management practices, such as visitor services actions,

can also be presented in the LUP. Best management practices are a suite of techniques that guide, or may be applied to, management actions to aid in achieving desired outcomes. Best management practices are often developed in conjunction with LUPs, but they are not considered a LUP decision unless the LUP specifies that they are mandatory. They may be updated or modified without a plan amendment if they are not mandatory.

- 3. **Addressing Recreation-Related Issues.** LUP-level decisions and implementation-level decisions can result in direct or indirect actions.
 - a. **Indirect Actions.** These actions are more lighthanded and subtle, designed to influence or modify visitor behavior and land uses, and retain the visitor's freedom to choose. These actions have a smaller degree of control of recreation use and other programs. Most, but not all, indirect actions are considered implementation actions or best management practices.
 - (1) Examples of indirect actions within the R&VS program include:
 - Promote Leave-No-Trace camping ethics.
 - Recommend group sizes.
 - Provide self-registration stations for areas or trails.
 - Promote safe-shooting ethics.
 - Advertise specific attributes of an area or underused areas.
 - (2) Examples of indirect actions within other programs include:
 - Voluntary seasonal trail closures/restrictions.
 - Post travel management guidelines regarding user conflicts.
 - Develop livestock waters and salt away from high-use recreation areas.
 - Develop best management practices for surface-disturbing activities.
 - Develop conditions of approval to protect recreation values under mineral material regulations.
 - Identify right-of-way avoidance areas with special terms or conditions.
 - b. **Direct Actions.** These actions are more heavyhanded and overt, designed to control visitor behavior and land uses, and restrict the choices of visitors. These actions have a larger degree of control of recreation use and other programs. Most, but not all, direct actions are considered LUP management actions or allowable use decisions.
 - (1) Examples of direct actions within the R&VS program include:
 - Require recreation use permits.
 - Require reservations.
 - Zone incompatible uses spatially.
 - Limit use to access points only.

- Limit size of groups, number of horses, vehicles, etc.
- Limit camping to designated sites.
- Limit length of stay.
- Restrict recreation activities such as target shooting, hunting, or fishing.
- (2) Examples of direct actions within other programs include:
- Close an area or trail to motorized use.
- Date specific trail/area closures.
- Close the area to livestock grazing.
- Apply a no surface occupancy stipulation for surface-disturbing activities.
- Close areas to mineral material sale (disposal).
- Identify right-of-way exclusion areas.
- c. Typically, LUPs contain a complementary mix of direct and indirect actions. Evaluate the application of indirect versus direct recreation actions because the operational RSCs created by each approach affect the visitor's experience. Consider the following when evaluating the type of action(s) to propose:
 - (1) The amount of change or control that is needed to manage recreation use.
 - (2) The effectiveness of helping to achieve the recreation objective and RSCs.
 - (3) Staffing and management costs.
 - (4) Public support of recreation decisions.
- d. **Application to Adaptive Management.** The LUP should establish criteria that will guide subsequent site-specific use decisions (see BLM Handbook H-1601-1, "Land Use Planning," Chapter 2, Section B2) by establishing monitoring standards and indicators for adaptive recreation management strategies. For example, an adaptive recreation management strategy could apply indirect types of actions with the understanding that if RMA standards and indicators are not being achieved, more direct types of decisions/actions would then be implemented.

CHAPTER III – LAND USE PLANNING PROCESS

A. Public Laws and Presidential Proclamations.

The LUP must conform to applicable laws and other legislative or proclamation requirements. For example, a national monument is established under a Public Law or Presidential proclamation. The LUP covering this area must conform to requirements set forth in the law or proclamation and any additional legislative requirements provided in the committee reports. Review the applicable legislation and associated reports of an area to ensure that the LUP decisions comply with all legislative requirements.

B. Creating a Range of Alternatives.

The phrase "range of alternatives" refers to different management scenarios analyzed through the NEPA process. Planning regulations (43 CFR Part 1610.4-5) require developing a "range of reasonable resource management alternatives," which must include a no action alternative (i.e., the continuation of current management). A range of alternatives offers different responses to both the major issues identified in scoping and the management opportunities addressed in the analysis of the management situation. Developing alternatives may involve the collaboration of cooperating agencies and resource advisory councils.

- The No Action Alternative. The no action alternative proposes the continuation of
 current management. The no action alternative is usually a viable alternative. However, it
 may not respond to the purpose and need of the planning process (e.g., new legislation).
 Regardless, it provides a useful baseline to compare the effects of implementing the action
 alternatives. For externally generated proposals, the no action alternative means to reject
 the proposal. For internally generated implementation actions, the no action alternative
 means not to take the action.
- 2. **Descriptions of Alternatives (or Alternative Themes).** When R&VS are determined to be a key issue, recreation program staff should provide input in the general narrative description for each alternative. While preparing a narrative description, it may be beneficial to diagram a range or variation of possible alternatives (see Figure 23). For the no action alternative narrative, describe the existing R&VS direction, which may be taken from the analysis of the management situation. For "action" alternatives, describe the proposed R&VS program emphasis.

Figure 23 – Diagram Showing a Range of Alternatives for Recreation and Visitor Services

	Recreation and	Visitor Services	
How will recreati	on be managed and wha	t recreation opportunitie	es will be offered?
No Action Alternative	Action Alternative	Action Alternative	Action Alternative
No Change	Conservation	Mixed Emphasis	Resource Use and
from Existing Plans	Emphasis		Development
			Emphasis
Recreation management	Recreation	Strategically emphasize	Emphasize managing
and administration will	opportunities will be	a variety of recreation	BLM lands for a variety
be directed by decisions	emphasized that are in	opportunities along with	of structured and
in the existing LUP, LUP	concert with sustaining	the protection of	dispersed recreational
amendments, and	the biological integrity	natural and cultural	opportunities in a
RAMPs. Recreation	of habitats for plant,	resources. R&VS	manner favorable to
management will	wildlife, and fish	management will be	accommodate the
generally emphasize the	species. In ecologically	recognized as the	maximum amount of
continued availability of	sensitive areas,	predominant land use	recreation use in
dispersed and	recreation use will be	focus where the existing	combination with other
unstructured outdoor	limited. R&VS	or proposed recreation	BLM land uses in order
recreation	management will be	opportunities and RSCs	to produce social and
opportunities,	recognized as the	are recognized for their	economic benefits.
interpretation, and	predominant land use	unique value and	R&VS management will
visitor health and safety.	focus in few areas.	distinctiveness or where	be recognized as the
		R&VS require specific	predominant land use
		management	focus in many areas.
		consideration in order	
		to address recreation	
		use/investments.	

C. Alternative Development.

Each alternative includes a different suite of potential planning decisions (e.g., desired outcomes, management actions, allowable uses). However, individual R&VS decisions may be common to multiple or even all alternatives. All proposed LUP decisions within each alternative must be compatible, but may vary across alternatives. See BLM Handbook H-1601-1, "Land Use Planning," and BLM Handbook H-1790-1, "National Environmental Policy Act," for more information on alternative development.

1. R&VS LUP decisions must:

- a. Designate RMAs and their boundaries.
- b. Establish RMA objectives (e.g., targeted activities, experiences, or benefits).
- c. Identify LUP-level supporting management actions and allowable uses for each RMA.

2. Varying the number, type, size, and management of RMAs has the greatest impact on the range of alternatives. The same area can be proposed as a SRMA in one alternative, an ERMA in another alternative, and an undesignated area in a third alternative. Alternatives may also vary by changing the RMA objective or changing supporting management actions and allowable uses. An example of alternatives in which the number and types of RMAs vary can be found in Figure 24.

Figure 24 – Example of Varying Alternatives by Number and Type of Recreation Management Area

No Action Alternative	Alternative A	Alternative B	Alternative C
Continue to manage the seven existing SRMAs: Black Mtn. (# acres) Calf Gulch (# acres) Shallow Creek (# acres) Granite Hills (# acres) Trout Lake (# acres) Blue Hill (# acres) Whymee River (# acres)	Designate six SRMAs: Black Mtn. (# acres) Trout Lake (# acres) Queen Mtn. (# acres) Blue Hill (# acres) Crow's Nest (# acres) Whymee River (# acres)	Designate two SRMAs: • Blue Hill (# acres) • Whymee River (# acres)	Designate seven SRMAs: • Black Mtn. (# acres) • Fish Creek (# acres) • Whiskey River (# acres) • Blue Hill (# acres) • Crow's Nest (# acres) • Tom's Creek (# acres) • Whymee River (# acres)
BLM lands as part of the Cisco Field Office ERMA. • Hawk River (# acres) • Fish Creek (# acres) • Whiskey River (# acres) • Old Castle (# acres)		Designate nine ERMAs: • Same areas as Alternative A, plus the following: • Trout Lake (# acres) • Queen Mtn. (# acres) • Crow's Nest (# acres)	Designate five ERMAs: • Hawk River (# acres) • Trout Lake (# acres) • Queen Mtn. (# acres) • Old Castle (# acres) • Dirt Mesa (# acres)

3. An example of varying supporting management actions and allowable uses can be found in Figure 25. In this example, the camping closures are common across all four alternatives. Camping limits are common to all action alternatives (Alternatives A, B, and C). Land use stipulations vary across the alternatives from no stipulations on surface use, to controlled surface use, to no surface occupancy.

Figure 25 – Example of Varying Supporting Management Actions and Allowable Uses

No Action	Alternative A	Alternative A Alternative B Alternative C				
	Camping Closures. Close BLM lands within ¼ mile of Dead Fish Creek, Tom's Creek, Hawk River, and Trout Lake to camping and overnight use outside designated campsites and developed campgrounds.					
Camping Limits. None.	Camping Limits. In areas open to camping and overnight use, implement a 14-day camping limit on BLM lands from September 1 to March 31. From April 1 to August 31, implement a 7-day camping limit. Campers must relocate at least a 30-mile radius away and may not return within 30 days to a previous campsite.					
Land Use Stipulation. None.	Land Use Stipulation. Apply a controlled surface use stipulation—moderate constraint—on surface occupancy and surface-disturbing activities in the following recreation management areas: Black Mountain Trout Lake Queen Mountain Blue Hill Crow's Nest Upper Wyoming River Hawk River Dead Fish Creek	Land Use Stipulation. Apply a controlled surface use stipulation—moderate constraint—on surface occupancy and surface-disturbing activities in the following recreation management areas: • Blue Hill • Upper Wyoming River • Hawk River • Dead Fish Creek • Whiskey River • Old Castle • Dirt Mesa	Land Use Stipulation. Apply a no surface occupancy stipulation—major constraint—on surface occupancy and surface-disturbing activities in the following recreation management areas: Black Mountain Dead Fish Creek Whiskey River Blue Hill Crow's Nest Tom's Creek Upper Wyoming River			

D. Alternatives Considered but Eliminated from Detailed Analysis.

As alternatives are considered, some will be developed for detailed analysis, while others will be considered but not analyzed in detail and eliminated from detailed analysis. If an alternative is considered during the environmental impact statement (EIS) process but is not analyzed in detail, briefly explain why it was eliminated from detailed analysis (40 CFR 1502.14). Rationale must be provided for any R&VS alternative or proposal that was considered but eliminated from detailed analysis. Rationale for eliminating alternatives from detailed analysis includes:

- 1. Ineffective response to the purpose and need.
- 2. Not technically or economically feasible (consider whether implementation of the alternative is likely given past and current practice and technology; this does not require cost-benefit analysis or speculation about an applicant's costs and profits).
- 3. Inconsistent with the basic policy objectives for the management of the area, such as not

H-8320-1 – RECREATION AND VISITOR SERVICES PLANNING DRAFT – FOR REVIEW PURPOSES ONLY

in conformance with the LUP.

- 4. Implementation is remote or speculative.
- 5. Substantially similar in design to an alternative that is analyzed.
- 6. Substantially similar effects to an alternative that is analyzed.

E. Affected Environment Description.

Describing the affected environment provides the basis for identifying and interpreting potential impacts. Discuss the existing management, conditions, issues, and trends. Be concise and limit the description to what is needed to understand the issues, environmental consequences, and goals and objectives. Most of this information will come from the analysis of the management situation. Within this section:

- 1. Describe the present condition of the affected resources within the identified geographic scope, and provide a baseline for the cumulative effects analysis.
- 2. Describe applicable supply and demand information (e.g., user preferences; demand for particular recreation activities, recreation settings, experiences or benefits).
- 3. Describe the physical, social, and operational RSC conditions.
- 4. Explain pertinent recreation management, administration, information, and monitoring direction (e.g., type, volume, and location of recreation use; recreation management plans; existing closures and restrictions; existing infrastructure; types and volume of SRPs; fee program; tourism; and partnerships).

F. Effects Analysis.

NOTE: Use the information in this section in conjunction with BLM Handbook H-1790-1, "National Environmental Policy Act," and the "BLM NEPA Web Guide."

The effects analysis predicts the degree to which a resource or resource use will be affected by the proposed actions of each alternative. The analysis is conducted to help decisionmakers and the public understand how a resource will be affected. Once a range of alternatives have been identified, BLM Handbook H-1601-1, "Land Use Planning," requires the analysis of the effects (social, economic, and environmental impacts) of the alternatives. The effects analysis must demonstrate that the BLM took a "hard look" at the impacts of the action and/or alternatives. A "hard look" is defined as a reasoned analysis containing quantitative or detailed qualitative information. The level of detail must be sufficient to support reasoned conclusions by comparing the amount and the degree of change (impact) caused by the proposed action and alternatives. Data and analyses must be commensurate with the importance of the impact; less important material may be summarized, consolidated, or simply referenced.

G. Defining Environmental Effects.

- 1. Describe the Analytical Assumptions and Methodology for the Effects Analysis.
 - a. **Assumptions.** The effects analysis should state the analytical assumptions, including the geographic and temporal scope of the analysis (which may vary by issue), the baseline for analysis, as well as the reasonably foreseeable future actions. When information and/or data critical to the analysis are incomplete or unavailable, it must be explained in this section.

The following paragraph is an example of an analytical assumption:

The Cisco Field Office visitor study and public comments indicated that an important contribution to the realization of desired recreation experiences is retaining the current naturalness of BLM lands, along with maintaining the existing degree of remoteness and access. These RSCs are considered to have a determinative effect on activity participation and the realization of recreation outcomes in all alternatives.

b. **Methodology.** The effects analysis must describe the analytical methodology sufficiently so that the reader can understand how the analysis was conducted and why the particular methodology was used (40 CFR 1502.24). This explanation must include a description of any limitations inherent in the methodology. If there is substantial dispute over models, methodology, or data, recognize the opposing viewpoint(s) and explain the rationale for the chosen method of analysis. Discussions of methodology may be placed in the text or in the appendix of the document. To the extent possible, the analysis of impacts should be quantified.

The following is an example of analytical methodology:

SRMAs were previously identified where BLM lands were experiencing heavy recreation use or where the BLM planned to make large investments in staff, funding, facilities, or time. All remaining BLM lands were identified as part of a large nonspecific ERMA called the Cisco Field Office ERMA and custodially managed. The no action alternative proposes to continue the management direction set forth in existing documents, resulting in the current prevailing RSCs and trends. In contrast to the no action alternative, the designation and management direction for alternatives B, C, and D apply BLM Instruction Memorandum No. 2011-004 and BLM Manual 8320, "Planning for Recreation and Visitor Services," which clarifies and refines land use planning guidance for R&VS. The recreation planning decision guidance establishes three potential classifications for R&VS—SRMAs, ERMAs, and undesignated lands with revised definitions, management focuses, and requirements.

H. Analyzing Environmental Effects.

Effects analysis predicts the degree to which the resource/resource use will be affected. Data incorporated into the affected environment and alternatives provides the basis for identifying and

interpreting potential impacts. Impact analysis should be concise, clear, and to the point so it is easily understood. Descriptions of the affected environment must be no longer than is necessary to understand impacts of the alternatives. The data and analyses statement must be commensurate with the importance of the impact; less important material may be summarized, consolidated, or simply referenced (40 CFR 1502.15). Proposed land use and resource decisions deemed to have no or only negligible impacts to R&VS under any alternative may not require detailed analysis.

The R&VS impact analysis has several dimensions. The analysis must address the direct, indirect, and cumulative effects of the proposed decisions in each alternative. Analysis must include:

- 1. Impacts of other proposed resources/resource uses on existing and proposed recreation opportunities.
- 2. Impacts of the proposed recreation alternatives on the existing recreation opportunities.

I. Direct, Indirect, and Cumulative Effects Analyses.

Environmental assessments and EISs must analyze and describe the direct and indirect effects of the LUP alternatives. The value of analyzing both direct and indirect effects is to make certain that no effects are overlooked. When uncertain which effects are direct and which are indirect, it is helpful to describe the effects together. Both direct and indirect effects are weighted the same; do not consider an indirect effect less important than a direct effect in the analysis. The analysis should: (1) provide a comparative summary of the direct and indirect effects to R&VS associated with each alternative, (2) explain the effects that are not known but are "reasonably foreseeable," and (3) provide a sufficient analysis to support all conclusions.

1. Direct and Indirect Impacts.

- a. **Direct Impacts.** Direct impacts are impacts caused directly by the proposed action and are the easiest and most certain to predict because they occur at the same time and place as the proposed action. Address impacts in terms of context, intensity, duration, and timing.
 - (1) **Long-Term Direct Impacts.** Long-term direct impacts occur after the proposed action(s) has been completed and/or as the action is in operation. For example:

Issue: Anticipating the demand for transmission corridors, the draft LUP proposes a specific corridor for future transmission lines that will bisect the Blue River Valley SRMA.

Long-Term Direct Effects Analysis: The transmission line will substantially and permanently change the desired physical qualities of the landscape, which contributes to the quality of the recreation opportunities and the attainment of the recreation objectives. Currently, that portion of the SRMA is a naturally

appearing landscape with a few land use modifications that are in harmony with the surroundings and not visually obvious (e.g., stock ponds, trails). Authorizing the transmission line will impact the physical RSCs of remoteness and naturalness through road construction, placement of power poles, and stringing of transmission lines. The result will be a physical RSC change of 6,000 acres (one-third of the SRMA) from a back country classification to a front country classification, as opposed to the no action alternative, which will maintain the current physical RSCs of remoteness and naturalness.

(2) **Short-Term Direct Impacts.** Short-term direct impacts are likely impacts that will occur from proposed action(s) but will not be long lasting. Usually, short-term impacts are caused during construction and/or implementation of a selected alternative. For example:

Short-Term Direct Effects Analysis: To protect visitor health and safety and reduce interference with construction activities, recreation activities will be disrupted or excluded from portions of the project area during construction of the transmission line and roads.

b. **Indirect or Secondary Impacts.** Indirect or secondary impacts are reasonably foreseeable effects caused by the proposed action that occur at a different time or place. For example:

Indirect Effects Analysis: Maintaining local tourism revenue for communities in the Blue River Valley was the rationale for designating the Blue River Valley SRMA. The recreation tourism attraction for visitors to the SRMA is the ability to recreate in a scenic, naturally appearing landscape during the day and to enjoy the nearby community amenities afterward. A substantial change in the naturally appearing physical RSCs of the SRMA by a large transmission line and road construction will likely reduce visitation and indirectly impact local recreation-based tourism and revenue that supports community businesses and amenities in the Blue River Valley.

2. **Cumulative Impacts.** Cumulative impacts are the aggregate impacts that result from the incremental impact of the proposed action added to other past, present, and reasonable foreseeable future actions, regardless of what agency or person undertakes such other actions. Cumulative impacts can result from individually minor, but collectively significant, actions occurring over an extended period.

Address the cumulative impact of each alternative, and, if feasible, draw a conclusion about each alternative and compare the conclusions against each other. Do not simply restate the direct and indirect impacts of the alternatives. If the proposed action and alternatives will have no direct or indirect effects on a resource, cumulative effects on that resource do not need to be analyzed.

H-8320-1 – RECREATION AND VISITOR SERVICES PLANNING DRAFT – FOR REVIEW PURPOSES ONLY

The analysis must consider other BLM actions, other federal actions, and nonfederal (including private) actions (40 CFR 1508.7) that are not part of the proposed set of alternatives. Including assumptions about possible future actions may increase the longevity of the document and expand its value for subsequent tiering to implementation-level planning.

It is recommended that you describe the geographic scope and the timeframe for each cumulative effects issue. The geographic scope will often be different for each cumulative effects issue. The geographic scope of cumulative effects will often extend beyond the scope of the direct effects, but not beyond the scope of the direct and indirect effects of the proposed action and alternatives. Timeframes, like geographic scope, can vary by resource. Base these timeframes on the duration of the direct and indirect effects of the proposed action and alternatives, rather than the duration of the action itself.

See the "BLM NEPA Web Guide" for more information on cumulative effects analysis.

J. Qualitative and Quantitative Analysis.

The impact analysis must qualitatively discuss and also, to the degree feasible, quantitatively estimate the consequences of proposed decisions on R&VS. The type and quality of existing data determines if impacts can be analyzed qualitatively and/or quantitatively. Where possible, quantify both beneficial and detrimental impacts of each alternative to support conclusions. In the absence of quantitative data, use professional judgment to qualitatively analyze the impacts of each alternative. Figure 26 provides an indepth example of qualitative and quantitative analysis of a proposed action on a SRMA.

Figure 26 – Example Illustrating the Differences between Qualitative and Quantitative Analysis

	Qualitative Analysis	Quantitative Analysis
Use/Activity	The targeted recreation activities within the Aloha Springs Mountain SRMA are hunting, fishing, camping, and hiking. They will be negatively impacted by Alternative B due to increase in noise and access points, which most likely will displace the targeted users.	Based on 2010 Recreation Management Information System data, the Aloha Springs Mountain SRMA received an estimated 17,500 visitors, and a visitor study conducted by the University of Idaho in 2009 indicated that 64% of visitors participated in hunting, 48% participated in fishing, 37% participated in camping, and 29% participated in hiking activities. Comments received related to Alternative B indicate that approximately 50% of users will choose to not use the area if motorized use is allowed to increase.
RSC	Increased motor vehicle access, as proposed by Alternative B, will cause the physical RSCs of naturalness and remoteness to change over time from the existing back country classification to front country.	Increased motor vehicle access, as proposed by Alternative B, will convert 6,000 acres of back country physical recreation setting classification to front country.
Outcome	Alternative B will negatively impact the Aloha Springs Mountain SRMA by displacing the targeted recreation opportunities that emphasize physical exercise and development of outdoor skills and abilities leading to personal, community, and economic benefits, such as improved physical fitness/ better health maintenance, lifestyle improvement or maintenance, and increased desirability as a place to live or retire.	Participants in visitor assessments in the Aloha Springs Mountain SRMA report an average 4.5 realization of the targeted experiences and a 4.3 realization of the targeted personal, community, and economic benefits (on a probability scale where 1 equals not realized and 5 equals totally realized). Therefore, changing the physical recreating class and displacing users will affect the BLM's ability to meet the Aloha Springs SRMA objective.
SRPs	Commercial special recreation permitees are currently operating for upland hunting. The proposed action of opening the area to motorized vehicles in Alternative B will negatively impact special recreation permitees that offer backcountry hunting opportunities and associated experiences.	In the Aloha Springs Mountain SRMA, the BLM authorizes 8 commercial upland hunting special recreation permitees, averaging 480 visitor use days. This accounts for 15% of the overall visitor use in the SRMA. Comments received from permitees indicate concerns that the proposed action will negatively influence their ability to offer clients a quality backcountry hunting experience.

H-8320-1 – RECREATION AND VISITOR SERVICES PLANNING DRAFT – FOR REVIEW PURPOSES ONLY

- 1. **Sequential Steps to Analyze Impacts.** Use the following sequential steps to analyze and describe the type and nature of the impacts. While this process is somewhat repetitive, this method ensures accuracy, uniformity, and consistency in describing the impacts and their cause(s).
 - a. Summarize the factors/elements that will cause the impact. For example: This will designate 2,500 acres to off-highway vehicle use.
 - b. Describe the impact qualitatively, including appropriate linkages and consequences of the action. For example: Designating off-highway vehicle routes typically improves vegetation condition outside the routes by eliminating vegetation crushing caused by vehicles.
 - c. Quantify the level of impact (severity) using the appropriate indicator. For example: This will protect 1,000 acres of sagebrush steppe and 1,500 acres of salt desert shrub habitat.
 - d. Describe the context of the impact in relation to the existing condition described in the affected environment, using the appropriate indicator. For example: These 2,500 acres represent 30 percent of the available sagebrush steppe and salt desert shrub habitat in the study area.
 - e. Compare impacts in the action alternatives to the impacts in the no action alternative and the other action alternatives. For example: This will protect 500 more acres of sagebrush steppe and 1,000 more acres of salt desert shrub than the no action alternative.
 - f. Incorporate the big picture. In other words, provide the analytical conclusion interpreting the results, especially when you are unable to quantify the data. For example: Therefore, this will maintain the connectivity between seasonal habitats for mule deer.

K. Quantitative Analysis of Recreation Setting Characteristics.

It may be necessary to quantitatively analyze the broad-scale impacts of LUP alternatives on RSCs. Figures 27 and 28 display the impacts of two LUP alternatives on the physical RSC of remoteness across a planning area.

Figure 27 – Example of Maps Displaying the Differences between Alternatives A and B for the RSC of Remoteness in a Planning Area

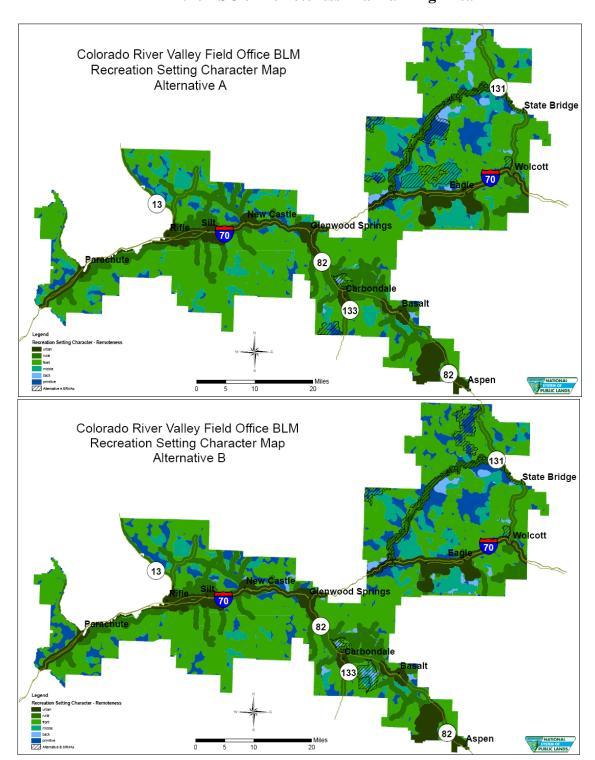


Figure 28 – Example of a Table Displaying the Differences in Acres for the RSC of Remoteness between Alternatives A and B in a Planning Area

	RSC Classification - Remoteness						
	Primitive	Back	Middle	Front	Rural	Urban	
		Country	Country	Country			
Alt A	65,731	15,854	132,808	208,602	53,634	28,885	
Alt B	104,739	15,729	93,926	208,602	53,634	28,885	

L. Specific Effects Analysis Considerations for Recreation and Visitor Services.

For each alternative, analyze the effects (including beneficial effects) of proposed R&VS program decisions and the effects of proposed decisions by other programs on R&VS. Considerations for the R&VS analysis should be built around planning decision guidance found in BLM Handbook H-1601-1, "Land Use Planning," Appendix C, page 15. Considerations and examples of effects analysis for R&VS are provided in Illustration 5.

- 1. **Analyzing the Effects of the No Action Alternative.** Analyzing and quantifying the existing conditions of the affected resources within the identified geographic scope provides a baseline for impacts analysis. For the no action alternative, describe the consequences as if there were no change in existing management (implementation actions, settings, or outcomes). This analysis should identify any actions that, if continued, are not in compliance with existing laws, regulations, and policy. Continuing to manage every BLM acre as either a SRMA or ERMA is no longer required. For an example, see Illustration 5.
- 2. Effects Analysis Considerations for SRMAs. The effects analysis should recognize that SRMAs are designations where the existing or proposed recreation opportunities and RSCs are acknowledged for their unique value, importance, and/or distinctiveness, especially as compared to other areas used for recreation. SRMAs are managed to protect and enhance a targeted set of activities, experiences, benefits, and desired RSCs. Within SRMAs, R&VS management is recognized as the predominant LUP focus, where specific recreation opportunities and RSCs are managed and protected on a long-term basis. For examples of effects analysis considerations regarding SRMAs, see Illustration 5.
- 3. Effects Analysis Considerations for ERMAs. The effects analysis should recognize that ERMAs are administrative units that require specific management consideration in order to address recreation use, demand, or R&VS program investments. ERMAs are managed to support and sustain principal recreation activities and associated qualities and conditions. Management of ERMAs is commensurate with the management of other resources and resource uses. For examples of effects analysis considerations regarding ERMAs, see Illustration 5.

4. Effects Analysis Considerations for Lands Not Designated as a Recreation Management Area. The effects analysis should recognize that public lands not designated as RMAs are managed to meet basic R&VS and resource stewardship needs. Although recreation is not emphasized, recreation activities may occur. Recreation uses that are not in conflict with the primary uses of these lands are allowed. The R&VS program adaptively implements actions as necessary to address basic R&VS and resource stewardship needs. For an example of an effects analysis consideration for land not designated as an RMA, see Illustration 5.

M. Development of the Preferred Alternative.

By evaluating the alternatives in the EIS, the BLM must determine which combination of potential planning decisions contained in the alternatives best meets the multiple-use and sustained yield principles of Section 103(c) of FLPMA (43 U.S.C. 1702(c)). In the judgment of management, the preferred alternative best resolves the planning issues and promotes balanced multiple use.

N. Publish the Draft Resource Management Plan/Environmental Impact Statement, and Provide a Public Comment Period.

The draft resource management plan (RMP)/EIS describes the purpose and need for the LUP, the affected environment, the alternatives for managing public lands within the planning area (including the preferred alternative), the environmental impacts of those alternatives, and the consultation and coordination in which the BLM engaged in developing the plan. The BLM must provide at least 90 days for the public to comment on the draft RMP (amendment) and draft EIS. This public comment period officially starts when the Environmental Protection Agency publishes a notice of availability in the Federal Register (43 CFR 1610.2(e)). The BLM also publishes a notice of availability in the Federal Register to provide information about the project, comment period, contact information, and other supplemental information not contained in the Environmental Protection Agency's notice of availability.

O. Responding to Comments.

The R&VS lead evaluates public comments received on the draft LUP/EIS related to the R&VS program. Public comments may be submitted in a variety of forms, including written, electronic, and oral. The BLM must assess and consider all comments received. However, similar or "like" comments may be grouped for analysis. Although the BLM is not required to write to individual commenters to explain how their comments were addressed, the BLM is required to respond to substantive comments and include the response in the proposed RMP (amendment) and final EIS. The BLM responds to public comments by one of the following ways (40 CFR 1503.4(a)):

- 1. Modifying alternatives, including the proposed action.
- 2. Developing and evaluating alternatives not previously given serious consideration.
- 3. Supplementing, improving, or modifying analysis.
- 4. Making factual corrections.

5. Explaining why comments do not warrant further response, citing the sources, authorities, or reasons that support the agency's position, and, if appropriate, indicating those circumstances that would trigger reappraisal or further response.

P. Prepare and Analyze a Proposed Land Use Plan/Final Environmental Impact Statement.

The proposed RMP/final EIS builds on the draft RMP/draft EIS. The R&VS lead will likely work with cooperating agencies, resource advisory councils, and partners in an interdisciplinary format to arrive at the proposed RMP. The proposed RMP/final EIS should clearly display LUP decisions versus implementation decisions and should clearly distinguish between the two types of decisions. See Chapter 2D for more information regarding making LUP decisions and implementation decisions in the same planning effort.

Q. Publish the Notice of Availability for the Proposed Land Use Plan, Provide a 30-Day Protest Period, and Resolve Protests.

Issuance of the proposed RMP (amendment)/EIS officially occurs when the Environmental Protection Agency publishes a notice of availability in the Federal Register. The BLM publishes a notice of availability as well, which contains information about the project, protest period and filing instructions, contact information, and other supplemental information not contained in the Environmental Protection Agency's notice of availability. A 30-day public protest period is held after the final EIS/proposed RMP is finished to allow for public input before the decisions are finalized in the record of decision. The R&VS lead may have to help resolve protests. Individuals and entities have 30 days from the publication of the Environmental Protection Agency's notice of availability of the document to file a protest with the BLM Director. The protest period cannot be extended. The BLM must resolve any protests on a proposed RMP (amendment)/final EIS before issuing a record of decision, and the R&VS lead may have to help resolve protests. A record of decision may be issued on any portion of the proposed RMP not protested, in coordination with the BLM Washington Office.

- 1. **Governor's Consistency Review.** In addition to a 30-day protest period, the BLM must also provide a 60-day review period to the Governor of the state in which the RMP (amendment) is being proposed to ensure consistency with state and local plans, policies, and programs. The protest period and the Governor's review period usually occur simultaneously in order to save time.
- 2. **Resolve Protests.** The protest letters and comments from the Governor could result in the need to significantly modify the proposed RMP (amendment)/final EIS. If the change is significant, the BLM must announce the intended changes to the public and provide another 30-day comment period. Without this step, the public would not have an opportunity to understand and respond to the potential change (43 CFR 1610.5-1(b) and 40 CFR 1505.2). The BLM must then respond to the comments as described in Chapter 3, Section O.

R. Record of Decision/Approved Land Use Plan.

The record of decision is the final step in the EIS process. The record of decision includes the alternatives analyzed and factors considered in reaching the decisions and the final decision(s). If the LUP (amendment) makes monitoring and evaluation decisions or adopts mitigation measures, they must be included in the record of decision. The R&VS lead may be asked to (1) document rationale for consideration of RMAs or other recreation program decisions and (2) identify LUP versus implementation R&VS decisions. RMA designation rationale may include:

- 1. Meeting recreation demand for recreation opportunities.
- 2. Recognizing unique, important, or distinct recreation values.
- 3. Maintaining existing or enhancing desired RSCs.
- 4. Recognizing R&VS program investments.
- 5. Addressing recreation issues.
- 6. Resolving use and user conflicts.
- 7. Compatibility with other resource uses or resource protection needs.

CHAPTER IV - LAND USE PLAN IMPLEMENTATION

A. Land Use Plan Implementation.

Once the LUP has been approved, the BLM initiates implementation of LUP decisions. Implementation is the foundation of outcomes-focused management because implementation actions (management, administration, information and education, and monitoring) interact with recreation settings to produce recreation opportunities and facilitate outcomes (see Figure 29).

Figure 29 – The Production of Recreation Opportunities and Outcomes



- 1. Implementation by Design, Not Default. Indicators that will be used to define a quality recreation visit for a RMA or RMZ are based on the recreation activities and outcomes included in the RMA objective. The objective then becomes the focus of all implementation actions. Implementation actions that focus on achieving the objective limit unanticipated and unacceptable changes to RSCs or negative affects to recreation opportunities. Implementation actions that do not have a functional purpose should not be undertaken. The need, appropriateness, or relevance of each implementation action must be evaluated by its ability to:
 - a. Support the RMA objective.
 - b. Maintain or enhance desired physical, social, or operational RSCs.
 - c. Comply with allowable uses and management action decisions identified in the LUP.
 - d. Support LUP decisions where SRPs will be issued, and/or mitigate visitor health and safety issues, recreation impacts on natural and cultural resources, and use or user conflicts.

B. Types of Recreation Actions.

When identifying a suite of possible implementation actions, it may be helpful to evaluate each proposed implementation action for its need, appropriateness, or relevance. See Figure 30 for an example of rationale for implementation actions. LUP decisions and implementation decisions result in actions that can have an indirect or direct influence on visitors. See Figure 31 for types of indirect and direct recreation actions.

Figure 30 – Example of Rationale for Implementation Actions

		Ration	nale for Implemer	ntation	
	Supports the recreation management area objective	Maintains or enhances desired physical, social, or operational recreation setting characteristics	Complies with land use plan allowable use or management action decisions in the land use plan	Supports land use plan decisions where special recreation permits will be issued	Mitigates health and safety, resource, or use/user issues.
Implementation Action					
1. Rehabilitate Rocky Road and construct the single-track mountain bike trail.	*	×			
2. Limit tour companies to 15 clients per group in the Mack Ridge Recreation Management Zone.		*			
3. Develop a programmatic environmental assessment for the issuance of special recreation permits.			*	*	
4. Expand the parking area to accommodate horse trailers.	*				
5. Designate campsites along the Black Ridge access road.		×			*
6. Close six high-use recreation areas to target shooting.			×		*

- 1. **Indirect Actions.** These actions are more lighthanded and subtle, designed to influence or modify visitor behavior and land uses, and retain the visitor's freedom to choose.
- 2. **Direct Actions.** These actions are more heavyhanded and overt, designed to control visitor behavior and land uses, and restrict the choices of visitors.

Figure 31 – Types of Recreation Actions

Types of Recreation	Actions
INDIRECT	Within the R&VS program:
ACTIONS	- Charge entrance fees.
(emphasis on	- Improve (or not) access to and through a recreation area.
influencing or	- Improve (or not) campsites and other facilities.
modifying visitor	- Improve (or not) fish and wildlife populations (e.g., stocking fish).
behavior;	- Advertise specific attributes of an area or underused areas.
individual retains	
freedom to choose;	1 6
smaller degree of	- Develop livestock waters and salt away from high-use recreation areas.
control of	- Develop best management practices for surface-disturbing activities in
recreation use and	RMAs.
other programs)	- Develop conditions of approval to protect recreation values under
	mineral material regulations.
	- Identify right-of-way avoidance areas with special terms or conditions.
	77711 1 7 7 7 7 7
DIRECT	Within the R&VS program:
ACTIONS	- Require permits.
(emphasis on	- Require reservations.
regulation of	- Zone incompatible uses spatially.
visitor behavior;	- Assign campsites.
individual choice	- Limit use via access points.
restricted; larger	- Limit size of groups, number of horses, vehicles, etc.
degree of control	- Limit camping to designated sites.
of recreation use	- Limit length of stay.
and other	- Restrict recreation activities, such as target shooting, hunting, or fishing.
programs)	
	Within Other Programs:
	- Close the area to livestock grazing.
	- Apply a no surface occupancy stipulation for surface-disturbing activities.
	- Close areas to mineral material sale (disposal).
	Close areas to mineral material sale (disposal).Identify right-of-way exclusion areas.
	Close areas to mineral material sale (disposal).Identify right-of-way exclusion areas.

(Manning 2010)

3. **Indirect vs. Direct.** Managers must evaluate the application of indirect versus direct recreation actions because the types of management actions and management controls (i.e., operational RSCs) affect the visitor's experience in different ways. Considerations include:

- a. The amount of change or control that is needed to manage recreation use.
- b. The effectiveness of helping achieve the recreation objective and RSCs.
- c. Staffing and management costs.
- d. Public support of the type of recreation decisions.
- 4. Many indirect types of recreation actions (e.g., visitor services) are not LUP-level decisions and can be incorporated into the LUP as best management practices or identified during implementation. Most direct types of recreation actions (e.g., visitor use limitations or restrictions) are LUP-level decisions. Typically, LUPs will contain a complementary mix of direct and indirect actions.
- 5. **Application to Adaptive Management.** Recreation managers can also use the LUP to establish criteria that will guide subsequent site-specific use decisions (reference BLM Handbook H-1601-1, "Land Use Planning," page 13) by establishing monitoring standards and indicators for adaptive recreation management strategies. For example, an adaptive recreation management strategy can apply indirect types of actions with the understanding that if RMA standards and indicators are not being achieved, more direct types of decisions/actions will then be implemented.

C. Recreation Management.

Recreation management is defined as on-the-ground management of resources, visitors, and facilities, including the regulation of other resource program actions that impact recreation opportunities and recreation settings. Subsequent recreation management can involve RAMPs and project plans. These implementation-level plans are completed, as necessary, to implement the decisions in the LUP.

- 1. Recreation Area Management Plan. RMAs with complex implementation issues may require a subsequent plan to: 1) address implementation issues not addressed in a LUP or 2) provide specific direction for on-the-ground implementation of the LUP over a discrete management unit. RAMPs should outline actions, roles, and responsibilities for the BLM and, perhaps, other collaborating community recreation-tourism providers who affect RSCs or the kinds of recreation opportunities being produced. They also may include other actions necessary to achieve interdisciplinary LUP objectives. RAMPs may be developed for an RMA, multiple RMAs, or areas with connected recreation actions. RAMPs may precede project plans.
 - a. General RAMP Document Format. BLM recreation planning guidance affords the recreation planner considerable discretion in developing the format of a RAMP. While the general format of a RAMP is not rigidly defined, all RAMPs must address the four implementation categories—management, administration, information and education, and monitoring—as outlined in BLM Handbook H-1601-1, "Land Use Planning," Appendix C.

b. Sample RAMP Format.

(1) **Section 1 – Introduction.**

- (a) Executive summary.
- (b) Purpose of the RAMP.
- (c) Relationship to other documents (e.g., LUP management direction, policy documents).
- (d) Area overview (e.g., resources, topography, land ownership, planning issues, opportunities).
- (e) Objectives. (Note: RAMPs may have objectives. However, at this level of planning, they are classified as implementation objectives (see Figure 32). Implementation objectives support and are tiered to LUP decisions and RMA objectives. While LUP objectives are broader in scope, implementation objectives describe how RMA objectives will be achieved within the parameters established in the LUP. Implementation objectives are more site-specific and usually begin with a "to do" action verb, such as provide, build, perform, manage, maintain, develop, create, or evaluate.).

Figure 32 – Examples of Implementation Objectives

Land Use Plan Objective for the Salmon Lake ERMA: Through the life of the plan, the Salmon Lake ERMA offers visitors the opportunity to participate in fishing and boating in an area where the existing natural physical character of the lakeshore is modified only by a few new recreation developments.

Implementation Plan Objectives for the Salmon Lake ERMA

<u>Management Objective</u>: By 2014, develop a project plan that includes a boat launch, parking area, and fish cleaning station at the Eastside Campground with "Fishing is Fun" funding.

<u>Administration Objectives</u>: Within 6 months of plan approval, develop and publish supplementary rules that describe conditions of use, including hours of operation, prohibition of target shooting, and penalties for noncompliance.

Once recreation sites are developed, evaluate recreation sites to determine if appropriate fees are charged in accordance with the Federal Lands Recreation Enhancement Act.

<u>Information and Education Objective</u>: By 2016, develop an information and education plan with the state game and fish office that targets local elementary and middle schools, girl and boy scouts, and similar youth organizations, regarding the fishing opportunities available at Salmon Lake.

<u>Monitoring Objective</u>: Coordinate with local law enforcement agencies (e.g., BLM, county sheriff, USFS, local game and fish department) to perform daily visitor use monitoring during the peak seasons to ensure compliance with supplementary rules and regulations.

(2) Section 2 - Management.

- (a) Commitment of resources.
- (b) Services to be offered to visitors.
- (c) Concessions.
- (d) Development of facilities (e.g., developed recreation sites, roads and trails, trailheads).
- (e) Access.
- (f) Visitor health and safety.
- (g) Other management requirements.

(3) Section 3 - Administration (Regulatory Actions).

- (a) Implementation of allocation systems.
- (b) Permits/permit systems.
- (c) Fees.
- (d) Use restrictions.
- (e) Partnership agreements.
- (f) Business plans or fiscal accountability systems.
- (g) Data management protocols.
- (h) Timelines.
- (i) Priorities for implementation.
- (i) Cost estimates of implementation projects.

(4) Section 4 - Information and Education.

- (a) Map and brochure development.
- (b) Website development.

- (c) Outreach efforts.
- (d) Marketing.
- (e) Events.
- (f) Interpretation.
- (g) Environmental education.
- (h) Sign placement.
- (i) Other visitor information delivery services.
- (5) Section 5 Monitoring (Recreation Resources and Human Use).
 - (a) Visitor use and use patterns.
 - (b) Recreation-caused resource effects or impacts.
 - (c) Law enforcement role.
 - (d) Visitor satisfaction.
 - (e) Effectiveness or attainment of outcomes-focused management objectives, RSCs, standards, and indicators.
- 2. **Project Plan.** Project plans identify the site and facility design requirements for construction. A field office may conduct site-specific planning and NEPA analysis on a project-by-project basis. Project-specific implementation planning and NEPA analysis must be tiered to the LUP and support RMA objectives.
- 3. **Implementation Planning and Design Process.** The planning and design process is a systematic sequence of planning, design, and construction steps that, when followed, will produce a quality facility. See Figure 33 for an illustration of the planning and design process. It is imperative that an interdisciplinary team be involved throughout the planning and design process and should include resource specialists, partner organizations, user groups, and other interested parties. For a detailed description and examples of the BLM's planning and design process, refer to "BLM Guidelines for a Quality Built Environment," December 2010. The purpose of using these guidelines is to help ensure all BLM facilities meet the same high standard and the needs of visitors.

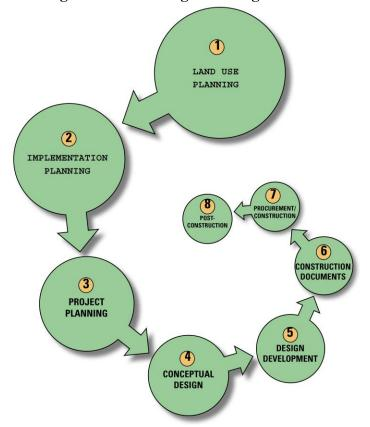


Figure 33 – Planning and Design Process

D. Recreation Administration.

Recreation administration consists of regulatory actions, including planning and analysis and the implementation of allocation systems, permits, fees, use restrictions, and partnership agreements, as well as business plans or fiscal accountability systems and data management protocols.

- 1. **Permits and Fees.** The BLM's recreation permit and fee policy is outlined in BLM Manual 2930, "Recreation Permits and Fees," and is further discussed in BLM Handbook H-2930-1, "Recreation Permit Administration." The objectives of the BLM's recreation permit and fee policy are to:
 - a. Standardize administrative procedures for the issuance and management of recreation permits, and be as consistent as possible with other federal agency policies.
 - b. Manage permits, recreation fees, and commercial services in a way that is business oriented, efficient, and accountable.
 - c. Establish a permit and fee program that supports the emphasis of resource-dependent recreation opportunities, while responding to demonstrated needs for recreation programs and facility development that protect resource values and public health and safety.

- d. Establish a permit and fee program that provides needed public services and satisfies recreation demand within allowable use levels, while minimizing user conflicts and protecting and enhancing public lands, recreation opportunities, and sustainable and healthy ecosystems. This includes maintaining recreation programs and facilities with a standard that protects the resource, the public, and their investment and that fosters pride of public ownership.
- e. Assure that recreational users assume an appropriate share of the cost of maintaining recreation programs and facilities and protecting the resources, by establishing and assessing equitable fees at appropriate facilities and for certain uses of the public lands.
- f. Assure that the United States is provided a fair return for commercial recreational use of the public lands. (This does not include maximizing revenue.).
- g. Issue recreation permits in an equitable manner for specific recreational uses of the public lands and related waters as a means to manage visitor use; provide for visitor health, safety, and enjoyment; minimize adverse resource impacts; and provide for private and commercial recreation use according to limits or allocations established through the BLM planning system.
- h. Assure that recreation permits are specifically addressed in land use planning. This includes identifying both the types of recreation permits and activities that support the management objectives for each RMA and RMZ, as well as identifying recreational events and activities that will not be permitted. The foundation for recreation permitting decisions in a LUP is an outcomes-focused management approach as outlined in "A Unified Strategy to Implement 'BLM's Priorities for Recreation and Visitor Services' Workplan," 2007.
- 2. Allocation Systems. One of the key implementation actions available to recreation planners to manage recreation settings are the wide variety of recreation use allocation systems. Recreation use allocation is defined as the deliberate distribution of recreation use opportunities between the commercially outfitted and the nonoutfitted sectors of the public. Approaches for allocation between groups include, but are not limited to, historic use, even split, freedom of choice, temporal and/or spatial zoning, etc. Decisions on whether to make use of a particular allocation system should be based on whether the allocation system has a direct relationship to the setting objectives identified in either the LUP or specific area management plans. That is, land managers should be able to show that the implementation of a particular allocation system will help achieve and maintain the desired recreation setting and opportunities and be able to facilitate targeted outcomes. Adaptive management principles should play a key role in any decision to implement an allocation system. If monitoring shows a particular allocation system is not working as intended, recreation planners should be responsive and make adjustments in a timely manner.

- a. **Special Recreation Permits.** A key part of recreation use allocation is the issuance of SRPs. While SRPs are required for all commercial service providers operating on public lands and waters, the BLM has the authority to deny a permit if it can be shown that the issuance of a particular permit would (1) negatively impact the recreation setting or (2) increase conflicts with other SRPs and individual users. The BLM can also deny a permit if (1) the field office does not have the ability to administer and monitor SRPs and visitor use or (2) it can be shown there is little to no public demand for services. Managers should, on a frequent basis, conduct needs assessments to analyze these factors and make determinations regarding the type and level of SRPs needed in particular areas that will help achieve the recreational setting goals and objectives. Managers are encouraged to make use of programmatic environmental assessments, completed in conjunction with outfitter needs assessments, to streamline the decisionmaking process pertaining to the issuance of SRPs and to support the rationale for denying SRPs where appropriate.
- 3. **Use Restrictions and Supplementary Rules.** Supplementary rules are established to set forth rules for the: protection of public lands and resources; protection of the public in its use of recreation areas, sites, and facilities on public lands; and penalties that may be imposed for failure to obey the regulations. The rules are designed to augment existing laws contained in the Code of Federal Regulations. The ability for the BLM to establish supplementary rules and regulations can be found in 43 CFR 8365.1-6 and 43 U.S.C. 1740, "Rules and Regulations."
- 4. **Partnerships and Collaboration.** Collaboration is a process in which interested people work together to seek solutions. A partnership is an agreement between two or more entities, created to achieve or to assist in reaching a common goal. Partnerships may involve one organization utilizing another's unique abilities, equipment, or services, or it may be a sharing of resources (e.g., money, time, knowledge, equipment, etc.) to accomplish short- or long-term objectives for one or all of the participating partners.
 - a. The authorities for collaboration include:
 - (1) Executive Order 13352, "Facilitation of Cooperative Conservation" (August 26, 2004), which has a purpose of ensuring agencies "...implement laws relating to the environment and natural resources in a manner that promotes cooperative conservation, with an emphasis on appropriate inclusion of local participation in Federal decisionmaking, in accordance with their respective agency missions, policies, and regulations."
 - (2) The "Office of Management and Budget and President's Council on Environmental Quality Memorandum on Environmental Conflict Resolution" (November 2005), which further directs agencies to increase the effective use of environmental conflict resolution and to build institutional capacity for collaborative problemsolving.

- (3) BLM Handbook H-1601-1, "Land-Use Planning" (March 11, 2005), which describes the legal authorities for public involvement and collaborative work.
- (4) The National Environmental Policy Act, Section 101.
- (5) The Department of the Interior's Environmental Statement Memorandum No. ESM03-4, "Procedures for Implementing Public Participation and Community-Based Training."
- (6) The Department of the Interior's Environmental Statement Memorandum No. ESM03-7, "Procedures for Implementing Consensus-Based Management in Agency Planning and Operations."
- (7) BLM Instruction Memorandum No. 2005-237, "New Department of the Interior Requirements; Use and Further Distribution of A Desk Guide to Cooperating Agency Relationships."
- b. Consider collaboration with partners if:
 - (1) The problem is beyond the ability of a single individual or group to handle.
 - (2) The issues are appropriate. For example:
 - The identified problem is not so controversial or divisive that stakeholders cannot at least reasonably discuss it in the current circumstances.
 - There is general agreement both about the nature of the problem and the means of solution, but for some reason the needed actions have not been taken.
 - There is general agreement that a problem exists, but there are uncertainties or differences of opinion about how it should be addressed.
 - Although dialogue and debate are critical to the collaborative process, it is also important that the group takes constructive action, rather than just focus on the verbal discussions.
 - (3) The time is right. For example:
 - Certain events can generate a need for collaborative action (e.g., required revision of an RMP).
 - An issue that was too sensitive to handle in the past finally becomes ripe for collaborative problemsolving; or a skilled facilitator or mediator can be brought in to deal with contentious issues.
 - A new, shared concern can bring people together.
 - Changes in government policies, changes in community or organizational leadership, and demographic shifts in the community may open the doors for collaboration.

- (4) Most or all key people/organizations are willing to come to the table.
- 5. **Environmental Assessment of Proposed Actions.** Implementation actions proposed by other programs or project proponents could impact R&VS objectives or management strategies. Consider the following while evaluating proposed actions:
 - a. Ensure that the proposed action answers the who, what, when, where, why, and how questions. The proposed action can be fully evaluated when it is complete.
 - b. Consider the entire action area, including all areas to be affected directly or indirectly by the proposed action, not just the immediate area involved in the proposed action.
 - c. Consider potential interdependent and interrelated activities that are part of the larger action under consideration (e.g., gravel source or asphalt paving facilities that will be necessary to support highway construction.).
 - d. The R&VS analysis should evaluate the:
 - (1) Proximity of the action to recreation use and facilities.
 - (2) Type of effects (direct, indirect, and cumulative).
 - (3) Timing of the effects.
 - (4) Duration of the effects.
 - (5) Frequency of effects.
 - (6) Intensity of effects.
 - (7) Severity of effects.
 - e. Many proposed actions are complex, so deconstructing them into constituent parts can make the analysis easier.
 - f. Connect the facts to the conclusions by using the "because" connection. For example, "There is an estimated loss of 2 miles of horseback riding/hiking trail in Garrett Gulch because of the placement of the highway right-of-way corridor.
 - g. Applicable RSCs should be used to help evaluate and, when possible, quantify the impacts to LUP-level R&VS decisions (e.g., the targeted recreation activities, experiences and benefits, or RSCs).
 - h. Propose design features and/or mitigation measures based on reducing the impacts to the LUP-level R&VS decisions.

- i. If an impact to the LUP-level R&VS decision is recognized as part of the environmental assessment record of decision, the authorized officer must document in the record of decision:
 - (1) The direct, indirect, and/or cumulative impact to the LUP-level R&VS decision.
 - (2) The rationale for approving the action.
 - (3) Why the LUP amendment is not necessary if the impact is substantial.
- 6. **Land Use Plan Amendments.** Plan amendments (see 43 CFR 1610.5-5) change one or more of the terms, conditions, or decisions of an approved LUP. The BLM regulations in 43 CFR 1600 and the NEPA process detailed in the Council on Environmental Quality regulations in 40 CFR 1500 guide preparation of plan amendments.
 - a. Plan amendments are most often prompted by the need to:
 - (1) Consider a proposal or action that does not conform to the LUP.
 - (2) Implement new or revised policy that changes LUP decisions.
 - (3) Respond to new, intensified, or changed uses on BLM lands.
 - (4) Consider significant new information from resource assessments, monitoring, or scientific studies that require changing LUP decisions.
 - b. Monitoring data should be used to support LUP amendments. R&VS amendments may include:
 - (1) The designation of a new RMA or elimination of an existing RMA.
 - (2) Changes to existing RMA boundaries.
 - (3) Amending RMA outcome objectives.
 - (4) Amending LUP-level allowable uses and management actions.
 - (5) Establishing rules or regulations to control resource damage, use/user conflicts, and visitor health and safety issues.

E. Information and Education.

Information and education efforts tell the BLM's customers what kinds of recreation opportunities are available, how to find them, and how these opportunities can be enjoyed responsibly and sustainably. This category of implementation actions includes outreach efforts,

promotion, interpretation, environmental education, and other visitor services. Products include maps, brochures, websites, signs, and other visitor information delivery services.

- 1. Maps, Brochures, Websites, and Other Visitor Information Delivery Services.

 Calibrate the message for the intended audience, and then select the appropriate media.

 Examples of appropriate media may include signs, kiosks, brochures, websites, and social media. When promoting recreational areas or opportunities targeted to attract local communities, it may be inappropriate to use websites or nationally distributed magazines. Conversely, limiting outreach and information efforts to onsite kiosks in areas targeted to attract and serve international visitors may also be inappropriate.
 - a. The information and education section must support the RMA objective. The objective will help the recreation planner design an appropriate information and education strategy that may address such issues as:
 - (1) Whether an RMA will be actively promoted or simply identified.
 - (2) Whether information or education efforts will occur onsite or offsite.
 - (3) Whether signs or facilities are needed and where they are needed.
 - (4) Whether the information provided will direct users to specific locations.
 - b. In ERMAs, recreation is managed commensurately with other resources and uses. This means that recreation outreach messages must be designed and delivered in ways sensitive to and compatible with the needs of the commensurate resources.
- 2. **Interpretation and Environmental Education.** Information and environmental education programs are crucial to successfully implement recreation decisions adopted in the LUP. From a visitor's perspective, an information and environmental education strategy helps visitors make better recreational choices by matching them with the appropriate areas, allowing realization of the high-quality experiences they seek. From a field manager's perspective, effective information and education efforts help sustain the character of the recreation settings and deliver the desired recreation opportunities.

Developing an information and education plan for RMAs should be considered on a case-by-case basis. Work closely with field office staff, local tourism offices, local chambers of commerce, and external affairs to develop an information and environmental education plan tailored to the requirements of specific RMAs. Consider the following when developing an information and environmental education plan:

- a. Determine what the public wants to know (e.g., access, maps, facilities, points of interest).
- b. Determine what else the public needs to know (e.g., safety, hazards, restrictions, rules,

ethics, tolerance for other users, emergency contacts).

- c. Identify your target audience (i.e., local, regional, national, international).
- d. Design the information and environmental education program so that it matches the target audience with the available recreation opportunities.

F. Monitoring.

Outcomes-focused management requires the recreation program to have a foundation in recreation science by making an investment in recreation monitoring and relying less on intuition and personal judgment.

- 1. Land Use Plan-Level Monitoring. The regulations in 43 CFR 1610.4-9 require that LUPs establish intervals and standards for monitoring and evaluations, based on the sensitivity of the resource decisions involved. LUP monitoring (effectiveness monitoring) is the process of collecting data and information in order to determine whether or not desired outcomes (expressed as goals and objectives in the LUP) are being met (or progress is being made toward meeting them) as the allowable uses and management actions are being implemented. In BLM Handbook H-1601-1, "Land Use Planning," each resource program identifies LUP-level decisions. The use of R&VS effectiveness monitoring ensures that implementation actions are helping achieve the R&VS objectives identified in the LUP.
- 2. Monitoring the Attainment of Outcomes-Focused Management Objectives. R&VS outcomes-focused management objectives should be monitored on a continual schedule. Monitoring ensures the long-term ability of the BLM to offer quality recreation opportunities. RMA outcomes and objectives should be monitored through periodic visitor assessments (e.g., informal interviews, focus group surveys, and visitor surveys). The evaluation of the monitoring data should make conclusions about the visitor's ability to realize RMA recreation opportunities.

Achieving the standards set by the R&VS objective may take time based on the extent of change needed to create the desired RSC and the ability to complete key implementation actions. Monitoring outcome objectives will not provide viable feedback until there has been substantial progress made through implementation actions to create the desired RSCs. If monitoring indicates that the participants in the primary activity are not achieving the targeted outcomes due to conflicts with other recreation activities, then activities that are not compatible with the targeted recreation activities may need to be constrained or eliminated.

The benefit of writing objectives in the format identified in Chapter 2A2 is that they then encompass the standards and indicators used to monitor the realization of the outcomes. Indicators are what will be measured, and standards are the measures of achievement or permissible conditions allowed. For example, using the SRMA objective in Figure 34, the

indicators include the targeted activities, experiences, and benefits, and the standard is "an average 4.0 realization of the targeted experiences and benefits."

One benefit of writing objectives in this format is that the activities, experiences, and benefits are used to monitor the realization of the outcomes and achievement of the SRMA objectives.

Figure 34 - Indicators and Standards in an Outcome-Based Objective for a SRMA.

Within the Black Mountain SRMA, by the year 2015 and thereafter, participants in recreation assessments will report an average 4.0 realization of the targeted experiences and benefits (4.0 on a probability scale, where 1.0 equals not realized and 5 equals totally realized).					
Activities	Experiences	Benefits			
Mountain BikingCamping	 Releasing or reducing mental tension Enjoying frequent access to outdoor physical activity Developing skills and abilities For the challenge or sport 	 Personal: Improved physical fitness/better health maintenance Restored mind from stress/tension/anxiety Improved outdoor recreation skills Living a more outdoor-oriented lifestyle Improved balance of work and play 			
		Community/Social: • Lifestyle improvement or maintenance Environmental: • Preserve the special landscape character of this place Economic: • Greater value-added local services			
		• Increased desirability as a place to live or retire			

3. **Monitoring Recreation Settings.** Impacts on physical and social RSCs are inevitable consequences of human use of BLM lands. Monitoring ensures the long-term protection of RSCs. The primary emphasis of monitoring recreation settings should be on achieving or maintaining the desired RSCs. The desired physical, social, and operational RSCs of SRMAs and the qualities and conditions identified for ERMAs ensure recreation use and other land uses are consistent with RMA management focus and are maintained at acceptable levels. While carrying capacities and land use limitations may not be initially implemented, a good monitoring strategy (e.g., limits of acceptable change strategy) alerts managers to unacceptable changes/trends over time so managers can enact proactive implementation actions to protect RSCs.

The monitoring strategy for recreation settings should focus on the specific RSCs (indicators) and their respective RSC descriptions (standards) that serve to define the threshold or the "limit of acceptable change." These indicators and standards are found in the LUP and can be in narrative form, matrix form, or mapped (see Chapter 2B). Since it

may not be feasible to measure the condition of and change in all RSCs, the most determinative or influential RSCs should be monitored. Monitoring recreation settings can be performed by BLM staff, volunteers, or even permittees. Illustration 6 provides examples of monitoring forms for social RSCs.

- 4. **Implementation Monitoring.** Implementation monitoring from a planning prospective is the process of tracking and documenting the execution (i.e., was it done?) of LUP-level management actions and allowable use decisions and subsequent implementation decisions. This report is often done annually. The report should document which R&VS implementation actions were completed and which further actions are needed to continue implementing LUP decisions.
- 5. **Monitoring Recreation Implementation Actions.** Monitoring R&VS implementation actions and the results of those actions (i.e., did it do what was expected?) are critical in determining if the action is helping achieve the RMA objective and desired RSCs. Make sure all implementation actions are designed and implemented with the intent of maintaining and/or achieving the desired RSCs.
- 6. **Monitoring Visitor Use and Use Patterns.** Monitoring visitor use and use patterns involves collecting and evaluating site inventory and condition data to establish a baseline or to identify trends in visitor use and visitor impacts over time. This information is useful in visitor use management and to reduce resource impacts of recreation use.
- 7. Adaptive Recreation Management Process. Simply put, adaptive recreation management is not possible without effective monitoring because monitoring data shows if progress is being made toward achieving LUP objectives. Since accrued monitoring data and evaluation is used to improve future implementation actions, monitoring is continual and never complete. The cyclic process generally includes four phases: planning, implementation, monitoring, and evaluation.

Adaptive recreation management under outcomes-focused management is a structured, iterative process for continually improving implementation actions, recreation practices, and recreation policies, based on monitoring the visitor's realization of the clearly defined R&VS objectives established in the LUP. Monitoring is used to determine if implementation actions and desired recreation settings are helping visitors that participate in the primary activities realize the targeted outcomes. If not, implementation changes are made that will best ensure that recreation opportunities are available and outcomes are realized, met, or reevaluated.

8. **Monitoring Plans.** A recreation monitoring strategy should be developed that identifies such items as indicators, standards, protocols, frequency, documentation, who does the monitoring, and estimated costs. Monitoring plans can also outline the implementation actions that will be performed if the standards are not met. Monitoring plans do not need to be complex documents. Illustration 7 provides an example of a basic monitoring strategy.

Glossary of Terms

Following are definitions of terms used in this handbook and in BLM Manual 8320, "Planning for Recreation and Visitor Services." Also, see definitions for terms used in Section 103 of the Federal Land Policy and Management Act and the planning regulations in 43 CFR 1601.0-5; this glossary does not supersede those definitions or those in other laws and regulations.

-A-

activity-based management: Management that focuses on providing activities and the ability of users to engage in desired activities.

allocation: There are two types of allocation decisions, resource allocation and recreation-use allocation. Resource allocations are land use plan decisions, and recreation-use allocations are generally implementation-level decisions.

-B-

benefits: The result of a satisfying recreation experience that leads to (1) an improved condition or (2) maintenance of a desired condition. These accrue from recreation participation, may be both short and long term, and may be realized onsite and offsite.

benefits-based management: A recreation and resource planning and management system used by managers and their collaborating partners to assure an array of benefit opportunities are being provided and to target and facilitate the realization of one or more specific types of benefits desired. Benefits-based management is one specialized application of the beneficial outcomes approach to leisure.

-D-

designation: The act of indicating or identifying. This may be accomplished in various ways, including Public Law (e.g., wilderness areas), Presidential proclamation (e.g., national monuments), or by administrative action through Secretarial designation or the land use plan. Recreation management areas are designated through the land use plan.

-E-

experience-based management: Management that focuses on the demand for opportunities to realize desired experiences as well as desired activities.

extensive recreation management area: An administrative unit that requires specific management consideration in order to address recreation use, demand, or recreation and visitor services program investments.

-G-

goal: A broad statement of a desired outcome. Goals are usually not quantifiable and may not have established timeframes for achievement.

-I-

implementation plan: A site-specific plan written to implement decisions made in a land use plan. An implementation plan usually selects and applies best management practices to meet land use planning objectives. Implementation plans are synonymous with activity plans. Examples of implementation plans include interdisciplinary management plans, travel and transportation management plans, habitat management plans, recreation area management plans, recreation project plans, coordinated resource management plans, and allotment management plans.

implementation plan decisions: Decisions that take action to implement land use plan decisions; generally appealable to the Interior Board of Land Appeals under 43 CFR 4.410.

-()-

objective: Specific desired outcomes for resources. Objectives are usually quantifiable and measurable and may have established timeframes for achievement (as appropriate).

outcomes-focused management: An approach to park and recreation management that focuses on the positive outcomes of engaging in recreational experiences. Outcomes are categorized as individual, social, economic, and environmental.

-P-

project plans: Project plans identify the location of facilities or other development within the site and address the design requirements for the survey and design phase for construction.

-R-

recreation: Use of leisure time to freely engage in activities in a variety of settings that provide personal satisfaction and enjoyment and contribute to the renewal and refreshment of one's body, mind, and/or spirit.

recreation area management plan: Identifies the specific recreation implementation actions to be taken to realize the decisions made in the land use plan, including specific recreation permitting or use allocation decisions. The plan must address the four components of implementation: management, administration, information and education, and monitoring.

recreation experiences: Immediate states of mind resulting from participation in recreation opportunities that result in benefits.

recreation management zone: A subdivision of a recreation management area that further delineates specific recreation opportunities and recreation setting characteristics.

recreation opportunities: The combination of recreation activities, settings, and experiences provided by a specific geographic area.

Recreation Opportunity Spectrum: A widely used planning and management framework for classifying and defining recreation opportunity environments ranging from the primitive to the urban. This continuum recognizes variation among the components of any landscape's physical, social, and operational attributes.

recreation resources: Landscape characteristics found within an area that may include natural or cultural features, constructed facilities, and infrastructure.

recreation settings: The collective distinguishing attributes (recreation setting characteristics) of a landscape. Recreation settings determine the production of recreation opportunities.

recreation setting characteristic: Derived from the Recreation Opportunity Spectrum, these characteristics are categorized as physical, social, and operational components and are further subdivided into specific characteristics (attributes). These characteristics are categorized across a spectrum of classes that describe a range of qualities and conditions of a recreation setting, for example primitive to urban.

-S-

special recreation management area: An administrative unit where the existing or proposed recreation opportunities and recreation setting characteristics are recognized for their unique value, importance, or distinctiveness, especially compared to other areas used for recreation.

-V-

visual resource inventory: The visual resource inventory process provides BLM managers with a means for determining visual values. The inventory consists of a scenic quality evaluation, sensitivity level analysis, and a delineation of distance zones. Based on these three factors, BLM-administered lands are placed into one of four visual resource inventory classes.

visual resource management: The inventory and planning actions taken to identify visual values and to establish objectives for managing those values; and the management actions taken to achieve the visual management objectives.

Acronyms

BLM – Bureau of Land Management

EIS – environmental impact statement

ERMA – extensive recreation management area

GIS – geographic information system

LUP – land use plan

NEPA – National Environmental Policy Act

RAMP – recreation area management plan

R&VS – recreation and visitor services

RMA – recreation management area

RMP – resource management plan

RMZ – recreation management zone

ROS – Recreation Opportunity Spectrum

RSC – recreation setting characteristic

SRMA – special recreation management area

SRP – special recreation permit

Illustration 1 – Example of a Small Group Discussion Script

mustration 1 – Example of a Sman Group Discussion Script
Name of Recreation Management Area: Describe Participant Group:
Number of Attendees: Date: a.m./p.m. Facilitator:
Group Script — Recreation Participants:
Assessing Experience, Benefit, and Recreation Setting Character Preferences
I. Sign-in.
 The assistant moderator ensures guests sign-in, distributes name tags, and asks each participan to complete a one-page demographic survey.
II. Introduction (8 minutes)
The moderator introduces self and describes the study.
"The purpose of this study is to better understand the value and importance of theRecreation Management Area to recreation participants. This information is needed to help the BLM and its collaborators more responsively plan and manage the area. This information will also help collaborating recreation-tourism providers in business and local governments do a better job working together to meet the needs of visitors and affected area residents, their communities and economies, and the environment. The aim of this study is to identify your desires for specific kinds of recreation activities, experiences, and beneficial outcomes, as well as the character of public lands recreation settings. Another aim of this study is to identify your desires for what the BLM and collaborating recreation-tourism providers do to manage the area and its use and to serve you as customers."
Describe the specific purpose for today's meeting:
"The specific purpose for today's meeting is to learn what is important to you by focusing our attention on key issues and giving you the opportunity to interact with one another. We want to create an environment in this meeting that stimulates your expression. Feel free to say precisely how you feel about how the area affects you, even if your view differs from someone else's. Our role as moderators is to be neutral, keep the discussion focused, give everyone the opportunity to respond, and finish on time."III. Review the subject recreation management area, and introduce participants to maps and recreation management subunits or zones (1 minute). III. Review the subject recreation management area, and introduce participants to maps and
recreation management subunits or zones (1 minute).

"We want to make sure that each of us has in mind the same area context for our group discussion.

On the wall are maps of the ______ Recreation Management Area showing boundaries and several subunits or recreation management zones. These units may be adjusted in the plan, depending on the kinds of input received. But for now, these zones outline areas that have some commonality in terms of the types of recreation opportunities presently available, recreation use patterns, management issues and concerns, and so forth. These kinds of issues often vary widely

89

from zone to zone, so we're going to try to focus our discussion on each of these zones, one at a time. We'll try to keep the discussion focused to avoid capturing your ideas and thoughts within the wrong spatial context."

IV. Describe ground rules of the focus group discussion (1 minute).

"Before we get started, we would like lay out some simple ground rules to help facilitate our discussion. First, we will be trying to capture your thoughts and ideas on flip charts. Sometimes things come too fast to get everything down on paper. So to avoid interrupting the flow, we are taping the session to make sure we don't miss anything. We want to provide everyone here the opportunity to be heard, so I may call on some of you to participate in the open discussion. To help focus our dialogue and ensure that each of these meetings is conducted within the same context, we have a format and schedule for today's focus group. We will try to stay on schedule so we have time to complete all discussion topics. Last but not least, we hope you can stay for the complete discussion. We anticipate taking about one-and-a-half hours to complete this focus group dialogue."

V. Warmup and recreation activities (10 minutes).

"Let's begin by introducing ourselves. I	Please say your name, what you do, and which organization or
business you are with, and then share	with the group the kinds of recreation activities you have engaged
in within the	Recreation Management Area. Be sure to tell us which zone or
zones you are talking about."	

Critically important procedural logistics:

Beginning with the above dialogue, the moderator and assistant moderator must ensure that both they and all participants are on the same contextual page, or results will be jumbled. Most important among these is (a) the specific zone within the recreation management area being discussed. After that come (b) activities, (c) experiences, (d) benefits or beneficial outcomes, (e) recreation setting conditions, and (f) implementing management, marketing, monitoring, and administrative actions. Participants will often want to talk in generalities, but the moderator must try to anchor the dialogue to a specific recreation management zone at all times as the group moves through the discussion (i.e., from "b to e").

Make this as easy as possible for participants to follow. If you can, line up as many flip charts as there are different components of recreation production. You should begin with activities on the left, then move on to show experiences for those activities on the second chart, benefits being attained subsequent to those experiences on the third chart, the necessary setting conditions required/preferred to produce those opportunities/outcomes on the fourth chart, and finally move on to discuss implementing actions with the fifth chart. But remember, as you move from left to right, you must stay within the same zonal context.

Alternatively, you could simply affix "Post It Note" or other flip chart paper to the walls and write your way across each zone. Remember, Aldo Leopold said, "The first rule of intelligent tinkering is to save all the pieces!" These are all the pieces of recreation. So don't leave any of them out, but help keep it simple by the way you moderate and how you arrange flip charts to record participant output. The following graphic representation will help efficiently set up the focus group meeting:

	Activities	Experiences	Benefits	Settings	Actions
Zone					
1:					
Zone					
2:					
Zone					
3:					

90

 The moderator leads the discussion, and the assistant moderator records the discussion on the flip chart.

"As a recreation participant, you engage in a variety of recreation **activities** in your outings within in the area. Which activities have you participated in or seen other visitors doing?" (Add a new header to the activities flip chart, indicating that it is for visitors)

VI. Recreation experiences (15 minutes).

"For every recreation outing, participants derive experiences. Experiences are psychological outcomes or the immediate states of mind that come to us as we engage in recreation.

"We're now going to hand out an initial checklist of **experiences.** Do not feel constrained by the items on this list, but instead use it as a worksheet to make you think about your own experiences and those of others. For each recreation activity in which you've participated, list some of the most enjoyable or satisfying experiences that go with that activity. If you desire experiences that you don't see listed, that's OK. Just tell us what is important to you."

 The assistant moderator hands out the experience checklist and then pairs the experiences that come from the discussion with the activities just recorded. (Hint: Devise a numbering system to track across from the activities to the experiences on the next flip chart.)

VII. Benefits (30 minutes).

"Thus far, we have talked about the importance of the	area to your own
attainment of personal experiences derived from recreation benefits or beneficial outcomes that stay with you after y "benefits" are improved conditions, maintained conditions, right, we know that recreation can improve our lives in man opposite outcome."	n participation. Now, let's talk about the ensuing our recreation outing. What we mean by and the prevention of worse conditions. Done
So, to begin with, we would like to have you think about the area improves conditions for individuals. Remember, these from recreating within the	are the value-added conditions that you attain Recreation Management Area, and which you
"We're handing out another checklist, this one on benefits, of beneficial and disbeneficial outcomes most important to benefits on this list."	
 Individual or personal benefits may include things like i unwanted stress, a greater understanding and apprecia outdoor skills. 	
 Social or community benefits may include greater community affairs, improved family bonding, reduced exlife, greater cultivation of outdoor-oriented lifestyles, and 	sposure to at-risk youth, an improved quality of
 Economic benefits address such things as greater econogreater community productivity, and improved opportunity 	

Environmental benefits include improved conditions, such as improved visitor resource stewardship, greater community involvement in environmental issues, greater stewardship of the land, and

sustainability of a community's small-town atmosphere.

91
"So let us have you start by focusing only on personal benefits. Think about your own previous recreation outings within theRecreation Management Area. As you do, take a minute or two to circle some of the individual or personal benefit items on the benefits checklist worksheet that you would like to attain, and that you believe others should be able to attain, from recreation outings in this recreation management area. Once again, be sure to list those things most important to you or to others."
"After a couple of minutes of doing this, we will have you share them with one another."
 The assistant moderator hands out the benefits checklist and writes down answers on the third flip chart or third set of recording sheets on the wall.
"Now, let's shift gears a bit and think about benefits realized by like households , groups , and even the entire community . We especially want to focus on the perspectives of those recreation participants who also live here locally. We want to identify some of the benefits that you believe people who live within the adjoining community or communities derive from their own outings within this recreation management areaand the outings of others. So let's think about what is most important to your own households and your communities."
"Before you start, don't forget that benefits also include prevention of worsened conditions. These are what we call "disbeneficial outcomes." So if you can think of some of these that you would like to avoid, you may want to have us list some of these as well. There is a list of disbenefits on the reverse side of the handout."
Now, write down these answers on the flip chart.
"Next, let's think about the economic benefits that are realized by businesses and the local economy because of the Recreation Management Area. Identify some of the economic benefits that you believe your community should derive or already does from recreation-tourism use of the recreation management area and associated visits to your community."
Again, write down these answers on the flip chart.
"Finally, identify some of the environmental benefits that you believe should be accruing to the natural landscape or to the community environment because of the Recreation Management Area."
Last, write down these answers on the flip chart.
"Now, before we finish this section, take a few minutes to think about the importance of these four different kinds of benefits as we plan for the future of the Recreation Management Area. Then, on the experience and benefits checklist worksheet, rank them in descending order—most important first. Do a separate ranking of benefits within each category, indicating relative importance to you and your community."

Record the rankings on a flip chart (following each of the four benefit categories, include as many blanks as there are participants in the room).

Remind participants to think of personal benefits and benefits to households, the community as a

Some Possible Probes:

	whole, and the environment.	, , , , , ,
•	If the Recreation Management Area was not here of benefits do you think would no longer be realized?	e, what kinds
•	• If the Recreation Management Area ceased to example any disbenefits that you would look forward to going away?	xist, are there
	Identify important PHYSICAL settings in the Recreation Management Area (10 n (Refer to the natural resource settings matrix.) The assistant moderator hands out the natural resource settings matrix.	ninutes)
of the _ environ	ddition to the activities you have identified, now please think about the recreation setti e Recreation Management Area. "Setting" refers to an area's cronmental character. It's any unit's distinguishing physical, social, and administrative feaures distinguish the area from other management units and define its uniqueness.	distinctive
the land type an	e first of three different categories of setting characteristics is physical . This involves the and and resources and all manmade facilities. An example might be an area's remoten and location of area roads and trails. Another involves naturalness or the level of develoing physical evidence of grazing, mining, or other land uses."	ess and both
essent	he settings matrix worksheet, circle the physical setting characteristics that you believe the physical setting characteristics that you believe the physical setting characteristics that you believe that for producing the kinds of experiences and other beneficial outcomes you is set for theRecreation Management Area.	
	ice that setting conditions differ according to the specific kinds of activity, experience, a prtunities being produced. So, once again, think in terms of individual management unit	
	The accident mandagates about a new many to the fourth film about (as well about act)	40 400 ale

• The assistant moderator should now move to the fourth flip chart (or wall chart set) to track responses contextually across from activities (1st), to experiences (2nd), to benefits (3rd), and to settings (4th).

IX. Identify important SOCIAL settings in the recreation management area (10 minutes). (Refer again to the natural resource settings matrix.)

"The second setting condition is **social**. This involves the character of recreation use and types of visitors using an area. Examples include numbers of other parties or groups encountered in the area and evidence of other visitors having been in the area."

"On the settings matrix worksheet, circle the **social** setting characteristics that you believe are **essential for producing the kinds of experiences and other beneficial outcomes** you identified earlier for the ______Recreation Management Area."

X. Identify important ADMINISTRATIVE settings in the recreation management area (10 minutes). (Refer again to the natural resource settings matrix.)

"The third setting condition is **administrative**. This is a bit more difficult to describe, but it involves the way in which recreation-tourism providers serve visitors, control use, and manage the area. Examples include the kinds of services provided to accommodate recreation use and to enhance visitor enjoyment. Another might be the kinds of administrative controls and limits used to protect resources and visitors."

93

XI. Begin discussion of implementation actions (25 minutes).

"Producing the right kinds of recreation opportunities (i.e., activities, experiences, and benefits) and sustaining desired recreation setting characteristics (i.e., physical, social, and administrative) requires implementing the right kinds of management actions. There was a time when recreation plans began and ended with this step alone, giving no thought for the positive and negative consequences to settings and recreation opportunity production. We learned some time ago that this doesn't work very well. While many believe that recreation is inherently good, not all recreation ends up adding value to people's lives unless it is structured to explicitly achieve those ends."

"We are now going to ask you to think through each of the paired sets of desired outcomes you have identified for each zone—as well as your corresponding desires for recreation settings—and identify some of the most important actions you think must be taken to achieve those ends. Think not just in terms of what is appropriate for the BLM, but also, perhaps, actions that affect local government and business partners within the community."

"We've organized our flip charts by four distinct kinds of actions, and we would like you to focus the discussion on these four categories."

- Management actions are combined BLM recreation resource, facility, and visitor service actions and collaborating local government and recreation-tourism service provider business partners.
- Marketing actions are the combined recreation information and education, promotion, interpretation, and environmental education actions of the BLM and its collaborating local government and recreation-tourism service provider business partners.
- Monitoring actions are the combined assessment and evaluation actions of the BLM and its
 collaborating local government and recreation-tourism service provider partners required to
 consistently determine whether management objectives are being met, prescribed setting
 characteristics are being sustained, and whether all planned management, marketing, and
 administrative actions have been implemented.
- Administrative actions are the combined legislative, legal, data, and budgetary actions of the BLM and
 its collaborating local government and recreation-tourism service provider partners required to support
 planned management, marketing, and monitoring inputs.

"Let's begin with zone #1."

• The assistant moderator ensures that the fifth flip chart or set of wall charts for "Implementation Actions" has these four subheaders penciled in for each zone.

[Total Elapsed Time: 120 minutes]

$Illustration\ 2-Example\ of\ a\ Questionnaire$

Dear	Resource Area Visi	itor:				
agreeing to partic	sipate in this study. We are conduors so that the BLM can improve	by the Bureau of Land Management and for acting this questionnaire to learn more about their management of the area and enhance	t			
randomly to repre Your questionnai information we condentified with an	The questionnaire is anonymous, and your participation is voluntary. You have been chosen randomly to represent visitors to public lands, so your participation is of great importance to us. Your questionnaire has an identification number so that we can track distribution. All of the information we collect will be used for statistical purposes and at no time will your name be dentified with any results. You are free to withdraw from the study at any time without any type of penalty. Returning the questionnaire will be considered your consent to participate.					
If you have any q ###-###. Thank	•	e feel free to contact at (###)			
PART 1- First, we	e would like to begin by asking son Resource Area where you re	ne questions about your recent visit to the ceived this survey.				
_	BLM public lands the main reason for No	taking your trip away from home? (please ✓ one)				
2. What type of over	night accommodations did you use whil	le in the area? (please ✓ all that apply)				
☐ Camped in a BLM	night in the area (go to Question 3) A-designated campground public lands (not a campground) oground	 ☐ Hotel/motel/resort ☐ Camped in another public campground ☐ Camped on other public lands ☐ Bed and breakfast ☐ Other (specify) 				
2a. If you d	id stay overnight, how many nights did	you stay?				
	were the above accommodations located In the Resource Area Denver metro area	1? (please ✓ all that apply) □ Eagle □ Grand Junction				

$\begin{array}{c} \text{H-8320-1} - \text{RECREATION AND VISITOR SERVICES PLANNING} \\ \text{DRAFT} - \text{FOR REVIEW PURPOSES ONLY} \end{array}$

3. Which of the following information sources did you use for this trip? First, check all the boxes that apply in column A. Next, circle how helpful each information source was in column B.

	A - Used	A - Used B - Helpfulness					
		Not at all	Slightly	Moderately	Very		
	Used	helpful	helpful	helpful	helpful		
Map(s) of area		1	2	3	4		
Public land agency brochure		1	2	3	4		
Past personal experience		1	2	3	4		
Travel magazines		1	2	3	4		
Travel club (AAA, etc.)		1	2	3	4		
Travel books/guides		1	2	3	4		
Outdoor magazines		1	2	3	4		
Newspaper travel section		1	2	3	4		
State welcome center		1	2	3	4		
Park visitor center		1	2	3	4		
Local visitor center/chamber		1	2	3	4		
Internet		1	2	3	4		
Signs/roadside displays		1	2	3	4		
Rangers/BLM staff		1	2	3	4		
Commercial guides		1	2	3	4		
Local business people		1	2	3	4		
Friends/relatives		1	2	3	4		
Travel agent		1	2	3	4		
Other (specify)		1	2	3	4		

	Other (specify)		1	2	3	4
4.	How many years have you been (If this was your first visit, pleas	-	•	area where you	were contacted	d for this study?
5.	Overall, how satisfied were you	with your visit t	o this BLM pu	ıblic land area?	(circle one)	
	•	<i>,</i>	oderately atisfied	Very Satisfied	Extremely Satisfied	

6. To what	extent did each of the following cont	ribute to your satisfaction	while visiting these BL	M public lands?
(circle or	ne number for each)			

	Contributed		Contributed		Contributed
	Some				Most
a. The natural places (e.g., mountains, streams)	1	2	3	4	5
b. The cultural places (e.g., mines, historic sites)	1	2	3	4	5
c. The activities (e.g., four-wheeling, hiking)	1	2	3	4	5
d. The companionship of the people in my group	1	2	3	4	5
e. The towns (e.g., Glenwood Springs, Eagle)	1	2	3	4	5
f. The opportunity to think and reflect	1	2	3	4	5

7. Please estimate the amount of money you and	your group spent on you	our recent trip within 1	.00 miles of these
BLM public lands. (enter the amount for each	ı category):		

Lodging (hotels, motels, resorts, campgrounds, etc.)	\$
Shopping and gifts (clothing, gifts, souvenirs, etc.)	\$

			96
Food, meals, and drink (restaurants, groceries, taverns, etc.)	\$_		_
Tourist services (jeep tours, jeep rentals, museums, outfitters, etc	.) \$_		_
Gas and transportation costs	\$_		_
Other (please specify)	\$ _		_
PART 2 - Now we would like to ask you some questions about y in the Resource Area and favorite recreation			the public lands
8. On the map you received while visiting the Resource divided into zones, and each zone is labeled with a number. Please ident most to your satisfaction during your visit to the Resource flow box below. (<i>Please check one</i>)	ntify the zo	one from your	r map that added
□ Zone 1 Red Hill - Mushroom Rock □ Zone 5 Bocco Mountain □ Zone 2 Red Hill - Northside □ Zone 6 Castle Peak - East □ Zone 3 Hard Scrabble □ Zone 7 Castle Peak - Bac □ Zone 4 East Eagle □ Zone 8 Winter Ridge - Pi	kcountry	ntain	
9. Estimate the number of other groups of people you saw in your most sa	tisfying zo	ne on this trip) :
groups			
10. Please circle the number that best represents how crowded you felt dur zone.	ing your v	risit to your m	ost satisfying
Not at all crowded Slightly crowded Moderately c	rowded	Extremely	y crowded
1 2 3 4 5 6		8	9
11. Please indicate all the activities from the list below in which you partic (✓ all that apply)	cipated in y	your most sat	isfying zone.
backpacking ATV riding mountain biking hiking/walking hunting horseback riding camping motorcycling driving/general sightseeing photography	g S	targ fou sco	ure study get practice ur-wheel driving outing (for hunting) tching wildlife
12. Next, please write which activity, from the above list, was your most	satisfying	activity for th	is visit.
13. How many years have you participated in this activity? year(s)		
14. Approximately how many times have you participated in this activity of	over the pa	ast 12 months	? times
15. Comparing yourself to others who participate in this activity, how wor in this activity on the following scale from one to five? (<i>Please circle</i>		aluate your cu	urrent level of skill

Novice/Beginner -- 1 2 3 4 5 -- Highly Skilled

16. How would you rate this activity as compared with your other leisure pursuits? (<i>Please check one</i>)
\Box This is my favorite leisure interest.
\Box This is among of my favorite leisure interests.
\square I have other leisure interests that are preferred over this activity.
17. How much money do you have invested in specialized equipment and clothing related to this activity? (<i>Please provide an approximate estimate</i>) \$

PART 3 - Now we would like to ask you some questions about the experiences and benefits you received from participating in your favorite activity in your favorite zone while visiting public lands within the ______ Resource Area.

18. Managers would like to know more about the <u>experiences</u> you achieve by participating in your most satisfying activity in your most satisfying zone. **First**, indicate how <u>desirable</u> each of the following experiences was to you when you made the decision to take this trip. **Then**, rate the degree to which you were <u>able to attain</u> each experience during the trip (*circle appropriate numbers for desirability and attainability*)

	Desir	able to	o You			-	Able	e to At	tain	
Not	at all	Extremely			Personal experiences	Not at all			Totally	
desi	rable		desira	able		attai	ned		atta	ined
1	2	3	4	5	Develop my skills and abilities	1	2	3	4	5
1	2	3	4	5	Enjoy the area's wildlife, scenery, views, and aesthetics.	1	2	3	4	5
1	2	3	4	5	Enjoy exploring on my/our own	1	2	3	4	5
1	2	3	4	5	Enjoy risk-taking adventure	1	2	3	4	5
1	2	3	4	5	Enjoy closeness to family/friends	1	2	3	4	5
1	2	3	4	5	Enjoy group affiliation and togetherness	1	2	3	4	5
1	2	3	4	5	Experience the natural surroundings	1	2	3	4	5
1	2	3	4	5	Learn more about things here	1	2	3	4	5
1	2	3	4	5	Able to be more contemplative	1	2	3	4	5
1	2	3	4	5	Get some needed physical exercise	1	2	3	4	5
1	2	3	4	5	Experience adventure and excitement	1	2	3	4	5
1	2	3	4	5	Release or reduce some built-up mental tension	1	2	3	4	5
1	2	3	4	5	Escape everyday responsibilities for a while	1	2	3	4	5
1	2	3	4	5	Enjoy the solitude	1	2	3	4	5
1	2	3	4	5	Enjoy frequent access to outdoor physical activity	1	2	3	4	5
1	2	3	4	5	Gain a greater sense of self-confidence	1	2	3	4	5
1	2	3	4	5	Test my equipment	1	2	3	4	5
1	2	3	4	5	Be with others who enjoy the same things I enjoy	1	2	3	4	5
1	2	3	4	5	For the challenge or sport	1	2	3	4	5
1	2	3	4	5	Get needed physical rest	1	2	3	4	5
1	2	3	4	5	Enjoy a sense of independence	1	2	3	4	5
1	2	3	4	5	Test my endurance	1	2	3	4	5
1	2	3	4	5	Reflect on my character and personal values	1	2	3	4	5

19. Managers would like to know more about the <u>benefits</u> you achieve by participating in your most satisfying activity within your most satisfying zone. **First**, indicate how <u>desirable</u> each of the following benefits was to you when you made the decision to visit public lands. **Then**, rate the degree to which you were <u>able to attain</u> each benefit as a result of your recreation experience in this zone. (*circle appropriate numbers for desirability and attainability*)

	Desirable to You					Able	e to A			
	Not at all Extremely			Personal Benefits		at all			Totally	
desi	rable		desira	able		attai	ined		atta	ined
1	2	3	4	5	Restore my mind from stress/tension/anxiety	1	2	3	4	5
1	2	3	4	5	Improve physical fitness and health maintenance	1	2	3	4	5
1	2	3	4	5	Greater self-reliance	1	2	3	4	5
1	2	3	4	5	Enhance sense of personal freedom	1	2	3	4	5
1	2	3	4	5	Improve sense of control over my life	1	2	3	4	5
1	2	3	4	5	Improve outdoor knowledge and self-confidence	1	2	3	4	5
1	2	3	4	5	Live a more outdoor-oriented lifestyle	1	2	3	4	5
1	2	3	4	5	Restore my body from fatigue	1	2	3	4	5
1	2	3	4	5	Develop stronger ties with my family or friends	1	2	3	4	5
1	2	3	4	5	Greater freedom from urban living	1	2	3	4	5
1	2	3	4	5	Improve ability to relate to local residents and their culture	1	2	3	4	5
1	2	3	4	5	Increase personal accountability to act responsibly on public lands	1	2	3	4	5
1	2	3	4	5	Increase appreciation of the area's cultural history	1	2	3	4	5
1	2	3	4	5	Greater respect for private property and local lifestyles	1	2	3	4	5
1	2	3	4	5	Closer relationship with natural world	1	2	3	4	5
1	2	3	4	5	Greater understanding of the importance of wildlife to my quality of life	1	2	3	4	5
1	2	3	4	5	Greater aesthetic appreciation	1	2	3	4	5
1	2	3	4	5	Improve balance of work and play in my life	1	2	3	4	5
1	2	3	4	5	Improve outdoor recreation skills	1	2	3	4	5
1	2	3	4	5	Greater awareness of this community as a special place	1	2	3	4	5
1	2	3	4	5	Improve opportunity to view wildlife up close	1	2	3	4	5
1	2	3	4	5	Increase opportunity for artistic expression	1	2	3	4	5

20. Managers would like to know more about the <u>community</u>, <u>environmental</u>, <u>and economic benefits</u> that are desired and attained from participating in your most satisfying activity in your most satisfying zone. **First**, indicate how <u>desirable</u> each of the following benefits is to you. **Then**, rate the degree to which you believe that each of these benefits is actually attained by <u>you and others</u> who visit this zone. (*circle appropriate numbers for desirability and attainability*)

	Desira	ble t	o You			_	Able	to A	ttain	
	at all	I	Extrem	•	Community, Environmental, and Economic		at all		Totally	
desi	rable		desira	able	Benefits	atta	ined		attai	ned
1	2	3	4	5	Greater household awareness of and appreciation for our cultural heritage	1	2	3	4	5
1	2	3	4	5	Increase desirability as a place to live or retire	1	2	3	4	5
1	2	3	4	5	Strengthen relationships with family and friends	1	2	3	4	5
1	2	3	4	5	Greater community involvement in recreation and other land use decisions	1	2	3	4	5
1	2	3	4	5	Greater family bonding	1	2	3	4	5
1	2	3	4	5	Lifestyle improvement or maintenance	1	2	3	4	5
1	2	3	4	5	Maintenance/preservation of distinctive community atmosphere	1	2	3	4	5
1	2	3	4	5	Heighten sense of community pride and satisfaction	1	2	3	4	5
1	2	3	4	5	Improve respect for privately owned lands	1	2	3	4	5
1	2	3	4	5	Increase awareness and protection of natural landscapes	1	2	3	4	5
1	2	3	4	5	Greater community ownership and stewardship of recreation and natural resources	1	2	3	4	5
1	2	3	4	5	Greater protection of fish, wildlife, and plant habitat from growth, development, and public use impacts	1	2	3	4	5
1	2	3	4	5	Maintenance/preservation of distinctive public land recreation setting character	1	2	3	4	5
1	2	3	4	5	Increase work productivity	1	2	3	4	5
1	2	3	4	5	Increase local tourism revenue	1	2	3	4	5
1	2	3	4	5	Reduce health maintenance cost	1	2	3	4	5

21. For the zone that contributed most to your satisfaction, please indicate <u>your preference</u> for how each of the following <u>recreation setting conditions</u> should be managed. Please base your answer on the character of the recreation setting condition that would best enhance the experience and benefits you desire. (*please* ✓ *one answer for each of the 12 setting conditions*)

1. Remoteness:	☐ Make area more isolated	☐ Leave as is	☐ Improve ease of vehicle access to area
2. Naturalness:	☐ Make a more natural appearing area	☐ Leave as is	☐ Allow more manmade landscape alterations
3. Facilities:	☐ Remove some facilities (e.g., roads, trails, restrooms)	☐ Leave as is	☐ Develop more facilities (e.g. roads, trails, restrooms)
4. Foot Trails:	☐ Reduce/limit foot and horseback trails	☐ Leave as is	☐ Create/allow more foot and horseback trails

							100
5. Bike Trails:	☐ Reduce/lim bike trails	it mountain	☐ Leave as		ate/allov e trails	w mountain	
6. Motorized Routes:	☐ Reduce/limeroutes	it motorized	☐ Leave as	is □ Cre		w motorized	
7. Group Size:	☐ Reduce the	group size allowed	☐ Leave as	is 🗆 Enc	ourage l	larger group size	
8. Contacts:	☐ Lower inter	action with others	☐ Leave as			e use and with others	
9. Evidence of Use:	☐ Rehab and a other's use	reduce signs of	☐ Leave as		re evide	nce of other OK	
10. Visitor Services:	☐ Reduce serve and assistant	vices, staff contact,	☐ Leave as			re services, staff d assistance	
11. Visitor Information:	☐ Less maps a	and brochures	☐ Leave as		vide mo chures	re maps and	
12. Management Control:	☐ Use a more management		☐ Leave as		ercise mo	ore visitor and ntrols	
22. Are you? (✓ one) □ Male □ Female							
☐ Male ☐ Female							
23. What year were you b	orn?						
24. Please indicate the hi	ghest level of ed	lucation you have at	tained. (pleas	e circle one)	Gradua	nto.	
Junior High	High Scho	<u>ool</u>	College		Schoo		
7 8	9 10 11	12 13	14 15	16	17	18+	
25. What was your emplo	yment status du	ring the past year (v	all that appl	y)			
☐ Full-time student ☐ Part-time student ☐ Employed part time ☐ Employed full time ☐ Unemployed ☐ Homemaker or caregiv ☐ Retired ☐ Other (please specify _							
26. Do you consider your	self to be Hispan	nic, Latino, or Latin	a (✓ one)				
□ Yes □ No							

27. With which racial group(s) do you identify? (please ✓ all that apply) ☐ American Indian or Alaska Native ☐ Asian ☐ Black or African American ☐ Native Hawaiian or other Pacific Islander □ White ☐ Other 28. Which of the following broad categories best describes your total annual household income for the last calendar year (✓ one) □ \$25,000 or less \square \$25,001 - \$50,000 □ \$50,001 - \$75,000 □ \$75,001 – \$100,000 \square \$100,001 - \$125,000 \square \$125,001 - \$150,000 ☐ More than \$150,000 29. If you have any additional comments or suggestions for managers about your most satisfying zone in the ______ Resource Area, please write them below:

Thank you for your participation!

101

Illustration 3 – Recreation Management Area Comparison Table

	SRMA		ands Not Designated as n RMA
Definition	Administrative units where the existing or proposed recreation opportunities and recreation setting characteristics are recognized for their unique value, importance, and/or distinctiveness, especially compared to other areas used for recreation.	Administrative units that require specific management consideration in order to address recreation use, demand, or recreation and visitor services program investments.	All lands not established as a SRMA or ERMA.
Management Focus	SRMAs are managed to protect and enhance a targeted set of activities, experiences and benefits, and desired recreation setting characteristics. Within SRMAs, recreation and visitor services management is recognized as the predominant land use plan focus, where specific recreation opportunities and recreation setting characteristics are managed and protected on a long-term basis.		emphasized. However, recreation activities may occur. Recreation and visitor services are managed to allow recreation uses that are
Specific Requirements	SRMAs/recreation management zones must have measurable outcome-focused objectives. Supporting management actions and allowable use decisions are required to: (1) sustain or enhance recreation objectives; (2) protect the desired recreation setting characteristics; and (3) constrain uses, including noncompatible recreation activities that are detrimental to meeting recreation or other critical resource objectives.	objectives. Supporting management actions and allowable use decisions must facilitate the visitor's ability to participate in outdoor recreation activities and protect the associated qualities and conditions. Noncompatible uses, including some recreation activities, may be restricted or constrained to achieve interdisciplinary objectives.	needs.
Common Requirements		tatutory requirements to ensure resoluce conflict, as well as achieve other	

Illustration 4 – Actions to Maintain or Enhance Recreation Setting Characteristics

Physical RSCs	Possible Actions to Enhance or Maintain Physical RSCs
Remoteness	 ✓ Identify right-of-way avoidance or exclusion areas. ✓ Identify right-of-way corridors. ✓ Identify existing and potential development areas for renewable energy projects. ✓ Apply closure to wood cutting and commercial timber harvest. ✓ Revise travel designations. ✓ Close and rehabilitate roads and trails. ✓ Apply seasonal travel restrictions. ✓ Require administrative use agreements for permittees.
Naturalness	 Apply no surface occupancy/no surface-disturbing activity stipulation. Apply controlled surface use stipulation. Identify areas open and closed to oil and gas leasing. Designate visual resource management classes. Identify areas open or closed to mineral material disposal (salable minerals). Identify areas open or closed to nonenergy mineral leasing and development. Recommend areas for closure in accordance with mining laws for locatable mineral exploration or development. Propose existing withdrawals to be continued, modified, or revoked. Identify right-of-way avoidance or exclusion areas. Identify right-of-way corridors. Identify existing and potential development areas for renewable energy projects. Identify areas that are available for timber harvest or special forest product harvest. Identify lands available or not available for livestock grazing. Identify coal lands that are acceptable and not acceptable for further consideration for coal leasing and development. Identify the geographic areas that are suitable for wildland fire use. Identify restrictions on fire management practices. Identify decisions to protect or preserve wilderness characteristics.
Visitor Facilities	 ✓ Identify the construction or removal of recreation facilities and trails. ✓ Identify the use of RSCs to guide the type, nature, or form of recreation facilities. ✓ Identify decisions to protect or preserve wilderness characteristics.

Social RSCs	Possible Actions to Enhance or Maintain Social RSCs
Contacts	 ✓ Establish a permit system. ✓ Establish a lottery system for permits. ✓ Identify special area designations for the purpose of individual special recreation permits. ✓ Place limitations on commercial, competitive, or organized group special recreation permits. ✓ Revise off-highway vehicle area designations. ✓ Identify timing limitations on other resource uses.
Group Size	 ✓ Establish public group size limitations. ✓ Issue individual special recreation permits. ✓ Place group size limitations on commercial, competitive, or organized group special recreation permits.
Evidence of Use	 ✓ Establish designated camping areas. ✓ Establish closures to camping. ✓ Establish firearm use restrictions or closures to target shooting. ✓ Require the use of fire pans for campfires. ✓ Require the use of portable stoves (no open fires). ✓ Establish a human waste carry-out requirement.

Operational RSCs	Possible Actions to Enhance or Maintain Operational RSCs
Access	 ✓ Identify right-of-way avoidance or exclusion areas. ✓ Identify right-of-way corridors. ✓ Identify existing and potential development areas for renewable energy projects. ✓ Apply closure to wood cutting and commercial timber harvest. ✓ Revise off-highway vehicle area designations. ✓ Close and rehabilitate roads and trails. ✓ Apply seasonal travel restrictions.
Visitor	 ✓ Increase field staff. ✓ Start or stop the creation of brochures, maps, etc. ✓ Adjust web-based media. ✓ Install or limit directional or informational signs.

Operational RSCs

* Establish limitations on camping.

* Establish firearm use restrictions on target shooting.

* Establish or eliminate fees.

* Establish a human waste carryout requirement.

* Require special recreation permit issuance.

* Establish a recreation use permit requirement.

105

Illustration 5 – Examples of Effects Analysis

Example of the No Action Alternative

Consideration for Analysis: Describe the consequences as if there is no change in existing management (implementation actions, settings, or outcomes).

Analysis: Under the no action alternative, the Sunset Mountains will continue to be identified as part of a field office-wide extensive recreation management area (ERMA) and managed under direction set forth in the 1986 resource management plan. However, continuing to manage every BLM acre as either a special recreation management area (SRMA) or ERMA is no longer required and not in compliance with current policy established by BLM Manual 8320, "Planning for Recreation and Visitors Services," and Instruction Memorandum No. 2011-004. Recreation management will remain focused on providing visitor information, constructing sanitation facilities, and resolving management issues as they arise. Visitors will continue to participate in a variety of dispersed recreation activities, including camping, hunting, motorsports, and hula dancing. This custodial management direction has not appropriately dealt with known visitor use conflicts and has resulted in the haphazard creation of many small, isolated recreation sites with toilet facilities that are time consuming to maintain.

Examples of Considerations for SRMAs

Example 1

Consideration for Analysis: Describe impacts to the unique, important, or distinctive recreation values of the area, especially as compared to other areas used for recreation.

Analysis: Alternative B proposes to designate the Red Table Mesa SRMA in recognition of the area's distinctive recreation value as the only year-round technical, single-track motorcycle trail system in the tricounty area. The regionally popular destination is on a scenic mesa just 5 miles from the gateway community of Riderville. The proposed SRMA designation found in Alternative B will best meet the anticipated recreation demand for year-round motorcycling in the region.

Example 2

Consideration for Analysis: Describe impacts to recreation opportunities (activities, experiences, and benefits) that the area currently offers or potentially could offer. In some cases, the existing recreation opportunities may not be the same as the targeted recreation opportunities.

Analysis: Alternative D proposes to create a nonmotorized recreation setting for the target activity of mountain biking. This activity emphasis will eliminate traditional motorized recreation activities along with the experiences and benefits derived from motorized recreation activities.

Example 3

Consideration for Analysis: Describe impacts to physical, social, or operational recreation setting characteristics (RSCs).

Analysis: Respondents said that all physical, social, and operational RSCs should generally be left as is but that more information should be available for visitors. However, Alternative E places more of an emphasis on land uses, such as oil and gas production, mining, and timber harvest. The accompanying management actions and additional public land infrastructure will create physical recreation settings that: (1) are less remote from roads, (2) are less natural appearing, and (3) contain more land use facilities. For the physical RSC of remoteness, 82,000 acres currently classified as back country will be converted to the front country classification.

Example 4

Consideration for Analysis: Describe impacts of land use plan-level supporting management actions and allowable uses for recreation and visitor services (R&VS) on SRMAs.

Analysis: The proposed R&VS decisions in Alternative A will maintain the desired social RSCs, including number of contacts, group size, and evidence of use within the desired middle country RSC classification in the Lonely River SRMA. It does this by establishing a recreation permit system that addresses group size limits and requires camping in designated sites.

Example 5

Consideration for Analysis: Describe impacts related to special recreation permits, including the type(s), activities, and locations where special recreation permits will or will not be issued.

Analysis: No new special recreation permits will be authorized unless they are determined to help visitors realize the targeted activities, experiences, and benefits. The terms and conditions of existing commercial special recreation permits will be modified as necessary to comply with the revised recreation objective, desired RSCs, and recreation restrictions. No competitive events will be authorized in the SRMA during the peak visitation periods from April through October to reduce user conflicts.

Example 6

Consideration for Analysis: Describe impacts related to visitor health and safety, resource protection, and use or user conflicts.

Analysis: All alternatives include specific protective measures and management actions to protect resources and provide for visitor safety. Protective measures and management actions include firearm use restrictions, parking restrictions, and camping and overnight use restrictions.

Example 7

Consideration for Analysis: Describe the availability and ability of partners and other recreation program facility service providers to deliver services or complement management actions.

Analysis: Partnership and cooperative management opportunities exist to double the existing 50-mile trail system as well as connect to the longer distance trails that extend to the towns of Puckett and Danciger.

108

Example 8

Consideration for Analysis: Describe beneficial impact to R&VS from establishing terms, conditions, or special considerations for other resource programs necessary to achieve the SRMA/recreation management zone objective(s).

Analysis: The existing RSCs of naturalness and remoteness will be retained and protected on a long-term basis through a variety of proposed management actions and allowable use decisions (e.g., no surface occupancy stipulations; visual resource management class II designations; right-of-way avoidance area identification; travel designations; and closure to mineral materials sales, wood cutting, commercial timber management, and nonenergy solid mineral leasing).

Examples of Considerations for ERMAs

Example 1

Consideration for Analysis: Describe impacts to recreation use, demand, or R&VS program investments that require specific management consideration.

Analysis: Alternatives B and D propose designating the Dry River corridor as an ERMA in recognition of existing seasonal tourism attraction and the significant R&VS program facility investments. The small, fragmented parcels of BLM land provide valuable river access but are not unique or distinctive, especially as compared to other rivers in the region. The ERMA designation will acknowledge the R&VS program's administrative and managerial needs, sustain the principal recreation activities, and maintain the physical and operational qualities and conditions of the ERMA.

Example 2

Consideration for Analysis: Describe the ability to support and sustain the principal recreation activities and the associated qualities and conditions of the ERMA.

Analysis: Route designations will maintain the current single-track mountain bike and motorcycle trail system. However, some routes will be closed due to resource concerns and trespass on private lands. Protective measures and management actions to protect resource conditions and provide for visitor safety include firearm use restrictions, parking restrictions, and camping/overnight use restrictions.

Example 3

Consideration for Analysis: Describe the ability to maintain particular RSCs.

Analysis: The Nepal Mountain visitor study (Hindu et al. 2009) indicated that retaining the current degree of naturalness of BLM lands was an important contribution to realizing the recreation experiences and benefits afforded by the area. Application of a recreation-specific controlled surface use stipulation will help retain the current physical RSCs, such as naturalness, near existing recreation trails and facilities by requiring surface-disturbing activities that could negatively impact recreation settings to be moved more than 200 meters away from recreation trails and facilities.

109

Example 4

Consideration for Analysis: Describe the ability to manage recreation commensurate with the management of other resources and resource uses.

Analysis: Under Alternative C, the principal recreation activities of hiking and horseback riding are consistent with and will be managed commensurate with the protection of wilderness characteristics, which emphasize primitive and unconfined recreation opportunities. Management actions and allowable use decisions to protect wilderness characteristics will indirectly retain the existing physical RSCs.

Example 5

Consideration for Analysis: Describe beneficial impacts to R&VS from establishing terms, conditions, or special considerations for other resource programs necessary to achieve the SRMA/recreation management zone objective(s).

Analysis: The physical RSCs within will be mostly retained through proposed management actions and allowable use decisions. The application of a controlled surface use stipulation will be a moderate constraint on surface use, occupancy, and surface-disturbing activities. The stipulation, along with the accompanying visual resource management class II/III designations and travel designations, will retain the natural landscape character of the area and the existing level of remoteness.

Example of Land Not Designated as a Recreation Management Area

Consideration for Analysis: Describe the impacts of not designating recreation management areas and not managing to meet basic R&VS and resource stewardship needs.

Analysis: BLM lands not included in a recreation management area emphasize other nonrecreational resource uses. These lands not designated as a recreation management area will be managed to meet basic R&VS and resource stewardship needs and achieve BLM field officewide recreation objectives. The area does not have recreation opportunities or RSCs that are unique or distinctive because the recreation settings have been compromised due to intensive oil, gas, and renewable energy development. No R&VS program investments have been made that require specific management considerations. Although recreation is not emphasized, a variety of dispersed recreation activities will continue to occur, including seasonal activities such as big game hunting. The BLM and its managing partners will monitor recreation use and resources. Implementation actions will be adaptively performed, as necessary, to address (1) visitor health and safety; (2) use and user conflicts; (3) the type(s), activities, and locations where special recreation permits will or will not be issued; and (4) mitigation of recreation impacts on cultural and natural resources.

110

Illustration 6 – Examples of Monitoring Forms for Social Recreation Setting Characteristics

Patrol by:	Name:		Company:					_
	Date:/	_/	Day of W	/eek (circle):	Mon Tue	Wed Thu	Fri Sat	Sun
Route Patrolled: <u>Co</u>	lorado River from P	umphouse t	o Dotsero					
Note: Count shore of time.	r floating groups b	y segments i	dentified be	low. #4 "Evic	lence of Use"	does not nee	d to be comp	leted each
		Pumphouse - Radium	Radium - Rancho del Rio	Rancho del Rio - State Bridge	State Bridge - Catamount	Catamount - Burns	Burns - Cottonwood	Cottonwood - Dotsero
1. NUMBER of other for seen while floating	oating GROUPS							
2. NUMBER of other la encountered while CA								
3. Estimated AVERAGI SIZE								
4. EVIDENCE OF USE (appropriate description								
	served. No noise or							
S Footprints/bicycle Noise and litter int	requent. Slight ng at campsites and							
Vehicle tracks obs noise and litter. Ve becoming worn at use areas.								
 Vehicle tracks comnoise/litter. Veget commonly worn a travel routes, and 	ation and soils t campsites, along							
O and soil compaction	vegetation damage on.							
r Unfavorable noisee Widespread vegetcompaction.	, music, and litter. ation damage and soil							

	Eagle Area – Social Monitoring Patrol (Monitoring people and the signs of people)					
Pat	rol by:	Name:	Da	te://		
		Day of Week (circle): Mon Tue Wed Thu	Fri Sat Sun	a.m. or after (circle)	rnoon or p.m.	
Not Rac	te: Count gr	d: <u>Eagle Area Loops</u> oups encountered on loops identified below oop, count people on private and public lands h time.	•			
			East Eagle Loop	Hockett Loop	Race Course Loop	
1.	NUMBER (of other GROUPS seen while TRAVELING				
2.	Estimated	AVERAGE observed GROUP SIZE				
3.	EIDENCE C	OF USE (check [✓] appropriate description):				
	Only footpri	ints observed. No noise filter.				
		bicycle tracks observed. Noise and litter infrequent. ation trampling at campsites and popular areas. Fire				
		ks observed. Occasional noise and litter. Vegetation coming worn at campsites and at high-use areas.				
		ks common. Some noise/litter. Vegetation and soils worn at campsites, along travel routes, and at popular				
	•	oise and litter. Large but localized areas with vegetation d soil compaction.				
		e noise, music, and litter. Widespread vegetation d soil compaction.				
No	tes:					

Illustration 7 – Example of a Basic Monitoring Strategy for a Recreation Management Area/Recreation Management Zone

Indicator	Standard	Purpose	Protocol	Fre- quency	Documen- tation	Who	Costs
RMA/RMZ (Objective	-			<u>.</u>	-	
Activities	Conduct monitoring of all known recreation activities and their impacts on the primary activities.	Determine if other recreation activities are impacting the primary activities.	Conduct an informal discussion with the partnership group. Provide field observations and incident reports to the recreation planner.	Every	Yearend partnership summary and 5-year RMA report	BLM staff	\$100/ year
Outcomes	Participants in visitor assessments report an average 4.0 realization of the targeted experiences and benefits (4.0 on a probability scale, where 1 equals not realized and 5 equals totally realized).	Ensure visitor realization of the targeted outcomes.	Conduct small group discussions every 5 years and visitor surveys every 10 years.	Every 5 years	5-year RMA report	BLM staff	\$2,000 every 5 years and \$5,000 every 10 years
Desired Physi			I a .	_			
Remoteness	Remoteness from motorized vehicles exists throughout the RMZ.	Determine if the current remoteness is within the desired RSC standard.	Conduct a field observation and GIS analysis for project proposals.	Every year	Yearend partnership summary and 5-year RMA report	BLM staff	\$500/ year
Naturalness	The existing natural landscape is retained. Any new, nonrecreational modifications are not visually obvious or evident from trails.	Determine if projects, activities, or modifications have altered the landform, vegetation, water, color, or character of the landscape.	Conduct a field observation and GIS analysis for project proposals.	Every year	Yearend partnership summary and 5-year RMA report	BLM staff	\$500/ year
Visitor Facilities	Simple/basic recreation developments at trailheads. Maintained and marked trails in RMZ.	Determine if recreation developments are in compliance with desired RSCs.	Conduct an analysis of recreation project proposals and field observations during trail patrols.	Every year	Yearend partnership summary and 5-year RMA report	BLM staff	\$1,500/ year

113

H-8320-1 – RECREATION AND VISITOR SERVICES PLANNING DRAFT – FOR REVIEW PURPOSES ONLY

Indicator	Standard	Purpose	Protocol	Fre-	Documen-	Who	Costs
Desired Costs	I DCC-			quency	tation	_	
Desired Social Contacts with Others	Participants encounter a season average of up to 8 encounters per day.	Determine if the recreation use levels are within the desired RSC standard.	Conduct field observations and permit system analyses.	Every year	Yearend partnership summary and 5-year RMA report	BLM staff, volunteers, and outfitters	\$800/ year
Group Size	Participants encounter a season average of up to 6 people per group.	Determine if the average group size is within the desired RSC standard.	Conduct field observations and permit system analyses.	Every year	Yearend partnership summary and 5-year RMA report	BLM staff, volunteers, and outfitters	\$800/ year
Evidence of Use	A few small, localized areas of vegetation alteration and compacted/bare soils are acceptable; bare ground at designated campsites will not expand.	Determine if the condition of dispersed campsites and use areas are within the desired RSC standard.	Conduct site impact indexes using ground cover as an indication of use impacts.	Every year	Yearend partnership summary and 5-year RMA report	BLM staff, volunteers, and outfitters	\$1,500/ year
LUP-Level Actions	LUP-level management actions and allowable use decisions are executed.	Track and document the execution of LUP-level management actions and allowable use decisions.	Conduct a yearend partnership summary and annual report for the NEPA coordinator.	Every year	Yearend partnership summary and annual report prepared by NEPA coordinator	BLM staff	\$250/ year
R&VS Implemen- tation-Level Actions (i.e., access, visitor services, mgmt. controls)	Actions are designed and implemented with the intent of maintaining and/or achieving the desired RSCs or RMA/RMZ objective.	Track and document the execution of implementation decisions.	Conduct a yearend partnership summary and annual report for the NEPA coordinator.	Every year	Yearend partnership summary and annual report prepared by NEPA coordinator	BLM staff	\$1,000/ year
Visitor Health and Safety	Ensure visitors are not exposed to unhealthy or unsafe human-created conditions (defined by a repeat accident or health violation in the same year, of the same type, in the same location, due to the same cause).	Ensure public safety and security.	Conduct an annual compilation of incidences.	Every year	Yearend partnership summary and annual report	BLM staff	\$300/ year

Appendix 1 – Land Use Planning Checklist for Recreation and Visitor Services

Preparing for a Planning Effort (New Resource Management Plan (RMP), RMP Revision, or Planning Amendment) ¹

Collect planning information/data, determine issues, and identify planning considerations, participants, and data needs.

- ✓ Issues and Concerns: Identify recreation planning issues and management concerns. These may be categorized as user demand, use/user conflict, visitor health and safety, and resource protection. Identify rationale to add, drop, or change special recreation management areas (SRMAs). Also, identify the rationale to add, drop, or change extensive recreation management areas (ERMAs), and identify the need for multiple ERMAs, as applicable.
- ✓ **Preliminary Planning Criteria**: Identify recreation-related planning criteria, plan parameters, and constraints, such as areas or issues that will not be addressed by the plan. For example, "The Prineville RMP revision will not revisit decisions made in the recently completed Deschutes River plan."
- ✓ **Data Needs and Management**: Identify and gather existing recreation-related data sources, data gaps, and information to gather for plan development, such as community assessment reports; recreation setting characteristics and other inventories; visitor surveys; focus groups data; statewide comprehensive outdoor recreation plans; regional tourism plans; and other relevant recreation, resource setting, community, and economic data that can be captured and analyzed as data layers in a geographic information system (GIS). Data needs require information to determine:
 - **Recreation Demand**: Identify and describe activities, settings, and outcomes that visitors and residents prefer or demand by specific geographical areas.
 - **Recreation Supply**: Identify and describe existing and available physical, social, and operational settings (i.e., supply). Use recreation setting characteristics and map using GIS.
- ✓ **Participants in the Process**: Identify likely recreation and tourism stakeholders, individuals, and interest organizations that should be involved in the planning process and included in plan development. This will help ensure cooperation and coordination with other government agencies and potential recreation service providers.

¹ Please refer to BLM Washington Office Instruction Memorandum No. 2009-127 and BLM Handbook H-1601-1,

[&]quot;Land Use Planning," Appendix F-1, for additional general preparation plan guidance.

² For specific format and additional information, see Attachment 2 of BLM Washington Office Instruction Memorandum No. 2009-127.

- Identify agencies and tribal and local governments with recreation interests that could participate as cooperating agencies or that could have interest as potential cooperating recreation service providers.
- Identify interested and affected members of the public, including user or interest groups, outfitters and guides, and parks and recreation district staffs.
- If requested, identify potential individuals and organizations for Resource Advisory Council subgroup representatives.
- ✓ **Planning Schedule**: Identify any critical path timeframes, such as steps with required time limits (e.g., draft NEPA document comment period or the Governor's consistency review), and identify factors that influence the collection and analysis of recreation-related data and information, such as allowing focus groups and workshops time for travel management planning.
- ✓ **Budget**: Identify labor and operation support costs for filling recreation data gaps and obtaining critical inventory information. The budget information, along with scheduling details, will contribute to developing the statement of work if the project is to include third-party contractors.

Scoping³

Conduct public scoping and implement public involvement strategies.

- ✓ **Public Scoping**: Develop appropriate public involvement strategies with planning staff to identify new or affirm preliminary recreation and visitor services (R&VS)-related issues that should be addressed in the land use plan (LUP), and collect public input regarding the establishment of SRMAs and ERMAs.
- ✓ **Additional Parameters**: Identify any additional recreation-related planning criteria. In consideration of public comments, make any needed changes to the scope of the plan. For example, "Due to public comments received, the Prineville Field Office will revisit the decisions made in the Deschutes River plan."
- ✓ **Scoping Report**: Once the scoping period has closed, review the comments, and then identify and revise the priority recreation issues and concerns that will be addressed by the planning effort.

³ Public scoping and extensive public involvement is particularly important for recreation and other social, environmental, and economic issues as it helps determine public expectations, benefits, and potential cooperators for implementation of plan actions.

Analysis of the Management Situation (AMS)⁴

Prepare an area profile that describes the current level and location of recreation use (chapter 2).

✓ Special Recreation Management Areas

- Identify all existing SRMAs.
- Identify any proposed SRMAs.
- Identify rationale to add, drop, or change SRMAs.

✓ Extensive Recreation Management Areas

- Identify all existing ERMAs.
- Identify any proposed ERMAs.
- Identify the need for multiple ERMAs, as applicable, and the rationale to add, drop, or change ERMAs.
- ✓ **Recreation Settings and Opportunities:** Identify the current amount, type, and condition of natural resource recreation settings (physical, social, and operational), available recreation opportunities, and recreation infrastructure/development (onsite and, if necessary, regional).

Forecast or describe anticipated demand for recreation use (chapter 2).

- ✓ **Recreation Demand:** Identify the public land visitors, including international, national, and resident customers, as appropriate, and their preferences/demands for:
 - Physical, social, and operational natural resource recreation settings.
 - Activity opportunities.
 - Experience opportunities.
 - Outcomes (personal, community, economic, and environmental benefits).
- ✓ **Indicators:** Identify data sources and information, such as:
 - Local/regional/national data.
 - Input from agencies, governments, and the public.
 - Monitoring data (i.e., visitor use estimates and use patterns and information derived from visitor studies and focus group discussions).

⁴ See BLM Handbook H-1601-1, "Land Use Planning," Appendix F-3, for additional general AMS guidance. The intent of this step is to describe the current condition and trends of resources and resource uses within the planning area and to describe and analyze the adequacy of the current management situation. To complete the AMS, follow the guidance in BLM Handbook H-1601-1, "Land Use Planning," Appendix F, p. 12, for consistency and coordination with other plans and any specific mandates or authorities related to recreation and visitor services. Much of this information will have already been collected and analyzed as part of the earlier planning stages.

✓ Analyze the recreation demand and indicators to make statements related to trends and forecasts for R&VS. For example, "Analysis of the visitor records and monitoring data indicates that there has been a 5 percent increase annually of recreation use in the SRMA."

Describe key features and areas with high potential for use (chapter 2).

✓ Identify unique landscapes and areas, and identify types of resource features that should guide land use allocation and management decisions.

Describe current management direction from all available decision documents (chapter 3).

- ✓ Existing Plan Direction: Identify R&VS management decisions from all applicable BLM plans (RMPs, management framework plans, and plan amendments).
- ✓ Existing Operations: Identify pertinent recreation management (including permits), operational, information, and monitoring activities and direction. Include any applicable supply and demand information.

Describe potential management opportunities⁵ (chapter 4).

- ✓ **Management Capability**: Evaluate the ability of current management direction to achieve desired conditions and address resource demands. Consider:
 - The ability of current management and recreation supply to meet present and future demands based on resource and demand trends.
 - Opportunities to manage the land/people differently.
 - Field office capacity, in terms of staff, annual budget, partnerships, and workload.
 - Applicable issues and concerns identified through scoping.
- ✓ **Evaluate Benefits**: Identify areas of relative social, economic, and ecological importance to the R&VS program.
 - Offer rationale (i.e., description of important values) regarding why areas might be considered or dropped as SRMAs.

Describe consistency and coordination with other plans (chapter 5).

- ✓ Consistency with Other Entities: Discuss implications to and from other plans (county, city, state lands, tribal, and federal agency plans).
- ✓ **Opportunities for Coordination**: Identify opportunities for enhancing coordination or gaining expertise through cooperating agency relationships.

⁵ Identifying management opportunities is a process that considers how changes in management could respond to current condition and trend information and scoping issues. It serves as a starting point for alternative formulation (if applicable) by providing a list of possible management opportunities for later sorting and refining into a framework of compatible alternatives. Organize the information by following BLM Handbook H-1601-1, Appendix F, p. 11.

118

Describe specific mandates and authority—laws, regulations, and policy (chapter 6).

✓ **Other Requirements**: Describe applicable state and federal laws, regulations, and policy requirements that apply to R&VS.

LUP/Plan Amendment NEPA Documentation for Developing an Environmental Impact Statement (EIS)/Environmental Assessment (EA)⁶

Introduction (chapter 1)

✓ For the introduction, briefly explain R&VS issues that were addressed and used to develop alternatives. Also, explain alternatives that were considered but eliminated from further analysis.

Alternative Descriptions (see BLM Handbook H-1790-1, "National Environmental Policy Act," Chapter 6.6) (chapter 2)

- ✓ For the general narrative description of each alternative, highlight the R&VS characteristics that distinguish each alternative.
- ✓ For the narrative regarding the management common to all alternatives, describe the goals and management decisions for R&VS that are common to all alternatives.
- ✓ For the "no action" alternative narrative, describe the existing R&VS direction, which can be found in current management direction tables that were developed as part of the AMS.
- ✓ For narratives in the "action" alternatives, describe R&VS direction (theme) for each of the action alternatives.
- ✓ Identify alternative approaches for R&VS that were considered but eliminated from detailed analysis, and briefly explain why they were eliminated. This is especially true for R&VS scenarios proposed by the public or other agencies.

${\bf Alternatives} \ {\bf Comparison} \ {\bf Table}^{\bf 7} \ ({\bf chapter} \ 2).$

✓ Identify goals and objectives for R&VS.

⁶ General guidance for planning process and document development can be found in BLM Handbook H-1601-1, "Land Use Planning," Appendix F-4. Specific NEPA guidance related to alternative development, affected environment, and environmental impacts can be found in BLM Handbook H-1790-1, "National Environmental Policy Act," Chapters 6 and 9. These chapters apply to planning efforts that will require the analysis of alternatives through preparation of an environmental impact statement.

⁷ BLM Handbook H-1601-1, Appendix F, p. 16, requires the inclusion of tables that compare alternatives and impacts.

- ✓ Identify areas to be designated and managed as SRMAs.
- ✓ Identify areas to be managed as ERMAs.
- ✓ Describe R&VS management actions and allowable uses. These actions should be necessary to support the goals and objectives; maintain or enhance the recreation setting characteristics; and address visitor health and safety, resource protection, and use and user conflicts.
- ✓ Describe the interdisciplinary planning management actions and allowable uses for other resource programs necessary to achieve and complement the recreation management area objective.
- ✓ Describe and clearly identify all implementation-level decisions included in the LUP or amendment. Note: Implementation decisions may be included in the planning document; however, (1) they must be clearly distinguished and (2) they must be covered by appropriate site-specific analysis in the planning effort NEPA document (see BLM Handbook H-1601-1, p. 29-31; and BLM Handbook H-1790-1, Chapter 6.8).

Impacts Comparison Table (chapter 2).

✓ Provide a comparative summary of the social, economic, and environmental impacts to the R&VS associated with each alternative.

Affected Environment Description (see BLM Handbook H-1790-1, Chapter 6.7)⁸ (chapter 3).

- ✓ Describe applicable supply and demand information (e.g., user preferences and demand for particular recreation activities, recreation settings, experiences, and benefits).
- ✓ Describe the physical, social, and operational recreation setting character conditions.
- ✓ Explain pertinent recreation management, administration, information, and monitoring direction (e.g., type, volume, and location of recreation use; recreation management plans; existing closures and restrictions; existing infrastructure; types and volume of special recreation permits; fee program; tourism; and partnerships).

⁸ Discuss existing management, conditions, issues, and trends, but be concise and limit discussion to what is needed to understand issues and environmental consequences and to provide context for the goals and objectives. Most of this information will come from the AMS, such as current condition and trend information, key environmental areas, and current management direction.

Environmental Consequences and Effects (see BLM Handbook H-1790-1, "National Environmental Policy Act," Chapter 6.8)⁹ (chapter 4)

- ✓ Describe the direct, indirect, and cumulative effects and their significance.
- ✓ Describe and quantify consequences of the "no action" alternative as if there were no change in existing management.
- ✓ Describe the impacts of other resource decisions on R&VS, and provide a sufficient analysis to support all conclusions.
- ✓ Identify measures to mitigate adverse impacts to recreation opportunities and setting characteristics.
- ✓ Describe and analyze the consequences of the proposed R&VS decisions on other resource/resource use decisions, and provide a sufficient analysis to support all conclusions.
- ✓ For areas to be managed as SRMAs, when analyzing the impacts of R&VS decisions on the recreation program, be sure to analyze:
 - Consequences of emphasizing recreation by managing for specific recreation opportunities and settings on a sustained or enhanced, long-term basis.
 - Rationale for designating the SRMA.
 - Recreation activities, experiences, and benefit opportunities to be offered, including the types and numbers of special recreation permits.
 - Recreation setting characteristics to be maintained or enhanced.
 - Consequences of proposed R&VS management actions and allowable uses necessary to: support and facilitate targeted recreation activities or facilities; maintain or enhance the recreation setting characteristics; and address visitor health and safety, resource protection, and use and user conflicts.
 - Availability and ability of partners and other recreation program, facility, and service providers to deliver services and complement management actions.
 Include entities that will be involved in joint management or that will assist with implementation of plan actions or management alternatives. Management actions and allowable uses (e.g., terms, conditions, and special considerations) for other resource programs necessary to achieve the SRMA objective(s) (e.g., stipulations on mineral or other development, designations for all types and modes of travel, areas available for livestock grazing, and visual resource management classes).

⁹ The NEPA analysis must identify the known and predicted effects that are related to the issues. The effects analysis predicts the degree to which the resource would be affected upon implementation of the decisions/actions. Describe the methodology and analytical assumptions for analyzing impacts, and identify any incomplete or unavailable information that is critical to the analysis.

- ✓ For areas to be managed as ERMAs, when analyzing the impacts of R&VS decisions on the recreation program, be sure to specifically analyze:
 - Recreation opportunities that facilitate the visitors' freedom to pursue a variety of outdoor recreation activities and attain a variety of outcomes.
 - Recreation use to address resources or user conflicts, visitor health and safety, special permits for certain activities, and the mitigation of recreation impacts on cultural and natural resources.

Consultation and Coordination (chapter 5).

- ✓ Describe any actions taken to consult and coordinate with R&VS interests.
- ✓ Identify the recreation and tourism stakeholders, individuals, and interest organizations that participated in plan development or that will be collaboratively engaged in plan implementation.

Preparing the Final NEPA Document (Proposed LUP/Final EIS)¹⁰

- ✓ Evaluate public comments received on the draft LUP/EIS related to the R&VS program.
- ✓ Make changes to the draft LUP/EIS based upon public/staff comment for the proposed LUP/final EIS.
- ✓ Identify and note any changes made to the document.

The Record of Decision/Approved LUP¹¹

- ✓ Identify planning and implementation R&VS decisions in the approved LUP.
- ✓ If the LUP makes monitoring and evaluation decisions and/or adopts mitigation measures, make sure they are included in the record of decision and approved LUP.

¹⁰ The proposed LUP/final EIS builds on the draft LUP/EIS by including appropriate responses to public comments received on the draft documents. The proposed LUP/final EIS may also contain modifications to the alternatives and the accompanying impact analysis contained in the draft LUP/EIS.

¹¹ The record of decision/approved LUP is typically the proposed LUP, as modified in response to protests, the Governor's consistency review, or other considerations. It describes the goals, objectives, and management actions for fulfilling the management direction developed within the land use planning process.

Appendix 2 – Experience and Benefit Checklist

Experience and Benefit Checklist

From which to Select or Craft Items for Visitor/Resident Customer Preference Studies and for Outcomes-Focused Recreation Management Objectives

(Moore and Driver 2005; Driver et al. 1991)

I. Visitor Experiences

- A. Achievement/Stimulation
 - ✓ Developing skills and abilities
 - ✓ Gaining recognition from others for doing this
 - ✓ Testing endurance
 - ✓ Gaining a greater sense of self-confidence
 - ✓ Being able to tell others about the trip
- B. Autonomy/Leadership
 - ✓ Experiencing a greater sense of independence
 - ✓ Enjoying exploring on own
 - ✓ Being in control of things that happen
- C. Risk-Taking
 - ✓ Enjoying risk-taking adventure
- D. Equipment
 - ✓ Talking to others about equipment
- E./F./G. Family Togetherness/Similar People/New People
 - ✓ Enjoying the closeness of friends and family
 - ✓ Relishing group affiliation and togetherness
 - ✓ Enjoying meeting new people with similar interests
 - ✓ Enjoying participation in group outdoor events
- H. Learn
 - ✓ Learning more about this specific area
 - Enjoying access to hands-on environmental learning
 - ✓ Enjoying learning outdoor social skills
- Enjoy nature
 - ✓ Savoring the total sensory (sight, sound, and smell) experience of a natural landscape
 - ✓ Enjoying easy access to natural landscapes
- J. Introspection
 - ✓ Enjoying ability to be more contemplative
 - ✓ Reflecting on own character and personal values
 - ✓ Thinking about and shaping own spiritual values
 - ✓ Contemplating human's relationship with the land

K. Creativity

- ✓ Doing something creative
- ✓ Enjoying artistic expression of nature
- L. Nostalgia
 - ✓ Bringing back pleasant memories
- M. Exercise/Physical Fitness
 - Enjoying needed physical exercise
 - ✓ Enjoying strenuous physical exercise
 - Enjoying a wide variety of environments within a single park or recreation area
 - Enjoying access to close-to-home outdoor amenities
 - Enjoying ability to frequently participate in desired activities in preferred settings
- N. Physical Rest
 - ✓ Enjoying needed physical rest
- O. Escape Personal/Social Pressures
 - ✓ Releasing or reducing stress
 - ✓ Escaping everyday responsibilities
- P. Escape Physical Pressure
 - Feeling good about solitude, isolation, and independence
 - ✓ Enjoying an escape from crowds of people
- Q. Social Security
 - ✓ Being near more considerate people
- R. Escape Family
 - ✓ Getting away from family for awhile
- S. Teach/Lead Others
 - ✓ Enjoying teaching others about the outdoors
- T. Risk Reduction
 - ✓ Having others nearby who could help if needed
 - ✓ Having a greater understanding about what will happen while here

II. Community Resident Experiences

A. Lifestyle

- Enjoying the hustle and bustle of new people in town
- Enjoying the peace and quiet of this small-town community
- ✓ Enjoying maintaining out-of-town country solitude
- ✓ Living a slower pace of life
- ✓ Avoiding compromising the quality of life here

B. Sense of Place

- ✓ Feeling like I belong to this community and liking it.
- Avoiding outsiders making me feel alienated from my own community
- Observing visitors treating our community with respect
- ✓ Feeling that this community is a special place to live
- ✓ Just knowing this attraction is here, in or near my community

C. Personal/Character

- ✓ Nurturing my own spiritual values and growth
- ✓ Developing a greater understanding of outsiders

D. Interacting with People

- Appreciating personal interaction with visitors
- Enjoying telling visitors what makes this community a special place to live and work
- Encouraging visitors to help safeguard our lifestyle and quality of life
- ✓ Sharing our cultural heritage with new people
- ✓ Seeing visitors get excited about this area
- ✓ Communicating our cultural heritage with those already living here

E. Change

- ✓ Liking change and new growth here
- Knowing that things are not going to change too much

F. Stewardship and Hospitality

- ✓ Feeling good about the way our cultural heritage is being protected
- ✓ Feeling good about how visitors are being managed
- Feeling good about how natural resources and facilities are being managed
- Feeling good about how this attraction is being used and enjoyed

I. Personal Benefits

A. Psychological

- 1. Better mental health and health maintenance
 - ✓ A more holistic sense of wellness
 - ✓ Restored mind from unwanted stress
 - ✓ Diminished mental anxiety
 - ✓ Improved mental well-being

2. Personal development and growth

- ✓ Greater self-reliance
- ✓ Confirmation/development of own values
- ✓ Improved academic and cognitive performance
- ✓ Improved sense of control over one's life
- ✓ Improved skills for outdoor enjoyment
- ✓ Improved skills for enjoying the outdoors alone
- Improved skills for outdoor enjoyment with others
- ✓ Improved leadership abilities
- ✓ Improved teamwork and cooperation
- Improved outdoor knowledge and selfconfidence
- ✓ Improved outdoor recreation skills

- ✓ Deeper sense of personal humility
- ✓ More balanced competitive spirit
- Greater sensitivity to/awareness of outdoor aesthetics, nature's art, and its elegance
- ✓ Greater spiritual growth
- ✓ Increased capacity for artistic expression
- ✓ Improved ability to think things through and solve problems
- ✓ Increased adaptability
- ✓ Stronger ties with family and friends
- ✓ Greater sensitivity to/respect for other visitors
- ✓ Increased understanding and tolerance of others
- ✓ Greater respect for my cultural heritage
- ✓ Enhanced awareness and understanding of nature
- ✓ Greater environmental awareness and sensitivity
- Greater understanding of the importance of recreation and tourism in our community
- ✓ Better sense of my place within my community
- ✓ Improved ability to relate to local cultures
- ✓ More well-informed and responsible visitor
- ✓ Greater sense of responsibility for own quality of life
- Enlarged sense of personal accountability for acting responsibly on public lands

- Enlarged understanding of personal responsibility
 - to help care for community and keep it clean
- Improved sense of personal responsibility for control of domestic pets and livestock
- 3. Personal appreciation and satisfaction
 - ✓ Closer relationship with the natural world
 - ✓ A more outdoor-oriented lifestyle
 - ✓ Enhanced sense of personal freedom
 - ✓ Greater sense of personal security
 - ✓ Greater sense of adventure
 - ✓ Improved appreciation of nature's splendor
 - ✓ Improved opportunity to view wildlife closeup
 - ✓ Greater appreciation of the arts
 - Better understanding of wildlife's contribution to own quality of life
 - ✓ Greater freedom from urban living
 - Greater appreciation for my wildland and parkland heritage and how managers care for it
 - ✓ Greater personal enrichment through involvement with other people
 - ✓ Improved personal awareness, learning, and appreciation of others' cultural values
 - ✓ Increased acceptance of others who are different
 - ✓ Greater cultivation of natural resource stewardship ethic
 - ✓ Increased appreciation of area's cultural history
 - Greater awareness that this community is a special place
 - Better understanding of my community's cultural identity
 - ✓ Greater respect for private property and local lifestyles
 - An improved stewardship ethic towards adjoining/host communities
 - Improved understanding of how this community's rural-urban interface impacts its quality of life
 - ✓ Improved understanding of this/our community's dependence and impact on public lands

B. Psychophysiological

- Improved physical fitness and health maintenance
- ✓ Restored body from fatigue
- ✓ Improved cardiovascular health
- ✓ Reduced hypertension
- ✓ Improved capacity for outdoor physical activity
- Improved physical capacity to do my favorite recreation activities

- ✓ Greater opportunity for people with different skills to exercise in the same place
- ✓ Decreased body fat and obesity
- ✓ Improved muscle strength and connective tissue
- ✓ Increased lung capacity
- ✓ Reduced incidence of disease

II. Household and Community Benefits

- Heightened sense of satisfaction with our community
- Greater household awareness of and appreciation for our cultural heritage
- More informed citizenry about where to go for different kinds of recreation experiences and benefits
- ✓ Reduced social isolation
- √ Improved community integration
- Improved functioning of individuals in family and community
- ✓ Greater family bonding
- ✓ Improved parenting skills
- ✓ More well-rounded childhood development
- ✓ Improved group cooperation
- Greater community involvement in recreation and other land use decisions
- Increased community involvement reducing erosion of our community's small-town, rural character
- ✓ Reduced numbers of at-risk youth
- ✓ Less juvenile delinquency
- √ Higher school/class attendance
- ✓ Lower school dropout rates
- More highly motivated students/improved scholarship
- ✓ Reduced social alienation
- ✓ Increased compassion for others
- ✓ Lifestyle improvement or maintenance
- ✓ Enhanced lifestyle
- Enlarged sense of community dependency on public lands
- ✓ Increased nurturance of others
- ✓ Increased independence/autonomy
- ✓ Greater interaction with visitors from different cultures
- Greater community valuation of its ethnic diversity

III. Economic Benefits

- ✓ Reduced health maintenance costs
- ✓ Increased work productivity
- ✓ Reduced absenteeism from work

125

- ✓ Decreased job turnover
- √ Improved local economic stability
- More positive contributions to local-regional economy
- ✓ Increased local tax revenue
- ✓ Increased local job opportunities
- ✓ Greater value-added local services/industry
- ✓ Increased desirability as a place to live or retire
- Enhanced ability for visitors to find areas providing wanted recreation experiences and benefits
- Maintenance of community's distinctive recreation/tourism market niche or character
- ✓ Increased local tourism revenue
- ✓ Greater diversification of local job offerings
- ✓ Increased property values
- Greater fiscal capacity to maintain essential infrastructure and services

IV. Environmental Benefits

- ✓ Greater retention of community's distinctive architecture and structures
- Maintenance of distinctive small-town atmosphere
- Maintenance of distinctive recreation setting character
- √ Improved maintenance of physical facilities
- Reduced looting and vandalism of historic/ prehistoric sites
- ✓ Greater community ownership and stewardship
 of park, recreation, and natural resources
- ✓ Greater retention of distinctive natural landscape features
- Reduced wildlife harassment by recreation users
- Reduced wildlife disturbance from recreation facility development
- ✓ Reduced wildlife predation of domestic pets

- Greater protection of area historic structures and archaeological sites
- ✓ Sustainability of community's cultural heritage
- Improved respect for privately owned lands
- ✓ Improved care for community aesthetics
- ✓ Improved soil, water, and air quality
- ✓ Greater protection of fish, wildlife, and plant habitat from growth, development, and public use impacts
- ✓ Increased awareness and protection of natural landscapes
- ✓ Reduced negative human impacts such as litter, vegetative trampling, and unplanned trails
- ✓ Increased ecologically friendly tourism operations
- ✓ Reduced spread of invasive species such as plants, insects, and aquatic organisms
- ✓ Greater recycling
- ✓ Conservation of entire sustainable ecosystems

Appendix 3 – Recreation Setting Characteristics Matrix

PHYSICAL COMPONENT - Qualities of the Landscape

	Primitive Classification	Back Country Classification	Middle Country Classification	Front Country Classification	Rural Classification	Urban Classification
Remoteness (approx. distance from routes)	More than ½ mile from either mechanized or motorized trails/routes.	Within ½ mile of mechanized trails/routes.	Within ½ mile of four-wheel drive vehicle, ATV, and motorcycles routes. (BLM-identified "Primitive Roads" and "Motorized Trails").	Within 15 mile of low-clearance or passenger vehicle routes (BLM- identified "Roads", includes unpaved county roads and private land routes).	Within ½ mile of paved/primary roads and highways.	Within ½ mile of streets and roads within municipalities and along highways.
Naturalness (landscape texture, form, line, color)	Undisturbed natural landscape.	Natural landscape with modifications in harmony with surroundings and not visually obvious (e.g., stock ponds, habitat treatments, historic structures).	Character of the natural landscape retained. A few modifications contest with character of the landscape (e.g., fences, dilches).	Character of the natural landscape partially modified but none overpower natural landscape (e.g., structures, utilities).	Character of the natural landscape considerably modified (e.g., agriculture, residential, airstaps, or industrial alterations).	Urbanized developments dominate landscape.
Visitor Facilities	No structures. Foothorse and water trails only.	Developed trails made mostly of native materials such as log bridges. Structures are rare and isolated.	Maintained and marked trails, simple trailhead developments, and basic toilets.	Rustic facilities such as campailes, restrooms, trailheads, and interpretive displays.	Modem facilities such as campgrounds, group shelters, boot launches, and occasional exhibits.	Elaborate full-service facilities such as laundry, restaurants, and groceries.

SOCIAL COMPONENT - Qualities Associated with Use

	Primitive Classification	Back Country Classification	Middle Country Classification	Front Country Classification	Rural Classification	Urban Classification
Contacts (avg. # of other groups)	Fewer than 3 encountersiday at camp sites and fewer than 6 encountersiday on travel routes.	3-6 encounters/day off travel routes (e.g., campsites) and 7-15 encounters/day on travel routes.	7-14 encountersiday off travel routes (e.g., staging areas) and 15-29 encountersiday on travel routes.	15-29 encountersiday off travel routes (e.g., campgrounds) and 30 or more encountersiday on travel routes.	People seem to be generally everywhere.	Busy place with other people constantly in view.
Group Size (average)	Fewer than or equal to 3 people per group.	4-6 people per group.	7-12 people per group.	13-25 people per group.	26-50 people per group.	Greater than 50 people per group.
Evidence of Use	No alteration of the natural terrain. Footprints only observed. Sounds of people rare.	Areas of alteration uncommon. Little surface vegetation wear observed. Sounds of people infrequent.	Small areas of alteration. Surface vegetation showing wear with some bare soils. Sounds of people occasionally heard.	Small areas of alteration prevalent. Surface vegetation gone with compacted soils observed. Sounds of people regularly heard.	A few large areas of alteration. Surface vegetation absent with hardened soils. Sounds of people frequently heard.	Large areas of alteration prevalent. Some erosion. Constantly hear people.

OPERATIONAL COMPONENT - Conditions Created by Management and Controls over Recreation Use

	Primitive Classification	Back Country Classification	Middle Country Classification	Front Country Classification	Rural Classification	Urban Classification
Public Access (types of public travel allowed)	Foot, horse, and nonmotorized float boat travel.	Mountain bikes and perhaps other mechanized use, but all is nonmotorized.	Four-wheel drive vehicles, ATVs, dist bikes, or snowmobiles, in addition to normatorized, mechanized use.	Two-wheel drive vehicles predominant, but also four-wheel drives and nonmotorized, mechanized use.	Ordinary highway auto and truck traffic is characteristic.	Wide variety of street vehicles and highway traffic is ever present.
Visitor Services (and information)	No maps or brochures available onsite. Staff rarely present to provide onsite assistance.	Basic maps, staff infrequently present (e.g., seasonally, high- use periods) to provide onsite assistance.	Area brochures and maps, staff occasionally (e.g., most weekends) present to provide onsite assistance.	Information materials describe recreation areas and activities, staff periodically present (e.g., weekdays and weekends).	Information materials, plus experience and benefit descriptions. Staff regularly present (e.g., almost daily).	Information materials, plus regularly scheduled onsite outdoor demonstrations and dinics.
Management Controls (regulations)	No onsite posting/signing of visitor regulations, interpretive information, or ethics. Few use restrictions.	Basic user regulations at key access points. Minimum use restrictions.	Some regulatory and ethics signing. Moderate use restrictions (e.g., camping, human waste).	Rules, regulations, and ethics clearly posted. Use restrictions, limitations, and/or closures.	Regulations strict and ethics prominent. Use may be limited by permit, reservation, etc.	Enforcement in addition to rules to reduce conflicts, hazards, and resource damage.

NOTE: This matrix can be customized to meet particular planning needs: 1) classes can be added, split, or merged; 2) characteristics can be added or deleted; 3) class names can be changed; and 4) the text can be modified. However, the concept of the spectrum must remain intact.

Appendix 4 – Special Recreation Management Area Template

______ Special Recreation Management Area (SRMA)

(Name)

SRMAs are administrative units where the existing or proposed recreation opportunities and recreation setting characteristics are recognized for their unique value, importance, and/or distinctiveness, especially compared to other areas used for recreation. For each SRMA, establish objective decisions, describe recreation setting characteristics, identify management actions and allowable use decisions, and, if necessary, identify implementation decisions.

SUPPORTING INFORMATION

Briefly describe the rationale for designating the SRMA, including the unique value, importance, and/or distinctiveness of the area. This documents the rationale for consideration of the SRMA in the planning process and, if selected, designation of the SRMA in the record of decision.

SRMA/RECREATION MANAGEMENT ZONE (RMZ) OBJECTIVE(S) DECISIONS

SRMAs may be subdivided into RMZs with discrete objectives. SRMA/RMZ objectives must define the specific recreation opportunities (i.e., activities, experiences, and benefits derived from those experiences) that become the focus of recreation and visitor services management.

Objective Statement (e.g., In visitor assessments, ____% of respondents who participated in targeted activities (listed below) report the ability to realize the targeted experiences and benefits (listed below)):

Activities (e.g., camping, rafting):

Experiences (e.g., enjoying frequent exercise, enjoying the closeness of family and friends):

Benefits (e.g., personal/individual, community/social, economic, and/or environmental):

RECREATION SETTING CHARACTERISTIC DESCRIPTIONS

Describe the physical, social, and operational recreation setting qualities to be maintained or enhanced.

Physical Components (e.g., remoteness, naturalness, visitor facilities):

Social Components (e.g., contacts, group size, evidence of use):

Operational Components (e.g., access (types of travel), visitor services/information, management controls):

MANAGEMENT ACTIONS AND ALLOWABLE USE DECISIONS

Identify necessary management actions and allowable use decisions for recreation and visitor services and other programs to achieve SRMA/RMZ objectives and maintain or enhance the desired recreation setting characteristics.

Recreation and Visitor Services Program (e.g., camping limits, recreation permit/fees, conditions of use):

Other Programs (e.g., stipulations on mineral or other development, types and modes of travel designations, or visual resource management classes):

IMPLEMENTATION DECISIONS

Implementation decisions are actions to achieve or implement land use plan decisions. Implementation decisions include management, administration, information, and education and monitoring.

Implementation Decisions (e.g., The land use plan decision may be to designate overnight camping areas, while the supporting implementation decision may be to address specific site locations, size, and amenities to be provided.):

Appendix 5 – Extensive Recreation Management Area Template

	_ Extensive Recreation Management Area (ERMA)
(Name)	·

ERMAs are administrative units that require specific management consideration in order to address recreation use, demand, and/or recreation and visitor services program investments. ERMAs are managed to support and sustain the principal recreation activities and the associated qualities and conditions. ERMA management is commensurate with and considered in context with the management of other resources and resource uses.

ERMA OBJECTIVE(S) DECISION

ERMA objectives must define the recreation activities and the associated qualities and conditions that become the focus for recreation and visitor services management.

Objective Statement (e.g., By 2015, the Bailey Lake ERMA will offer recreation opportunities, in a relatively unchanged physical recreation setting, that facilitate the visitor's freedom to participate in a variety of dispersed, nonmotorized/nonmechanized recreation activities.):

MANAGEMENT ACTIONS AND ALLOWABLE USE DECISIONS

Identify management actions and allowable use decisions for the recreation and visitor services and other programs necessary to: facilitate visitor participation in the identified outdoor recreation activities; maintain particular recreation setting characteristics; address visitor health and safety, resource protection, and use and user conflicts; and address the type(s), activities, and locations where special recreation permits will or will not be issued.

Recreation and Visitor Services Program (e.g., camping limits, recreation permit/fees, conditions of use):

Other Programs (e.g., stipulations on mineral or other development, types and modes of travel designations, or visual resource management classes):

IMPLEMENTATION DECISIONS

Implementation decisions are actions to achieve or implement land use plan decisions. Implementation decisions include management, administration, information and education, and monitoring.

Implementation Decisions (e.g., The land use plan decision may be to designate overnight camping areas, while the supporting implementation decision may be to address specific site locations, size, and amenities to be provided.):

Bibliography

- Manning, R.E. 2010. Studies in Outdoor Recreation: Search and Research for Satisfaction, 3rd edition. Oregon State University Press: Corvallis, OR.
- Moore, R.L., and B.L. Driver. 2005. "Benefits of Leisure and Its Roles in Society." p. 29. In: Introduction to Outdoor Recreation. State College, PA: Venture Publishing, Inc.
- Driver, B.L., H.E. Tinsley, and M.J. Manfredo. 1991. "The paragraphs about leisure and recreation experience preference scales: Two inventories designed to assess the breadth of the perceived psychological benefits of leisure." p. 263-286. In: Driver, B.L., P.J. Brown, and G.L. Peterson. Benefits of Leisure. State College, PA: Venture Publishing, Inc.
- Virden, R. Script designed for recreation-tourism visitor preference studies. Arizona State University, Department of Recreation Management and Tourism.