Tread Lightly

ravel and recreate with minimum impact.

espect the environment and the rights of others.

ducate yourself, plan and prepare before you go.

A llow for future use of the outdoors by leaving it better than you found it.

D iscover the rewards of responsible recreation.

tread lightly! https://treadlightly.org/

Leave No Trace

We encourage visitors to adhere to the seven Leave No Trace principles on all BLM-managed public lands.

- Plan Ahead and Prepare
- Travel and Camp on Durable Surfaces
- Dispose of Waste Properly
- Leave What You Find
- Minimize Campfire Impacts
- Respect Wildlife

• Be Considerate of Other Visitors

Each year millions of people visit America's wild lands. Skilled users help maintain the primitive backcountry experience for all. Remember, Leave No Trace depends more on attitude than it does on



Trail Etiquette



Trail Etiquette


- Respect all trail designations and travel restrictions.
- Ensure clothing, equipment and fodder is free of invasive species.
- Slow down for curves and hills, when visibility is limited and when other users are present.
- Keep noise and dust down.
- Keep pets under control. Some trails require dogs to be leashed.
- Be familiar with local rules.
- Leave gates in the condition you found them.

Rights of Way

- Yield the right of way to those passing you from behind or traveling uphill.
- Motorized vehicles yield to mountain bikes, runners, hikers and horses.
- Mountain bikes yield to runners, hikers and
- Runners and hikers yield to horses.

Welcome

Welcome to the public lands managed by the Bureau of Land Management (BLM) in Alaska. The BLM manages more than 70 million acres of public land in Alaska. These lands are yours to enjoy and use for a variety of recreational opportunities. Your visit to BLM-managed public lands in Alaska will offer you a once in a lifetime experience. Whether you're hiking in the mountains, exploring the treeless tundra, or fishing in a freshwater stream, you'll experience the open landscapes of BLM-managed public lands. Unless otherwise posted, all public lands are available for recreation use. However, please remember that BLM manages public lands for other uses, such as energy and mineral development, wildlife habitat, and conserving natural, cultural, and historic resources. This publication will give you a general idea of where recreation opportunities exist on public lands in Alaska. Please note the location of the BLM offices throughout the state. BLM staff are happy to assist you while you are enjoying Alaska's public lands.



Developed Campgrounds

Map #	Campground Name	# of Sites	Season of Use	Vault Toilet	Water	Fee
13	Arctic Circle	22	June - Sept.	Υ	N	Υ
32	Brushkana Creek	21	June - Sept.	Υ	Υ	Υ
25	Cripple Creek	21	June - Sept.	Υ	Υ	Υ
47	Eagle	16	June - Sept.	Υ	N	Υ
16	Five Mile	8	June - Sept.	Υ	Υ	Υ
4	Galbraith Lake	18	June - Sept.	Υ	N	Υ
8	Marion Creek	27	June - Sept.	Υ	Υ	Υ
24	Mount Prindle	13	June - Sept.	Υ	Υ	Υ
22	Ophir Creek	19	June - Sept.	Υ	Υ	Υ
38	Paxson	50	June - Sept.	Υ	Υ	Υ
52	Salmon Lake	6	June - Sept.	Υ	N	N
39	Sourdough Creek	42	June - Sept.	Υ	Υ	Υ
36	Tangle Lakes	27	June - Sept.	Υ	Υ	Υ
45	Walker Fork	20	June - Sept.	Υ	Υ	Υ
42	West Fork	25	June - Sept.	Υ	N	Υ

Y = service available N = service not available

Dispersed Camping

Unless otherwise posted, most BLM Alaska managed public lands provide excellent opportunities for dispersed camping. However, make sure to follow these guidelines. In general, a 14-day occupancy limit within a 28-day period applies across the state for any eligible camping location on BLM-managed public lands.




The 14-day limit may be reached either through several separate visits or through 14 days of continuous occupation during the 28-day period. After 14 days of occupation, campers must move outside of a 2-mile or greater radius of the previous location. In addition, no person shall leave personal property unattended on public lands for a period of more than 72 hours. Unattended personal property will be counted toward the 14-day camp limit. Check with your local BLM office for special guidelines in your area and learn more at www.blm.gov/programs/recreation/camping

White Mountains National Recreation Area

Located just an hour's drive from Fairbanks, the one-million-acre White Mountains National Recreation Area offers stunning scenery, peaceful solitude, and outstanding opportunities for yearround recreation.

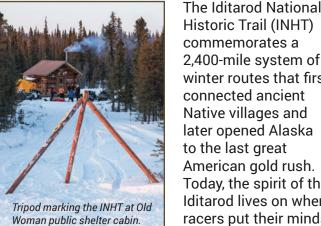
Summer visitors to the White Mountains fish, hike, ride, and camp under Alaska's midnight sun. Nome Creek Road provides access to two campgrounds, non-motorized and motorized trails, a gold-panning area, and a departure point for float trips on Beaver Creek Wild and Scenic River. In winter, visitors travel by ski, fat bike, snowshoe, dog team and snowmobile to enjoy the 12 public-use cabins available for reservation on *Recreation.gov*, and 250 miles of groomed trails that make the White Mountains one of Interior Alaska's premier winter destinations.



National Conservation Lands

The BLM's National Conservation Lands encompass some of the nation's most spectacular historic and wild landscapes. Nationwide, National Conservation Lands units include National Monuments, National Conservation Areas, Wild & Scenic Rivers, Wilderness Areas, Wilderness Study Areas, and National Scenic and Historic Trails. In Alaska, the BLM manages more than two million acres of National Conservation Lands, including the Iditarod National Historic Trail, six Wild and Scenic Rivers, one Wilderness Study Area, and the Steese National Conservation Area. These resources offer exceptional opportunities for solitude, exploration, research, recreation, and education.

Iditarod National Historic Trail



Historic Trail (INHT) commemorates a 2,400-mile system of winter routes that first connected ancient Native villages and later opened Alaska to the last great American gold rush. Today, the spirit of the Iditarod lives on when racers put their minds muscles, machines,

or animals to work in epic long-distance winter racing linking Alaska communities large and small, including the 1,000-mile Iditarod Sled Dog Race from Anchorage to Nome. BLM manages about 150 miles of trail and four public shelter cabins. Find out more at www.blm.gov/alaska/iditarod

Wild and Scenic Rivers

Wild and Scenic Rivers (WSR) are designated into the National Wild and Scenic Rivers System to preserve their free-flowing condition and to protect and enhance their "outstandingly remarkable values" including scenic, recreational, cultural, geologic, historic, fish and wildlife.

BLM Alaska manages six WSRs, including Beaver Creek, Birch Creek, Delta, Fortymile, Gulkana, and Unalakleet, totaling 952 miles. Wild and Scenic Rivers offer visitors outstanding opportunities for adventure and scenery.



Steese National Conservation Area

The Steese National Conservation Area-located 60 miles northeast of Fairbanks, is divided into northern and southern units by the Steese Highway. This 1.2-million-acre area is home to caribou, Dall sheep, bears, wolves, wolverine, other furbearers, and raptors. The 27-mile Pinnell Mountain National Recreation Trail provides excellent vistas of the alpine tundra and ridge-tops. In summer, the Birch Creek Wild and Scenic River is a primary recreational attraction winding through the vast expanse of the Yukon Flats in Central Alaska.

Caribou in the Steese National Conservation Area

Learn More

BLM's mission is to sustain the health, diversity, and

productivity of America's public lands for the use

and enjoyment of present and future generations.

people of all ages to engage in learning about the

BLM-managed public lands are resources for

Glennallen Field Office

Glennallen, AK 99588 907-822-3217

Fairbanks District Office

222 University Avenue Fairbanks, Alaska 99709 907-474-2200 www.blm.gov/office/fairbanks-district-office

Barrow Field Station P.O. Box 250 Barrow, AK 99723

Visit us on Facebook at: www.facebook.com/BLMAlaska Follow us on Twitter at:

Explore all of our FREE georeferenced maps at: www.blm.gov/maps/georeferenced-PDFs

U.S. Department of the Interior

Bureau of Land Management



your journey, and learn about Alaska's diverse habitats and wildlife. Grab a copy of the *BLM Alaska Watchable* Wildlife Guide at one our offices or download it



Science Center (CCSC) supports statewide outreach for environmental education, interpretation,

Campbell Creek

Cover photo: Delta Range Special Recreation Management Area.

Safety

BLM Alaska's lands are vast and rugged. Remember to plan your trip accordingly by ensuring you have first aid supplies, emergency vehicle supplies, and adequate provisions before heading out. When planning a backcountry trip, always file a trip plan with a friend or family member and let them know when you plan to return.



Alaska is bear country. Store your food and other scent attractants in an enclosed vehicle or bearproof food storage container, and never store your food in an occupied tent. When travelling in bear country, remember to make noise, travel in groups, carry bear spray, and keep your dog on a leash.



Public Access

BLM Alaska managed public lands are intermingled with private, state, Tribal and a variety of other jurisdictions. A visitor may legally access public

- A public trail, road or highway;
- A navigable water;
- From adjacent public or state lands that are legally accessible;
- Across adjacent private land with permission from landowner; or via a valid 17b public easement. Information on 17b easements and maps can be found at https://www.blm.gov/ alaska/17b-easements;
- In an aircraft.

BLM visitors are responsible for knowing their location and applicable regulations. Appropriate public land users remain on legal routes, obey all signs, respect private property, and avoid resource damage. The best way to ensure a successful outing is to check with the nearest BLM office for up-to-date access information in your area. Your local BLM office can also supply you with recreation permits and information on specific recreation opportunities, such as camping, fishing, wildlife watching, hiking, off-highway vehicle travel and snowmobiling. For more information, go to www.blm.gov/media/public-room/alaska. Also, be sure to check the State Department of Transportation (DOT) Highway Safety page https://dot.alaska.gov/highwaysafety before



▶ OHV

Numerous opportunities for off-highway vehicle (OHV) recreation exist on BLM-managed public lands. Miles of routes await OHV enthusiasts for both summer and winter seasons. Please obey all signs regarding the management of public lands and routes. All OHVs and snowmobiles must comply with State of Alaska Department of Motor Vehicle (DMV) regulations, permitting and restrictions. Learn more at DMV's Snowmobiles and All Terrain Vehicles registration page (https://doa.alaska.gov/dmv/reg/snow.htm). For detailed OHV trails information and recreational opportunities, visit the BLM's *Top Motorized* Opportunity StoryMap.



Electric Bicycles (E-bikes)

An e-bike is a bicycle with a small electric motor of not more than 750 watts (one horsepower) which assists in the operation of the bicycle and reduces the physical exertion demands on the rider. E-bikes may have two or three wheels and must have fully operable pedals. BLM-managed public lands offer many opportunities for riding e-bikes, including any area or trail where OHVs are currently allowed. E-bikes are not allowed on nonmotorized trails, unless expressly authorized for use by the local office. To stay up-to-date with the latest e-bike information as it becomes available on BLM-managed public lands, contact your local BLM office, or search www.blm.gov/programs/ recreation/e-bikes.

▶ Boating and Fishing



BLM-managed public lands provide access to boating and fishing on a variety of lakes, streams and rivers. Do your part to prevent the spread of invasive species. Remove all visible mud, plants, fish and other organisms from your equipment. Eliminate all water from equipment before you depart an area and avoid transferring wet equipment from stream to stream. Remember that Alaska's waters can be remote and frigid. File a trip plan with friends or family prior to beginning a float trip and ensure personal flotation devices and emergency supplies are available at all times. The Alaska Department of Fish and Game (https://www.adfg.alaska.gov) regulates fishing licenses, boating permits and registration. You can find information on these topics, as well as places to fish and boat, fish stocking reports, and additional maps on their Sports Fishing page.



► Hunting

The Alaska Department of Fish and Game administers hunting permits, licenses, and game management areas in the State of Alaska. The BLM, in partnership with the State of Alaska, is committed to facilitating access to public lands for hunting, fishing and other forms of recreation Please make sure to check the land status prior to your hunt and take necessary maps or mobile device mapping apps on any trip off the beaten track. You can find maps which cover game management areas and land status at www.adfg. alaska.gov/index.cfm?adfg=huntingmaps.byspecies



When you're planning your hunting excursion, remember that it's not always possible to retrieve downed game with a vehicle. Come prepared by bringing a nonmotorized game cart, pack frame, capable friend or pack animal to help. Avoid hunting close to private property lines, as animals may cross onto them before they can be recovered. More important than taking home a game animal is making sure you and your companions get home safely at the end of the day. Make sure to:

- Tell a friend or family member where you are going and when you expect to be back.
- Be prepared for Alaska's changing weather while out in the field.
- Exercise the utmost caution with knives while processing your animals and supervise young hunters while they are processing their animals. • Treat every firearm as if it's loaded.









from our website.

and youth engagement for BLM Alaska. CCSC provides environmental education programs and resources for children and adults, including distance learning, field trips and on-location events, and professional development training in interpretation, engagement, place-based service learning, and natural resources guiding skills. For more information, go to www.blm.gov/ccsc.

Alaska State Office 222 W. 7th Ave., #13 Anchorage, AK 99513 907-271-5960

www.blm.gov/alaska **Anchorage Field Office** 4700 BLM Road Anchorage, AK 99507

Contact Us

907-267-1246 www.blm.gov/office/anchorage-field-office **Nome Field Station** P.O. Box 952

Nome, AK 99762

907-443-2177 www.blm.gov/office/nome-field-station

P.O. Box 147 Mile Post 186.5 Glenn Highway www.blm.gov/office/glennallen-field-office

907-852-2757 www.blm.gov/office/barrow-field-station

www.twitter.com/BLMAlaska

All photos courtesy of BLM Alaska

BLM/AK/GI-90/028+8300+930 Rev 2023

Recreation in Alaska



Map & Guide

