GLO Records Web site

Patent and Control Document Index (CDI) Document Search Instructions

http://www.glorecords.blm.gov/default.aspx


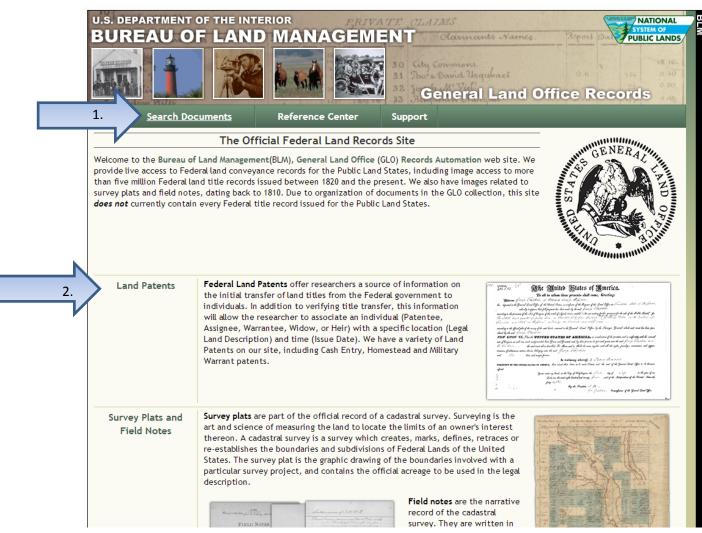


Table of Contents

Site Orientation	Page 3
Patent Search	Page 5
Control Document Index (CDI) Search	<u>Page 13</u>
Image Viewing Problems	<u>Page 18</u>
Downloading/saving multi-page images in a combined PDF format	<u>Page 19</u>
Frequently Asked Questions (FAQs)	<u>Page 21</u>

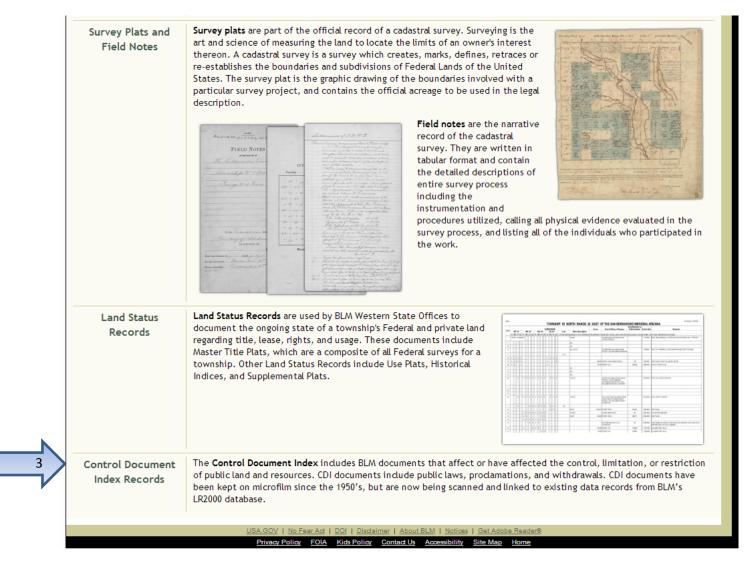
Site Orientation

The main area of interest on this page is the Search Documents link in the top green bar (arrow 1). The Land Patents (arrow 2) and Control Document Index Records (arrow 3) links on the left side go to the same page as the Search Documents link; however they highlight the specific document type selected. (See document types listed in the left hand column in figure on page 5.)



Screen shot continues on next page

Site Orientation Continuation of screen shot



Patent Search (arrow 1):

Enter the search criteria in the available fields. Then hit Search Patents. (arrow 2)

Â	Search Documents	Reference Center	Support	Shoppi
Search Do	cuments			
Search D	ocuments By Type Search	Documents By Location	Search Documents By	Identifier
Patents	Search			Clea
Surveys	Location			
LSR	State: WASHINGTO	N T	rch for land patents:	
CDI	County: Any Cou	1. S	tart by selecting the State.	ields, but provide <i>at least</i> one additional fi
	Namas		lick the Search Patents butto	•
	Names	Search	Tins:	
	Last Name:		lover your mouse over a field t	to get a brief description.
	First Name:			cking the <u>Glossary</u> in the Reference Center. out our Patent Search Overview.
	Middle Name:		or more ups and help, check of	fut our <u>Patent Search Overview</u> .
	search patentees Search			
	Land Description	Miscell	aneous	
	Township: 15	/ North Land Of	fice: Any Land Office 🔻	Issue Date: V to V
	Range: 23	V / East V Docume	nt #:	Militia:
	Meridian: Any Merid	dian 🔻 Indian All	ot. #:	Tribe: Any Tribe 🔻
	Section #:	Surv	ey #:	Geo. Name/ Mining Claim:
		Auth	ority: Any Authority -	
2.	Search Pate	nts Note: This states.	s site does not cover every st	ate, but we do have <u>resource links</u> for m
		576765.		

Here is a sample results page of patents.

The results immediately display sorted in alphabetic order by Name. (Once a sort preference is selected, it will remain in effect for the user session or until a different sort preference is selected.) Most likely, the date format will be more helpful so click on the Date heading (arrow 1) to sort the results by date.

Also, notice in the upper left corner where it is showing 1 2 3 (arrow 2). This means there are a total of three pages of results. Click on these numbers to view the rest of the records.

uments ►	Results List			ort						Shopping C
• 123			1							
• 123			1.							Printer Friend
	<u> </u>			7						
Not	e: An In c entry	denotes data that has not been i	indexe _e a	inst the la	und pa	tent docur	nent, and ha	s no image.		
Imag	e <u>Accession</u>	Names	Date	Doc #	State	Meridian	<u>Twp</u> - <u>Rng</u>	Aliquots	Sec. #	County
	WAORAA 043226	P ANGLE, GABIE V,	11/30/1960		WA	Willamette	015N - 023E	W32NW34	26	Grant
		E BR, E MORRISON, JACK R, MORRISON, ORVA BELLE								
	WAOR 046398FD	E BR, MAUGHAN, CAROL,	7/30/1990	7301990	WA .	Willamette	015N - 023E	E1/2SW14	22	Grant
		MAUGHAN, GARY					015N - 023E	N1/2SE1/4	22	Grant
							015N - 023E	SE 1/4SE 1/4	22	Grant
							014V - 023E		34	Grant
							015N - 023E		34	Grant
							015N - 024E		25	Grant
							015N - 024E		26	Grant
							015N - 024E		34	Grant
	WAOR 046398PT	P BR, P MAUGHAN, CAROL,	4/13/1990	4131990	WA	Willamette	015N - 023E	SE 14	24	Grant
		MAUGHAN, CAROL, MAUGHAN, GARY					015N - 024E	NW 1/4	26	Grant
							015N - 025E	SW 14	20	Grant
	432845	COOK, LEWIS WALLBRIDGE	9/23/1914	05015	WA	Willamette	015N - 023E	S 1/2NW 1/4	2	Grant
							015N - 023E	Lot/Trct 3	2	Grant
							015N - 023E	Lot/Trct 4	2	Grant
	<u>WAYAA 043224</u>	CRAIG, SAMUEL E	5/11/1900	152	WA	Willamette	015N - 023E	NE 14 SE 14	20	Kittitas
							015N - 023E	SE 14SE 14	20	Kittitas
	<u>WAYAA 043223</u>	CURRY, JOHN M,	4/14/1894	513	WA	Willamette	015N - 023E	W155W14	10	Kittitas
		CURRY, RICHARD J, CURRY, THOMAS,					015N - 023E	Lot/Trct 3	10	Kittitas
		E CURRY, THOMAS L					015N - 023E	Lot/Trct 6	10	Kittitas
	<u>504417</u>	DAVIDSON, JULIA C	12/22/1915	0363	WA	Willamette	015N - 023E	NE 1/4NW 1/4	22	Grant, Kittiti
							015N - 023E	W 1/2NE 1/4	22	Grant, Kittit
	<u>578058</u>	FRANKLIN, ELNORA J	4/14/1917	05223	WA	Willamette	015N - 023E	NE 1/4 SW 1/4	22	Grant, Kittit
							015N - 023E	NW %4SE %4	22	Grant, Kittit
	<u>381442</u>	I GIBBONS, FREDERICK O	1/30/1914	03799	WA		015N - 023E	NE 1/4	26	Grant
	<u>WAOR</u> 039718PT01	E GLACIER PARK CO, E USA	3/7/1990	3071990	WA	Willamette	015N - 023E		11	Grant
	000710-101						015N - 023E		13	Grant
							015N - 024E	E1/2	7	Grant
							015N - 024E	E1/2W1/2	7	Grant
							015N - 024E		13	Grant
							015N - 024E		21	Grant
							015N - 025E		11	Grant
							015N - 025E		17	Grant
							015N - 026E	F1/9	7	Grant

Notice many entries show dashes in the image column (arrow 1). These documents are not available here – but may be available via the CDI search. (The two collections may eventually be merged.)

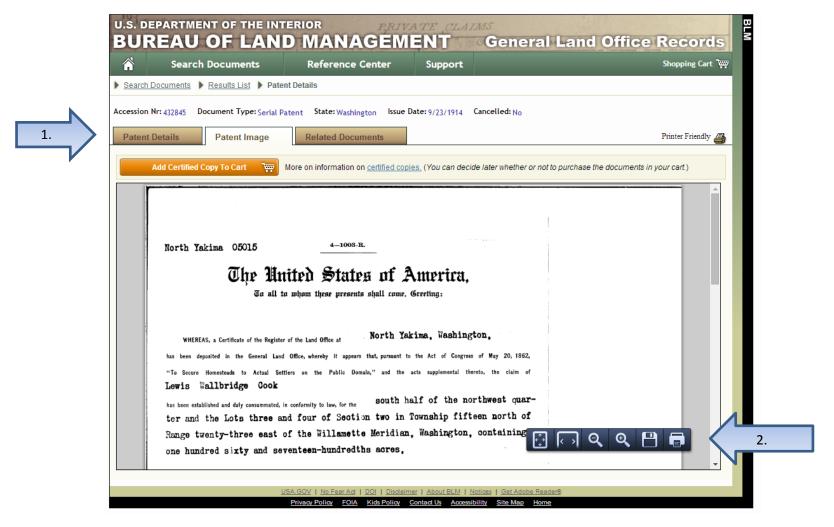
Those with an icon showing in the image area (arrow 2) may be clicked on to view the document. Clicking on the link in the Accession column will take you to the Patent Details.

	Search De	ocuments	Reference Center	Supp	ort						Shopping
Search Do	cuments 🕨 Re	esults List									
											Printer Frier
											rinter riter
Patents	• 123										
	Note	: An Italic entry	denotes data that has not been	indexed aga	nst the la	and pa	tent docur	nent, and ha	is no image.		
		,				1				-	
	Image	Accession	<u>Names</u>	Date	Doc #	<u>State</u>	<u>Meridian</u>	<u>Twp</u> - <u>Rnq</u>	Aliquots	Sec. #	County
		WAORAA 043226	P ANGLE, GABIE V, P BR,	11/30/1960		WA	Willamette	015N - 023E	W1/2NW1/4	26	Grant
			MORRISON, JACK R, MORRISON, ORVA BELLE								
1.		WAOR 046398FD	BR,	7/30/1990	7301990	M/A	W/llamette	015N - 023E	E1/2SW1/4	22	Grant
1.		MACK C 1000010	I MAUGHAN, CAROL,	775071550	7501550		TYMOTIC CCC	015N - 023E	N1/25E1/4	22	Grant
			🖻 MAUGHAN, GARY					015N - 023E	SE14SE14	22	Grant
								014V - 023E		34	Grant
								015N - 023E		34	Grant
								015N - 024E		25	Grant
								015N - 024E		26	Grant
								015N - 024E		34	Grant
		WAOR 046398PT	E BR, MAUGHAN, CAROL,	4/13/1990	4131990	WA	Willamette	015N - 023E	SE 14	24	Grant
			P MAUGHAN, CAROL, P MAUGHAN, GARY					015N - 024E	NW 1/4	26	Grant
								015N - 025E	SW 1/4	20	Grant
		432845	COOK, LEWIS WALLBRIDGE	9/23/1914	05015	WA	Willamette	015N - 023E	S1/2NW1/4	2	Grant
2.								015N - 023E	Lot/Trct 3	2	Grant
								015N - 023E	Lot/Trct 4	2	Grant
		<u>WAYAA 043224</u>	CRAIG, SAMUEL E	5/11/1900	152	W/A	Willamette	015N - 023E	NE 14 SE 14	20	Kittitas
								015N - 023E	SE 1/4 SE 1/4	20	Kittitas
		<u>WAYAA 043223</u>	CURRY, JOHN M, CURRY, RICHARD J,	4/14/1894	513	WA	Willamette	015N - 023E	W1/2SW1/4	10	Kittitas
			CURRY, THOMAS,					015N - 023E	Lot/Trct 3	10	Kittitas
			CURRY, THOMAS L					015N - 023E	Lot/Trct 6	10	Kittitas
		504417	DAVIDSON, JULIA C	12/22/1915	0363	WA	Willamette	015N - 023E	NE 1/4NW 1/4	22	Grant, Kittit
		578058	P FRANKLIN, ELNORA J	4/14/1917	05223	WA		015N - 023E 015N - 023E	W 1/2NE 1/4 NE 1/4 SW 1/4	22	Grant, Kittit Grant, Kittit
		576036	UM PRANKLIN, ELNORA J	4/14/191/	05225	WA	willamette		NW 1/4SE 1/4	22	Grant, Kittit
		381442	I GIBBONS, FREDERICK O	1/30/1914	03799	WA	Willamette	015N - 023E 015N - 023E	NW 945E 94	22	Grant, Kittit
	_										
		<u>WAOR</u> 039718PT01	E GLACIER PARK CO, E USA	3/7/1990	3071990	WA	Willamette	015N - 023E		11	Grant
								015N - 023E		13	Grant
								015N - 024E	E1/2 E1/2W1/2	7 7	Grant
								015N - 024E 015N - 024E	E 92WV 92	13	Grant Grant
								015N - 024E 015N - 024E		21	Grant
								015N - 024E		11	Grant
								0.77LA - 0.52DE		44	urain
								015N - 025E		17	Grant

The appearance will vary whether using Google Chrome or Internet Explorer. The following is a sample Patent viewed in Chrome.

Clicking on the image links will display this:

Notice the three tabs across the top (arrow 1) – Patent Details, Patent Image and Related Documents. Also, notice the tool bar (arrow 2) displayed on the lower right – to *zoom, save* or *print*. (This screen shot is from Chrome. See the next example for Internet Explorer.)



Here's an example of the patent view from within Internet Explorer – notice the zoom and save/print options (arrow 1) are located above the image. The Bookmarks pane can be closed by clicking the small triangle (arrow 2).

	Search Documents	Reference Center	Support		Shopping C
Search	Documents Results List Pater	nt Details			
Accession	Nr: 437845 Document Type: Serial	Patent State: Washington Issue	Date: 9/23/1914 Ca	ancelled: No	
		-			D D .
Patent	Details Patent Image	Related Documents			Printer Frien
	Add Certified Copy To Cart 🏾 🏹	More on information on certified cop	ies. (You can decide la	ater whether or not to purchase the documents	in your cart.)
	→ 🖂 📄 💿 🕞 Page1 (1	of 1) 💽 🖑 😑 🛨 [60.6% 💌 📘		Comme
	Bookmarks	2.			
	≡ -		4-1003-	B	
	🖃 🖫 Serial Patent 432845	North Yakima 050			
9	Page 1	Ot Ot	e United Stati a all to whom these presen	es of America, 10 shall course. Genetium:	
甬					
8-8		WHEREAS, a Certificate	of the Register of the Land Office at	North Yakima, Washington,	
				es that, pursuant to the Act of Congress of May 20, 1862,	
		Lowis Wallbridge		omain," and the acts supplemental therete, the claim of	
		has been established and duly o	ensummated, is conformity to law, for the	south half of the northwest quar- ion two in Township fifteen morth of	
		Range twenty-three	e east of the Willamet	te Meridian, Washington, containing	
		one hundred sixty	and seventeen-hundred	ths acres,	

Click on the Patent Details tab (arrow 1) to see more information about the Patent.

Click the Printer Friendly link (arrow 2) to print this tabs summary information.

Â		ch Documents	Reference Ce	anter	Support			Shopping Cart 🖤	
Search	Documents	Results List Pa	tent Details						
Accession	Nr: 432845	Document Type: Serial	Patent State: Washingto	an Issue D	Date: 9/23/1914 Cance	elled: No			
	432043			511 15500 5					
Patent	Details	Patent Image	Related Docume	ents				Printer Friendly 🗿	2
Name	s On Docu	ıment	Miscellaneous Inf	formatior	1				
P COO	K, LEWIS WAL	LBRIDGE	Land Office:	Yakima/No	orth Yakima				
			US Reservations:	Yes					
			Mineral Reservations:	No					
			Tribe:						
			Militia:						
			State In Favor Of:						
			Authority:	May 20, 18	862: Homestead EntryOr	riginal (12 Stat. 392)			
Military	Rank:		General Remarks:						
D	nent Num	-h	C						
Docume		10ers 5015	Survey Informati Total Acres:	on 160.17					
Misc. D			Survey Date:	160.17					
BLM Ser		VAY 0005015	Geographic Name:						
			Metes/Bounds:	No					
Coal En			incles/bounds.	110					
Land	Descriptio	ons							
Мар	State	Meridian	Twp - Rng	l.	Aliquots	Section	Survey #	County	
	WA	Willamette	015N - 023E	E	S1/2NW1/4	2		Grant	
	WA	Willamette	015N - 023E	E	Lot/Trct 3	2		Grant	
	REMARKS: LOT 3	OR NENW QUARTER							
	WA	Willamette	015N - 0238	E	Lot/Trct 4	2		Grant	
	REMARKS: LOT 4	4 or nwnw quarter							

			Land Patent Details			
Accession Nr: 43	2845 Document Type: Se	erial Patent State: Washingto	Issue Date: 9/23/1914	Cancelled: No		
Nam	es On Document		Miscell	aneous Informatio	on	
🖻 COOK, LEWI	S WALLBRIDGE	Land Office:	Yakima/North Yakima			
		US Reservations:	Yes			
		Mineral Reservations:	No			
		Tribe:				
		Militia:				
		State In Favor Of:				
Military Rank:		Authority:	May 20, 1862: Homestead E	ntryOriginal (12 Stat. 39)	2)	
	ument Numbers			vey Information		
Document Nr:	05015	Total Acres:	160.17			
Misc. Doc. Nr:	0	Survey Date:				
BLM Serial Nr:	WAY 0005015	Geographic Name:				
Indian Allot. N	r:	Metes/Bounds:	No			
			Land Descriptions			
State	Meridian	Twp - Rng	Aliquots	Section	Survey #	County
WA	Willamette	015N - 023E	S1/2NW1/4	2		Grant
WA	Willamette	015N - 023E	Lot/Trct 3	2		Grant
REMARKS: LOT 3 OR	NENW QUARTER					
WA	Willamette	015N - 023E	Lot/Trct 4	2		Grant
REMARKS: LOT 4 OR	NWNW QUARTER					

Click on the Related Documents tab (arrow) to see other documents that are related to the patent in this search.

S	earch Doci	uments	Reference	Center	Sup	port					Shopping Cart 🍹
earch Docum	ents 🕨 <u>Resu</u>	Its List 🕨 Pa	atent Details								
ssion Nr: 110	5688 Docum	ent Type: _{Sei}	rial Patent State: Orego	on Issue Dat	:e: 10/18/1	939 C	ancelled: _{No}				
atent Details	Det		Related Docum							1	Printer Friendly 🔎
atent Details		tent Image	Related Docum	nents							
elow are doci	iments matchi	ng the follow	ing <i>land description</i> fro	m the current	document	OR WIL	amette Town	ship 15.05 Range	a 15 OF Section	18	
	uments matchin	ng the follow	ing <i>land description</i> no	m the current	uocument	; OK WILL	amette Town	ISHIP 15.05 Kange	F 15.0E Section	10	
Patents	Image	Accession	<u>Names</u> ↑	Date	Doc #	<u>State</u>	<u>Meridian</u>	<u>Twp</u> - <u>Rnq</u>	Aliquots	Sec. #	<u>County</u>
Surveys		1105688	FREUND, HAROLD E	10/18/1939	028385	OR	Willamette	0155 - 015E	S1/2NE1/4	18	Crook
LSR		1100874	STARR, EMORY V	1/13/1939	028188	OR	Willamette	0155 - 015E	Lot/Trct 1	18	Crook
CDI								0155 - 015E	Lot/Trct 2	18	Crook
								0155 - 015E	E1/2NW1/4	18	Crook
		771708	STATE OF OREGON	9/8/1920	7	OR	Willamette	0135 - 013E	SW1/4	33	Jefferson
								0145 - 013E	51/2NE1/4	4	Deschutes
								0145 - 013E	W1/25W1/4	4	Deschutes
								0145 - 013E	SE¼SW¼	4	Deschutes
								0145 - 013E	SW1/4	5	Deschutes
								0145 - 013E	51/2NE1/4	5	Deschutes
								0145 - 013E	N1/2SE1/4	5	Deschutes
								0145 - 013E	SW1/4SE1/4	5	Deschutes
								0145 - 013E	SE1/4	6	Deschutes
								0145 - 013E	SE1/4NW1/4	6	Deschutes
								docun	nent contains 19	8 additional	land descriptions.


Control Document Index (CDI) (arrow 1):

Enter the search criteria in the available fields. Then hit Search CDI (arrow 2).

Â	Search Documents	Reference Center	Support	Shoppir
Search Do	ocuments			
Search D	ocuments By Type Sea	arch Documents By Location	Search Doc	uments By Identifier
Detente				-
Patents	Search			<u>Clear</u>
Surveys	Location	Τ	h for CDI docume	
LSR	State: OREGON	T	rt by selecting the S	
CDI	County: Any Cou			ill in all fields, but provide at least one additional field.
	Name	3. Cli	ck the Search CDI	I button.
	Name:	You can	get a brief descriptio	on of what each field means by hovering your mouse ove
				information by checking the <u>Glossary</u> in the Reference
	Land Description	Center. F	or more tips and he	lp, check out our <u>CDI Search Overview</u> .
	Township: 15	▼ / South ▼ Using the	Name field: The	name represents a person, group, or entity associated w
	Range: 15			n out into first, middle and last name parts. Enter any par
	Meridian: Any Meri	dian T -	ith John" or "John S	rder. For example, to search for John Smith, you could mith".
	Section #:			
	Miscellaneous			
		Any Doc. Type 🔻	Document #:	Date: • to •
	Geo. Name:		Survey #:	
	Authority: Ar	ny Authority		T
		Notes This		every state, but we do have <u>resource links</u> for most
2.	Search	states.	nie ades not cover	every state, but we do nave <u>resource tinks</u> for most

The results immediately display sorted in alphabetic order by Name. (Once a sort preference is selected, it will remain in effect for the user session or until a different sort preference is selected.) Most likely, the date format will be more helpful so click on the Date heading (arrow 1) to sort the results by date.

Also, notice in the upper left corner where it is showing 1 2 3 4 (arrow 2). This means there are a total of four pages of results. Click on these numbers to view the rest of the records.



Note: The CDI search tool will display many patents – but many are stored in a separate database (hence the Patent Search option). The systems may ultimately be merged, but until then... if a patent doesn't show up under the CDI search, switch to the Patent search. The search criteria (state, meridian, township, range) – will have to be reentered as they don't carry forward to the other search options.

The example below shows the CDI search results, sorted by date.

While there are 4 pages of results, clicking on the printer friendly link (arrow) will provide a complete summary – although without document links.

Searc	ch Doo	cuments	Reference Cer	iter	Suppo	rt				Shopping Cart 💘
nents	Res	ults List								
									:	Printer Friendly 🗿 🗸
	234									
	Image	CDI Type	Names	<u>Date</u> ↑	<u>State</u>	<u>Meridian</u>	<u>Twp</u> - <u>Rnq</u>	Sec. #	Aliquots	County
		Patent	Willamette Vly Cascade Mtn Wr	4/24/1872	OR	Willamette Mer	015.0S - 015.0E	001		Crook
•							015.0S - 015.0E	003		Crook
							015.0S - 015.0E	005		Crook
							015.0S - 015.0E	007		Crook
							015.0S - 015.0E	009		Crook
							015.0S - 015.0E	011		Crook
							015.0S - 015.0E	013		Crook
							015.0S - 015.0E	015		Crook
							015.0S - 015.0E	017		Crook
							015.0S - 015.0E	019	NE E½NW	Crook
							docum	ent contains	18 additional la	and descriptions.
		<u>Patent</u>	Willamette Vly Cascade Mtn Wr	10/30/1882	OR	Willamette Mer	013.0S - 015.0E	027	SWNE S1/2NW SW	Crook
							013.0S - 015.0E	029	S1/2 S1/2N1/2	Crook
							013.0S - 015.0E	031		Crook
							013.0S - 015.0E	033		Crook
							013.0S - 015.0E	035		Crook
							014.0S - 015.0E	027	S1/2	Crook
							014.0S - 018.0E	003	S1/2SW SWSE	Crook
							014.0S - 018.0E	005	S1/2 S1/2N1/2	Crook
							014.0S - 018.0E	007		Crook
							014.0S - 018.0E	009		Crook
										and descriptions.
		Patent	Starr Samuel E	11/25/1885	OR	Willamette Mer	015.0S - 015.0E	032	N1/2NE	Crook
	_								SWNE	
									NENW	
		Patent	Aldridge Alvin	5/4/1888	OR	Willamette Mer	015.0S - 015.0E	033	E1/2SE	Crook
							015.0S - 015.0E	034	SWNW NWSW	Crook
		Patent	Taylor Edward E	10/21/1891	OR	Willamette Mer	015.0S - 015.0E	033	S1/2SW W1/2SE	Crook
		Patent	Martin Laura	11/9/1891	OR	Willamette Mer	015.0S - 015.0E	034	NWNE	Crook
		ratent	mar un LdUrd	11/3/1031	UK	winamette Mer	013.05 - 015.0E	0.54	N1/2NW SENW	CIUUK

Here's a sample of the Printer Friendly View – it scrolls on for several pages:

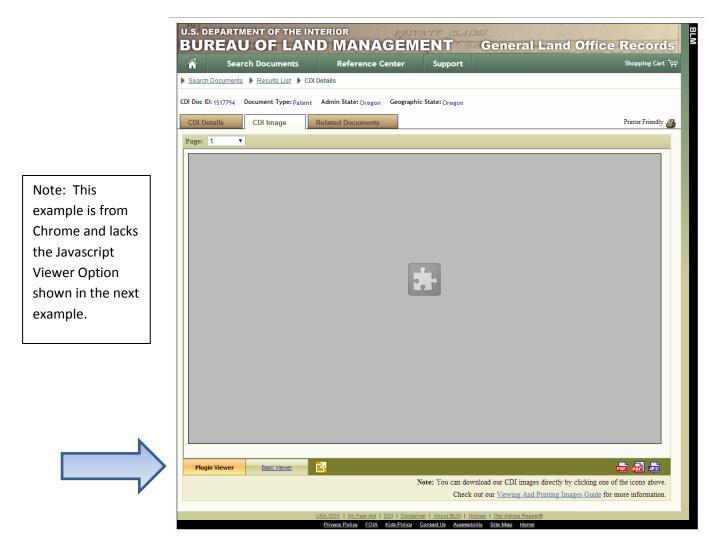
CDI Type	Names	Date	State	Meridian	Twp - Rng	Sec. #	Aliquots	County
Patent	Willamette Vly Cascade Mtn Wr	4/24/1872	OR	Willamette Mer	015.0S - 015.0E	001		Crook
					015.0S - 015.0E	003		Crook
					015.0S - 015.0E	005		Crook
					015.0S - 015.0E	007		Crook
					015.0S - 015.0E	009		Crook
					015.0S - 015.0E	011		Crook
					015.0S - 015.0E	013		Crook
					015.0S - 015.0E	015		Crook
					015.0S - 015.0E	017		Crook
					015.0S - 015.0E	019	NE E½NW	Crook
					015.0S - 015.0E	019	NWNW	Crook
					015.0S - 015.0E	019	SWNW	Crook
					015.0S - 015.0E	021	N 1/2	Crook
					015.0S - 015.0E	023		Crook
					015.0S - 015.0E	025		Crook
					013.0S - 001.0E	007	E½SW SE	Linn
					013.0S - 001.0E	007		Linn
					013.0S - 001.0E	013		Linn
					013.0S - 001.0E	015		Linn
					013.0S - 001.0E	027	N 1/2NE	Linn
					013.0S - 001.0E	029	NWNE N ½NW SWNW NWSW	Linn
					013.0S - 001.0E	031	NWNW	Linn
					013.0S - 001.0E	031	NENW	Linn
					013.0S - 001.0W	011	SENE SESE	Linn
					013.0S - 001.0W	013		Linn
					013.0S - 001.0W	031	E1/2NW	Linn
					013.0S - 001.0W	033	N1/2NE	Linn
					013.0S - 002.0W	023	SW E1/2E1/2	Linn
Patent	Willamette Vly Cascade Mtn Wr	10/30/1882	OR	Willamette Mer	013.0S - 015.0E	027	SWNE S1/2NW SW	Crook
					013.0S - 015.0E	029	S1/2 S1/2N1/2	Crook
					013.0S - 015.0E	031		Crook
					013.0S - 015.0E	033		Crook
		1			013.0S - 015.0E	035	Γ	Crook
					014.0S - 015.0E	027	S1/2	Crook
					014.0S - 018.0E	003	S1/2SW SWSE	Crook
							SWSE S1/5	

While the list appears to all be patents, other documents (arrow) are included as is shown below:

						documen	t contains	2 additional la	nd descriptions
	Patent	Oregon State	9/1/1921	OR	Willamette Mer	015.0S - 014.0E	023	SENW	Crook
						015.0S - 015.0E	006	SENW NESW	Crook
						016.0S - 012.0E	027	NESW	Deschutes
						017.0S - 013.0E	018	SENW	Deschutes
	Patent	Thomas Elmer W	11/10/1921	OR	Willamette Mer	015.0S - 015.0E	002	SWNE	Crook
						015.0S - 015.0E	002	NWNE	Crook
						015.0S - 015.0E	002	NENW	Crook
	Patent	Myers John E	6/11/1923	OR	Willamette Mer	015.0S - 015.0E	004	NENW	Crook
	Patent	Spear Leland	11/7/1923	OR	Willamette Mer	015.0S - 015.0E	004	S1/2SW NESW	Crook
	Patent	Pollard Charles O	1/29/1925	OR	Willamette Mer	015.0S - 015.0E	024	W 1/2W 1/2	Crook
						015.0S - 016.0E	018	NENW	Crook
						015.0S - 016.0E	018	NWNW	Crook
	Unspecified deed	United States Of America,	6/30/1937	OR	Willamette Mer	015.0S - 014.0E	001	NESE	Crook
		Oregon State				015.0S - 015.0E	006	NWNE	Crook
						016.0S - 014.0E	028	SWNW	Crook
						016.0S - 014.0E	034	SWNE N1/2SE SESE	Crook
						014.0S - 013.0E	017	SWSW	Deschutes
						014.0S - 013.0E	019	E1/2SW SWSE	Deschutes
						014.0S - 013.0E	019	SWNW	Deschutes
						014.0S - 013.0E	019	NWSW	Deschutes
						014.0S - 013.0E	019	SWSW	Deschutes
						014.0S - 013.0E	023	NENE	Deschutes
						document	contains 9	4 additional la	nd descriptions
	Patent	Starr Emory V	1/13/1939	OR	Willamette Mer	015.0S - 015.0E	018	E1/2NW	Crook
						015.0S - 015.0E	018	NWNW	Crook
						015.0S - 015.0E	018	SWNW	Crook
	Patent	Moliman Edward J	4/25/1939	OR	Willamette Mer	015.0S - 015.0E	006	SWSE	Crook
	Patent	Freund Harold E	10/18/1939	OR	Willamette Mer	015.0S - 015.0E	018	S1/2NE	Crook
	Patent	Mcdaniel William H	1/9/1948	OR	Willamette Mer	015.0S - 015.0E	006	NWNE	Crook
	Patent	Brooks Resourses Investment CO	9/8/1987	OR	Willamette Mer	015.0S - 015.0E	008	E1/2	Crook
						023.0S - 009.0E	002	SENW SWSW	Klamath
						023.0S - 009.0E	011	N1/2NW	Klamath
						023.0S - 009.0E	020	N1/2SW SESW	Klamath
								W 1/2SE	-
								SE	

If a CDI (or patent) image will not display, click on one of the different viewer (arrow) options on the lower left. Try switching to the Basic Viewer. To install the plug-in viewer for use in Internet Explorer or Firefox – go to: http://www.lizardtech.com/downloads/category/

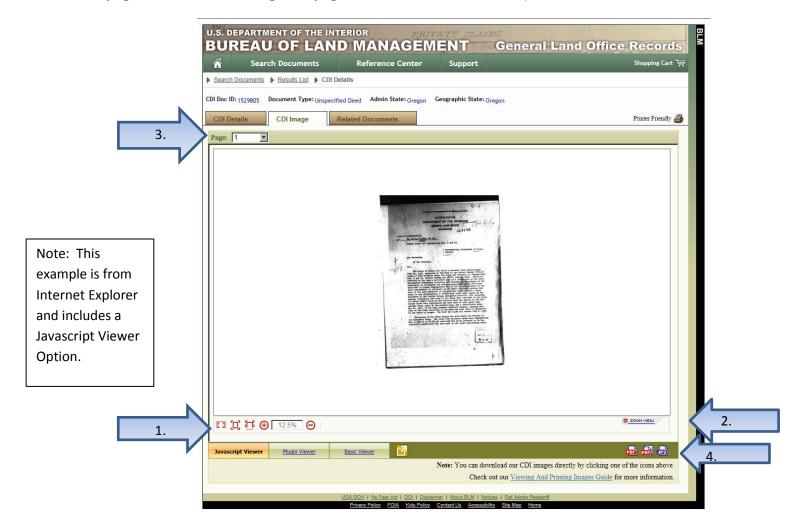
This example is from Chrome – see the next page for an Internet Explorer version which includes a Javascript Viewer option.



If the image is too small or too large, click the + or - (arrow 1) or the zoom view (arrow 2) will make it larger or smaller.

Also, notice the Page drop down box (arrow 3) near the top. Clicking on this will give you an option to select which ever page of the document is desired.

To save a PDF version of the image, click on one of the PDF icons in the lower right corner (arrow 4). The PDF icon to the right will take a multi-page document and merge the pages into one PDF document.)



After clicking on the PDF option (on the previous page), notice the icon changes to this:

Now click the Download link (arrow) to save the file.

Javascript Viewer Plugin Viewer Basic Viewer	1 1		
PDF generate	ed: DOWNLOAD		
Note: You can download our CDI images directly by clicking one of t	the icons above.	N	
Check out our Viewing And Printing Images Guide for mo	ore information.		
USA.GOV No Fear Act DOI Disclaimer About BLM Notices Get Adobe Reader®			
Privacy Policy FOIA Kids Policy Contact Us Accessibility Site Map Home			

FAQs Frequently Asked Questions

• What is the CDI?

 The Control Document Index (CDI) consists of documents that affect or have affected the status of public lands, including those documents that control, limit, or restrict the availability of right or title to, or use of public lands (e.g. patents, deeds, Executive Orders, Acts of Congress, Public Land Orders, etc.)

• Where should I start my patent search?

- Generally speaking, the CDI collection is the most comprehensive document set and contains many patents.. That said, if a patent is <u>not</u> found in the CDI search, repeat the search using the Land Patent search. So start with the <u>CDI first</u>!
- How can I easily find my desired document that was issued in a specific year?
 - If the desired document's date and legal description are known as well as an approximate or specific date, consider sorting the results on the date column. <u>See page 6</u> for assistance.
- I put in the state, township, range, section, name and date into the search options and nothing turned up? Or at least not the necessary document? What happened?
 - If a document isn't showing up despite a full legal description being input, try removing some of the search parameters. For example just search by state, township and range and omit the section number. Sometimes the entry is incorrect or incomplete and narrowing the focus too tightly may omit the desired document. Perhaps the name was input with a different spelling. If a name was input when searching a patent, try removing part or all of the name and adding a wildcard symbol (e.g. Ron% will find Ron, Ronnie or Ronald.)

- How can I save/print all 10 pages of the deed at once?
 - To download/save/print a multi-page image as a PDF all at once, see instructions on page 19-20.
- How can I print the entire list of township results in a legible format?
 - To print the complete search results, see pages 15 and 16.
- The image isn't showing up just an icon? What happened?
 - If the image isn't showing up, switch to the basic viewer. See instructions on page 18.

Questions/Comments can be directed to

glotechnicalsupport@blm.gov

or

Pat Tyler - <u>ptyler@blm.gov</u> Branch Chief, GLO Records Automation Division of Business Resources Bureau of Land Management, Eastern States 202-912-7755 FAQs

BLM Oregon/Washington Contact:

Heather Gisch – <u>hgisch@blm.gov</u> Data Management Specialist Land Records Team Branch of Geographic Sciences BLM Oregon State Office 503-808-6214